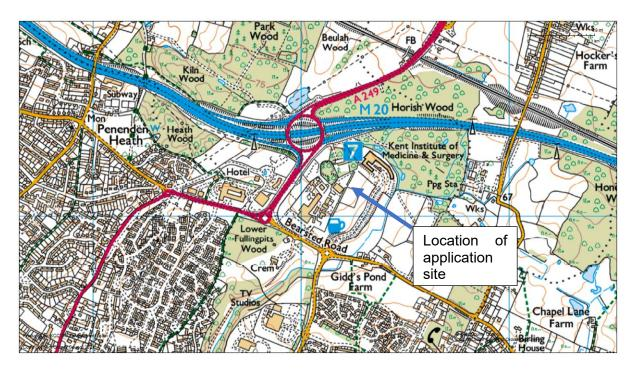
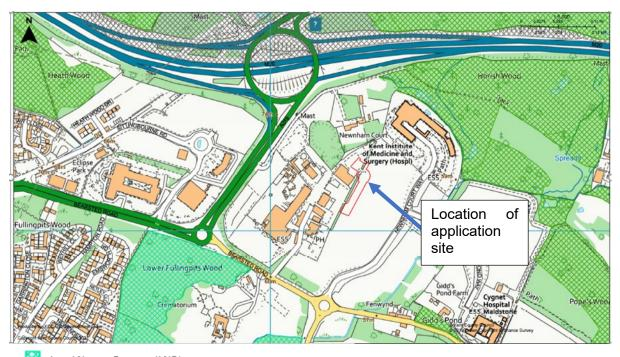
#### **Site Location Plan**

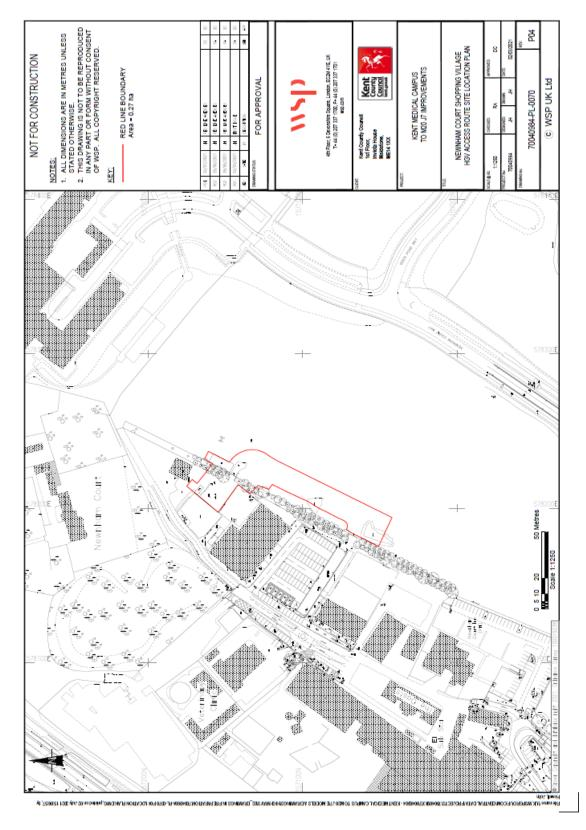


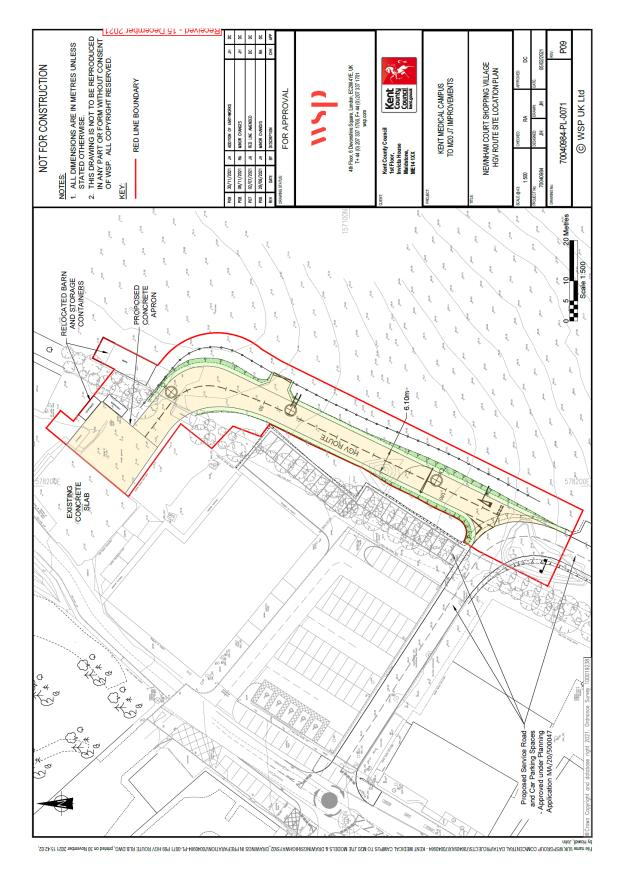
#### **Detailed Site Location Plan**



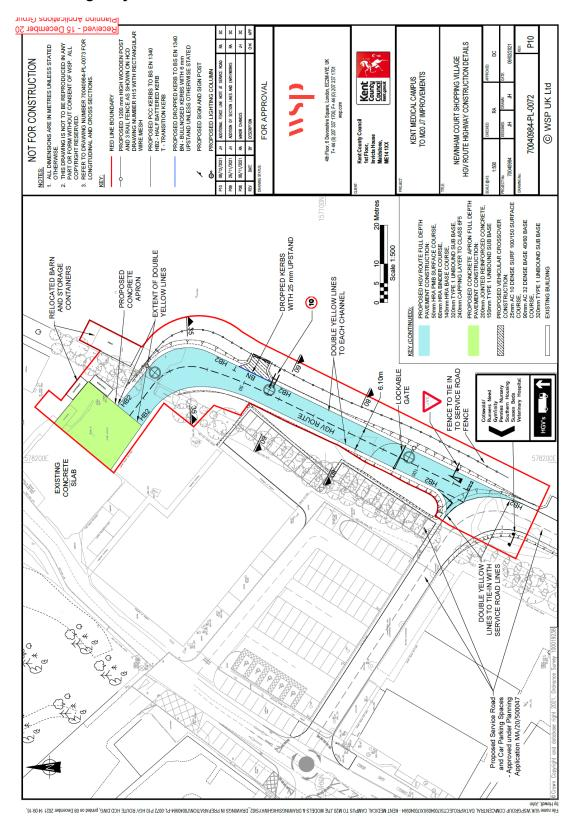
- Local Nature Reserve (LNR)
- Ancient Woodland
- Kent Downs Area of Outstanding Natural Beauty (AONB)

#### **HGV Route Site Location Plans**

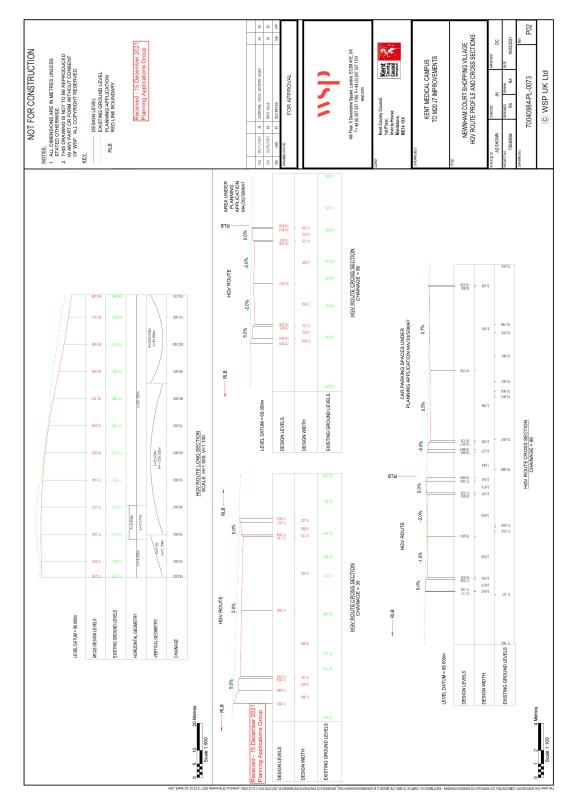




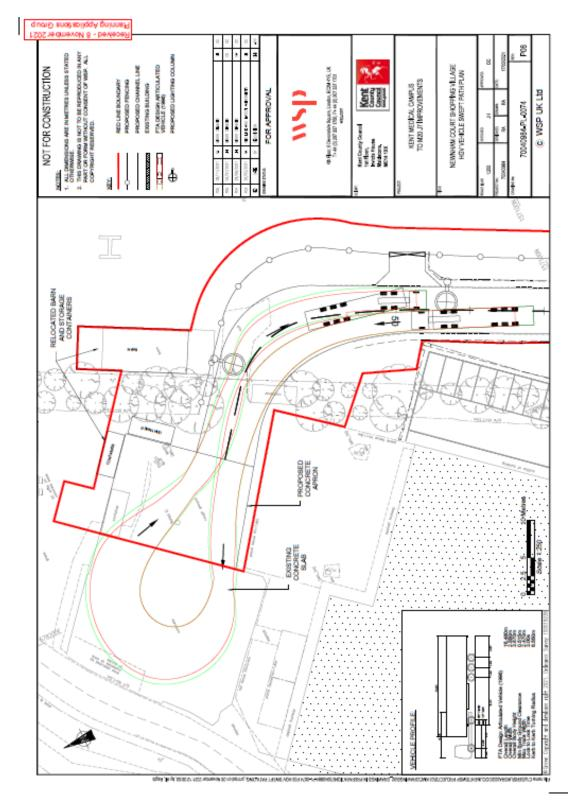
### **HGV Route Highway Construction Details**



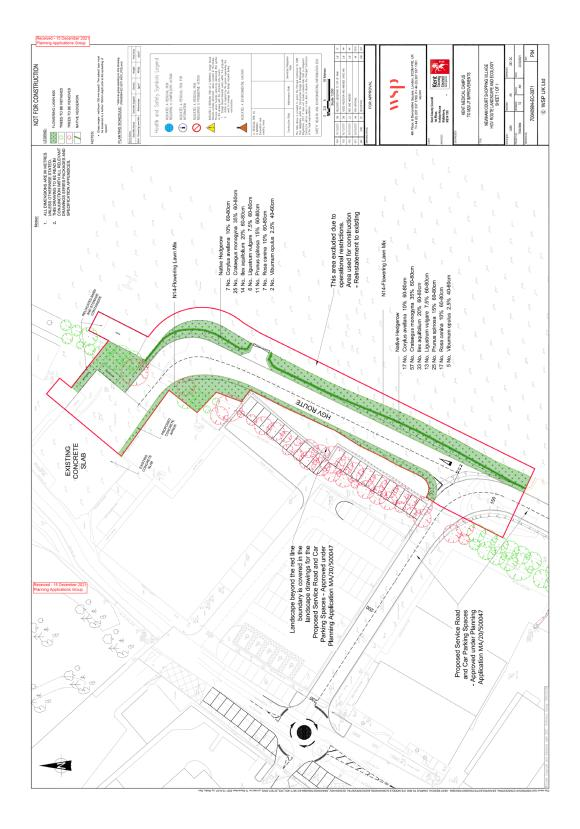
## **HGV Route Profile and Cross section**



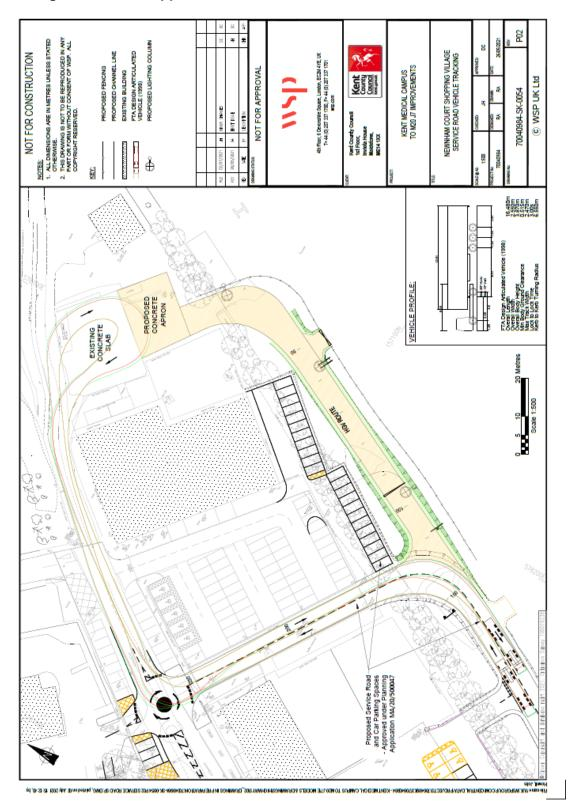
# **HGV Vehicle Swept Path Plan**



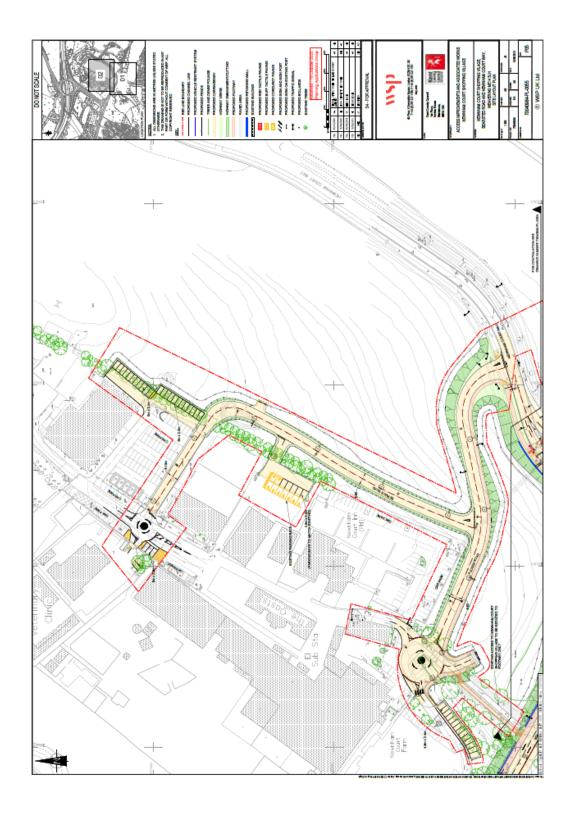
## **HGV** route landscape



Plan showing service road vehicle tracking to the existing concrete slab using the existing service road approved under MA/20/500047



**Existing Approved Scheme (MA/20/500047)** 



## **Existing Barn to be relocated**



Existing container and field gate



Proposed area for concrete apron adjoining existing concrete slab



**Existing concrete slab** 

