Kent Flood Risk Management Committee 12 July 2023

Southern Water Clean Rivers and Seas Taskforce Update

Jon Yates, Programme Delivery Lead - East





What is the Clean Rivers and Seas Task Force?

- Southern Water initiative set up in November 2021, with the aim of reducing the use of storm overflows.
- Responsible for delivering pathfinder projects over the next two years, as well as delivering a regional plan to reduce storm overflows between now and 2030.





Link to
Southern
Water
website:
Clean
Rivers and
Seas Task
Force



Our task force is exploring ways to reduce storm overflows via our pathfinder projects



The Clean Rivers and Seas Task Force is a dedicated team that is working to significantly reduce the use of storm overflows by 2030. It is delivering six pathfinder projects over the next two years.

Pan Parishes

- Sealing private pipework with an innovative chemical called Tubogel, as well as sealing the public sewer network to reduce groundwater infiltration.
- Exploring the creation of a local wetland.

Swalecliffe

- Working to reduce Swalecliffe's 74 hectares of hard surfaces.
- Separating the surface water and sewer network.
- Hotspot mapping shows us where to target solutions.

Margate

- Finding opportunities to increase surface water drainage with local councils. For example, reducing the amount of hard surfaces across Margate.
- Looking at opportunities to separate the surface water and sewer network and improve drainage.





HAMPSHIRE

ISLE OF WIGHT

Sandown

Sandown

- Enhancing wastewater pumping station control, surface water removal and storage solutions.
- Trialling slow-drain water butts in Havenstreet.

WEST SUSSEX



KENT

Swalecliffe

Deal

Deal

Fairlight Pathfinder
for home
Technical Report
December 2022

SUSSEX

Engaging with schools.Surveying surface water connections.

and gardens and more green spaces.

Working with the local councils and

Installing smart or passive water

butts or rain planters.

 Introducing rainfall monitors and tracking the flow of surface water.

highways to introduce roadside verges, parks

- Improving our Golf Road pumping station.
- Increasing our storm tank capacity.

There are broadly 3 main types of intervention to reduce storm overflow use:


1. Source control (removing and slowing the flow of rain water)
Rainwater harvesting, Permeable paving, Green roofs, Soakaways
(includes tree pits), Rain garden (swales), Planters

2. Optimisation of existing infrastructure

Optimisation, tweaking of connected systems and interface, Different mechanical and electrical equipment (e.g. pumps), Improvements in pumping station and storm tank use and control, Smart network control with increased digitalisation

3. Build bigger infrastructure (building larger pipes, pumping stations, etc.)

Wetlands treatment (Groundwater), Sewer lining/sealing (Groundwater), Larger sewers, Large storm tanks, Large treatment works





Kent Catchment Update




Optimisation

Whitstable and Deal



Albert Road



Dear Max,

I hope that you are well.

I took this photo yesterday after some fairly heavy rain - so am quite relieved that the new pipe work and gullies along the road appear to be functioning. I don't care to remember when we first got involved!

Anyhow, I am wondering what the status of the works at Pumping station are. SW have mentioned in the past that there was an upgrade planned but I'm not sure who to ask. The Task Force remit was I understand to follow up on these items. Is there an update available yet?


Kind regards

Peter Wyatt

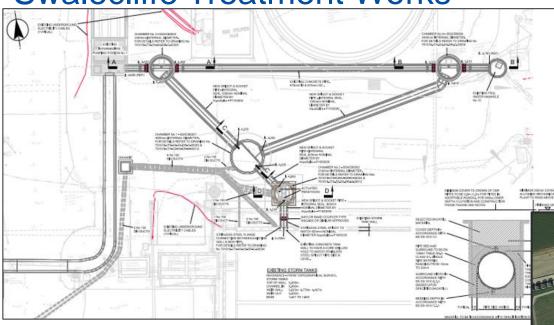


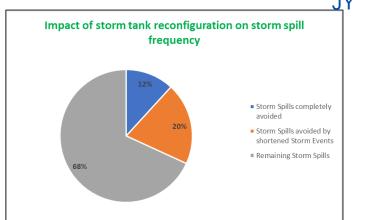
Construction works completed November 2022

Flood risk resilience increase in Albert Road Deal.



Swalecliffe Treatment Works





Construction works completed May 2023. Permit Variation acceptance for the trail with the Environment Agency for review.




Centaur Gates





- Diamond Road CSO, modelled c60% reduction in spill
- Tankerton Circus CSO, modelled c40% reduction in spill



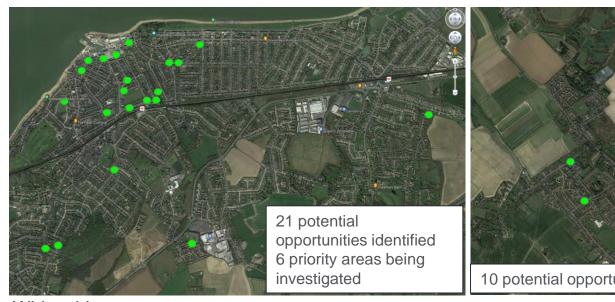


Misconnections

Whitstable and Deal



Misconnections

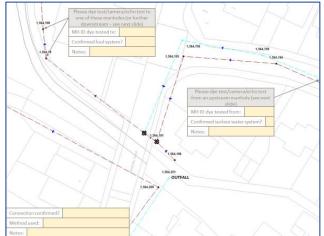


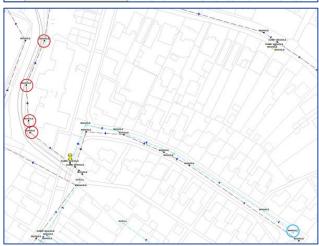


Whitstable Deal



Surface Water Connections





Misconnection Methodology

- Once potential location identified, the network is dye traced and route mapped.
- Ecology and Environmental desktop study to identify potential opportunities and risk of misconnection. Review of Flood Risk Activity Permit requirements.
- Fluidion test (E-Coli) and Merc Test (ammonia) of the surface water line at the connection point and upstream on the surface water.
- Realignment of the misconnection (Construction)
- Testing and monitoring of the misconnection post construction

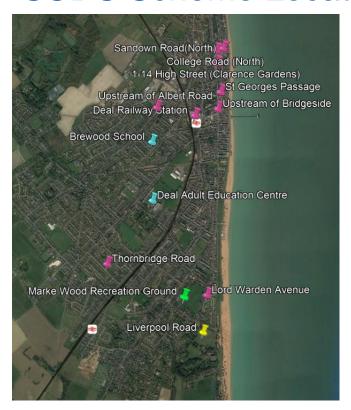
Southerr

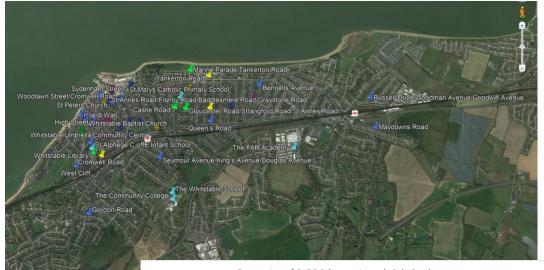
SuDs Schemes

Whitstable, Deal and Margate




SUDS Scheme Locations



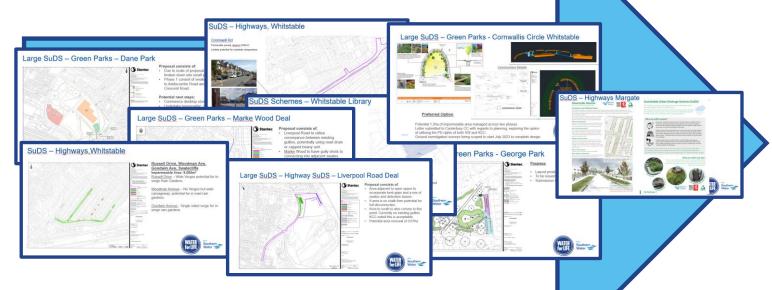


Whitstable



Deal

Route to Delivery



- Identified Schemes are moving from concept design to outline
- Surveys are underway to gather more details
- A wider integrated team inclusive of KCC has been established to review schemes and integrate development



SuDS – Highways Margate

Gloucester Avenue

Proposed street improvements







Proposals are being

considered for the

Southern half of I

Gloucester Avenue

Introduction: the Pathfinder Project

The Pathfinder project is a collaborative project which aims to improve water quality throughout Kent, The project aims to reduce the amount of surface water runoff from hard surfaces (roads, paths, roofs etc) entering the combined drainage network. The effect of this will be to reduce the number of spills from Combined Sever Overflows (CSOs)

As part of this project, funding is available to undertake landscape improvements to sites (such as Gloucester Avenue) which can help the project achieve this goal.

What is being proposed?

Adaptation of existing grassed verges along Gloucester Avenue, to take rainwater run-off from the road surface into shallow, grassed channels, and new tree planting.

Why is this work proposed?

The modified verges will collect and channel rainwater, which will be absorbed into the ground and by plants. These types of Landscape design features are called "SuDS" (Sustainable Urban Drainage Systems). See next page for more into on SuCS.

Will this change the street?

Very little - the proposals are designed to fit into the existing layout/verge footprint. The profile of the grass surface will be shaped to provide a shallow channel. Changes will be relatively small, and offer environmental benefits in terms of surface water management and flood risk reduction.

Where is this proposed?

Southern half of Gloucester Avenue (see right)

When will the work take place?

To be confirmed - expected to be in late 2023, subject to Kent County Council approvals and consultation.



Sustainable Urban Drainage Systems (SuDS)

The Pathfinder project is developing and building Sustainable Urban Drainage Systems ("SuDS") in the Kent area.

These proposed projects will reduce the flow of surface water entering the combined sewer network. The key aim of the Pathfinder project is to reduce spills from Combined Sewer Overflows (CSOs).



Why are SuDS needed?



A increase in rainfall and storms due to climate change, combined with an increase in development (hard paved surfaces such as roads and paths) means that the existing drainage network is full to capacity. In high rianfall events this can lead to flooding and CSO spills



Surface water picks up pollutants as it runs across roads and other surfaces, enters the drains and ends up in water courses reducing the quality of the water. Many drainage systems in towns and cities are part of the combined sewer system - this takes water from both surface rainfall, and waste water from buildings.



In high rainfall events, the drains fills to capacity. When this happens, excess water is released into rivers and the sea. Where this water comes from combined drainage systems, waste and other contaminants are often contained within the discharge.

SuDS help by reducing the flow of water into drains, which reduces the strain on existing underground drainage networks. This can help prevent spills from Combined Sewer Overflows (CSOs), reducing flooding, and improving water quality.

What do SuDS look like?



There are lots of different types of SuDS - you've probably walked past one on the street and not even noticed! They can look like planters, grassed verges, treepits, or other landscape features. This page shows some examples:





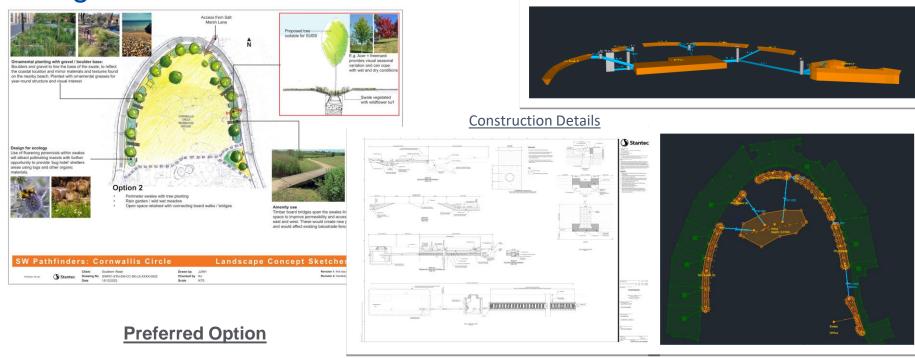






SW Pathfinder

Large SuDS – Green Parks - Cornwallis Circle Whitstable



Potential 1.2ha of impermeable area managed across two phases.

Utilising the Permitted Development Right of both Kent County Council and Southern Water – Application for a Certificate of Lawful Development Underway



SuDS – Highways, Whitstable

Cromwell Rd

Permeable paving (approx 659m²)

Limited potential for roadside raingardens.

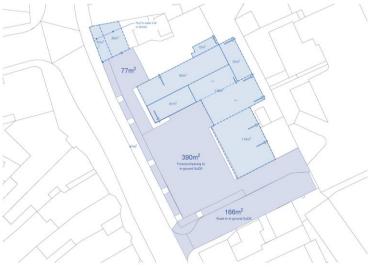






SuDS Schemes – Whitstable Library





Potential 0.11ha of impermeable area managed.

Excellent opportunity of educational and community links



SuDS – Highways, Whitstable



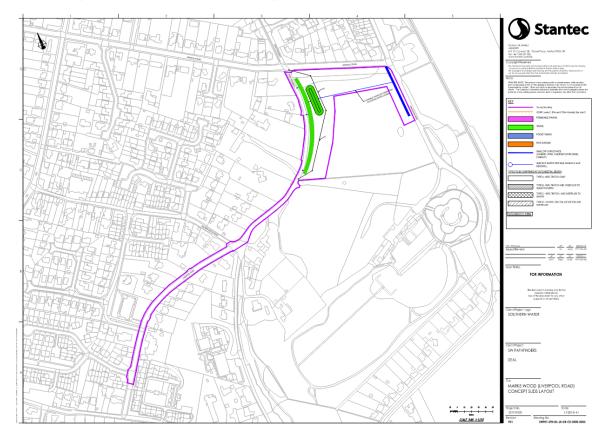
Russell Drive, Woodman Ave,
Goodwin Ave, Swalecliffe
Impermeable Area: 9,085m²
Russell Drive – Wide Verges potential for Inverge Rain Gardens.

<u>Woodman Avenue</u> – No Verges but wide carriageway, potential for in road rain gardens.

<u>Goodwin Avenue</u> - Single sided verge for inverge rain gardens



Large SuDS - Highway SuDS - Liverpool Road Deal



Proposal consists of;

- Area adjacent to open space to incorporate kerb grips and a mix of swales and detention basins.
- If area is on chalk then potential for full disconnection.
- Area to south to also convey to this point. Currently no existing gullies
- Potential area removal of 0.67ha



Large SuDS – Green Parks – Marke Wood Deal



Proposal consists of;

- Liverpool Road to utilise conveyance between existing gullies, potentially using road drain or capped beany unit.
- Marke Wood to have gully shots to connecting into adjacent swales.



Large SuDS – Green Parks – Dane Park



Proposal consists of;

- Due to scale of proposal, scheme broken down into small phases.
- Phase 1 consist of swales adjacent to Addiscombe Road and Park Crescent Road.

Potential next steps;

- Commence desktop studies.
- Undertake topographic, GPR/EML surveys.
- · Ground Infiltration testing.

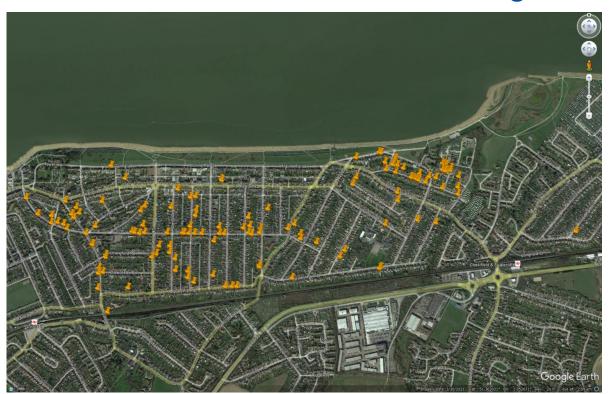


Planters and Water butts

Whitstable



Planters and Water Butts – Target 300







Date: April 2023 Contact: 0330 303 0368

ear Customer

"Slow the Flow" - Water butt installations

Southern Water is working hard to reduce Combine Sewer Overflow uses in Whitstable and we are introducing evidence-based solutions to help slow the flow of water within the catchment.

One of our initiatives is the installation of free water butts to residents and business within Whitstable, these will store and slow the flow of rainfall from entering the sewer network.

For this initiative to be successful we need our customers support and accept a free water butt system

Rescue 2 will be installing these butts on behalf of Southern Water throughout April and May 2023.

If you would like to receive a Slow the flow water butt, please book a survey with Rescue 2:

Please email your full name, address, and contact number to <u>Utilities@rescue2.co.uk</u> alternatively call on 01903 871105 and we will arrange a survey/installation.

Alternatively, visit our Storm Overflow pages on our website or contact us on the details below.

Telephone: 0330 303 0368 quoting Clean Rivers and Sea Task Force – Whitstable
Email: CustomerServices@southernwater.co.uk quoting Clean Rivers and Sea Task Force – Whitstable

In Whitstable, and we are hoping to achieve at least a 20 per cent reduction in total storm overflows in

these areas by spring 2025.

We are already taking action to make improvements to our treatment works in Swalecliffe and we are in the process of installing a storm reconfiguration system, where we utilise our onsite storage before using our long sea outfall, this will reduce Long Sea outfall events.

Yours Sincerely



Jon Yates Pathfinder Delivery Le

Southern Water, Southern House, Yeoman Road, Worthing BN13

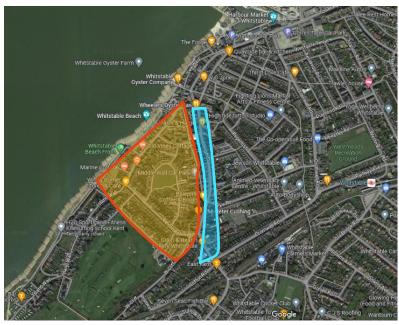
ubdentive Brasili, doubles in House, 1966 table, Pour ling Britis 3 (46). Suthertweater co. uik authert Wilder Borcos Ltd. Recisted Office: Southern House. Yearnen Road, Worthing SNI3 SNX Recistered in England No. 25



Target 300 –300 water butts installed in the CSO catchments in May 2023

Planters and Water Butts – The Next steps







Water butt second wave



Planter opportunities



SuDS for Schools

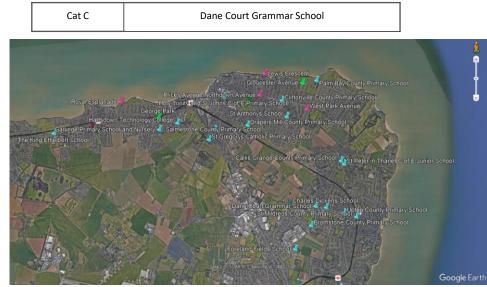
Margate



SuDS for Schools - Margate

- 13 schools participated in Cat A programme
- Other schools were removed from the project if they weren't connected into the foul sewer with two schools, Holy Trinity and St John's Church of England Primary School and St Anthony's School refusing the planters despite being connected
- Dane Court Grammar School in Broadstairs is our Kent Cat C school

	Bromstone Primary School, Broadstairs
	Callis Grange Nursery and Infant School
	Cliftonville Primary School
	Drapers Mills Primary Academy
	Garlinge Primary School and Nursery
Margate	Palm Bay Primary School
Cat A	Salmestone Primary School
	St Gregory's Catholic Primary School
	St Mildred's Primary Infant School
	St Peter-in-Thanet CofE Junior School
	Upton Junior School
	Hartsdown Academy
	Cliftonville Primary School



SuDS for Schools

- Year one project is now complete, with 43 schools receiving 5 free raingarden planters which were installed on site – Cat A schools
- 4 schools are having SuDS schemes designed and signed off next month, ready for work to commence over the summer – Cat C schools
- In total, 22 Kent schools participated in Cat A programme and 1 school in the Cat C
- We've started holding education sessions with the schools involved, including 6 schools in Kent. This part of the project will be ongoing until the summer
- Successful DfE bid to work with another 50 schools this financial year (April 2023 March 2024). The list of schools is TBC but will predominately focus on the Pathfinder areas

