From: Rebecca Spore, Director of Infrastructure

To: Kent Flood Risk and Water Management Committee – 14th March

2024

Subject: Environment Agency and Met Office Alerts and Warnings and

KCC severe weather response activity

Classification: Unrestricted

Summary: To update Kent Flood Risk and Water Management Committee on the current water situation, weather statistics, Environment Agency and Met Office Warnings, and flood response activity since the last meeting of the Committee on 14th November 2023.

Recommendation: The Committee is asked to note the warnings received since the last meeting of the Committee.

1. Background

- 1.1 This report is the latest of the regular updates to the Committee addressing the current water situation and recent severe weather and associated emergency response activity in Kent.
- 1.2 The KCC Resilience and Emergency Planning Service Duty Emergency Planning Officer (DEPO) and Contact Point receive Environment Agency (EA) and Met Office alerts and warnings regarding severe weather on a 24/7 basis. Any site-specific severe weather impacts are notified to the DEPO by the emergency services and other resilience partners, with reports from the public received by Contact Point and passed on to the DEPO and/or Kent Highways. DEPO further initiates multiagency reporting using the County Council's innovative Severe Weather Impacts System (SWIMS) to capture resources and costs arising from severe weather incidents.
- 1.3 Some 85,500 residential and commercial addresses across Kent are located within areas identified as at risk from fluvial (river) or tidal (coastal) flooding. Where possible, flood vulnerable properties are offered a Flood Warning Service by the EA. Early warning of flood risk to communities (including areas outside of floodplains) is delivered through Flood Guidance Statements, Severe Weather Warnings and mobilisation of the Kent Resilience Forum (KRF) Severe Weather Advisory Group (SWAG).

2. Kent water situation and weather statistics

2.1 November 2023 recorded rainfall 161% above the long-term average for Kent, with temperatures +0.1°C average. This trend extended into December, which saw 113% of average rainfall and mean temperatures +2.3°C above average. January was a drier month across the County, with 84% of long-term rainfall average recorded, with mean temperatures -0.1°C below average.

- 2.2 However, February was the standout month for extreme weather, with 242% of the long-term rainfall total falling in Kent and temperatures +3.2°C above the 1990-2020 long-term average. The beginning of March and arrival of meteorological spring has seen the onset of drier conditions, though remaining unseasonably mild.
- 2.3 The latest river flow data available from the Environment Agency, covering January, ranged from notably high in east Kent to normal and above normal in the rest of the Kent and South London region. The highest flows were seen in the River Dour at Crabble Mill, which saw 200% of the long-term average, influenced by the high groundwater levels in the area.
- 2.4 Groundwater levels in the chalk and lower greensand aquifers continued to rise throughout much of January and February, with an alert in place for groundwater flooding in East Kent, encompassing the Alkham and Petham Bournes, and Nailbourne.
- 2.5 Bewl Reservoir was below normal capacity in January, at 67%, which was related to ongoing operational works. Bough Beech is currently at normal level for the time of the year, at 99%.
- 2.6 130 flood alerts and eight warnings were issued by the EA since the last meeting of the Committee (107 fluvial and 31 coastal)¹. This contrasts with a total of just nine flood alerts across the corresponding period in 2023 (four fluvial and five coastal).
- 2.7 The Met Office issued 28 yellow and five amber weather warnings between November and February (14 for rain, 2 for thunderstorm, 12 for wind, one for snow and ice and four for ice)². This compares with 26 yellow weather warnings between November 2022 and March 2023 (seven for fog, five for snow and ice, five for ice, four for rain, two for wind and rain, two for snow and one for thunderstorm).
- 2.8 The Thames Barrier was closed on ten occasions since the last meeting (all for operational purposes)³. The figure for the corresponding period last year was five (two for operational and three for test purposes).

3. Recent Incident Response and Exercises

3.1 Named storms Elin and Fergus (9th – 10th December), Gerrit (27th – 28th December), Henk (2nd January), Isha and Jocelyn (21st – 24th January) all resulted in localised damage to property and critical infrastructure. This included a scaffolding collapse at Swanley on the evening of 27th December and hoardings blown onto parked cars in Maidstone on New Year's Day. Some

¹ Please see appendix 1

² Please see appendix 2

³ Please see appendix 3

localised disruption to electricity and water supplies also occurred during each of these storm events, most notably during Storm Isha around the 21st December. The initiation of multiagency command and control enabled effective co-operation across local planning and response. Latterly, a Severe Weather Advisory Group (SWAG) was mobilised for the heavy rainfall experienced overnight on 25th and 26th February.

- 3.2 In terms of recent operational flood-response activity, it was surface water and highway flooding that generated the most significant impacts for Kent residents, businesses and responders. For example, November 2023 saw the onset of widespread surface water flooding impacts across Romney Marsh, including at Lydd and New Romney. To ensure the most effective partnership response, KCC Emergency Planning initiated multiagency co-ordination meetings with participation from Southern Water, the Environment Agency, Folkestone and Hythe District Council, Romney Marsh Internal Drainage Board and key KCC services.
- 3.3 The exceptionally wet weather experienced through much of the winter⁴³ also resulted in localised sewage and contaminated run-off incidents, affecting homes, businesses and the natural environment. Notable multiagency pollution control responses were undertaken at locations in Dover, Maidstone and Swale.
- 3.4 In February, technical operations at the Wingham water works, that serves Aylesham and Adisham reservoirs, were impacted by heavy rainfall. As a consequence, Southern Water mobilised their contingency plan, resulting in around 5,000 properties being provided with bottled water, seven farms receiving water bowsers, while some 1,625 priority services customers and 21 care homes received bespoke support. Bottled water stations were also established at Aylesham and Canterbury. In addition, Howletts Wild Animal Park and Wingham Wildlife Park maintained their tapped supply through tankers injecting water into the local supply network.
- 3.5 Heavy rainfall also contributed to landslips, notably affecting a large irrigation pond at Bearsted on 11th January, which saw a Tactical Co-ordinating Group initiated and a multiagency team deployed to knock door-to-door to warn and inform residents living downstream. Cliff and railway embankment collapses have also been observed, likely exacerbated by the prevailing very wet conditions. These included collapses at The Leas in Folkestone during January and Newington in February, with the latter event resulting in some significant local disruption to rail services.
- 3.6 Exercise Dryad took place on 22nd November at Folkestone and Hythe District, with a scenario predicated on flooding from the Pent Stream, an urban rapid response catchment. A range of partners participated, including Kent Fire and Rescue Service, KCC, Ashford Borough Council and Dover District Council. A structured debrief for the exercise was facilitated by Kent Resilience Team on 30th January to capture learning from the exercise.

-

⁴ Please see appendix 4

4. Outlook

- 4.1 The Met Office three-month outlook summary indicates a 15% chance that March to May will be cooler than average (0.8 times the normal chance), a 60% chance that it will be near average (1.0 times the usual chance) and a 25% chance that it will be warmer than average (1.3 times the usual chance). In terms of rainfall, the summary indicates a 25% chance the season will be drier than average, 55% chance that it will be near average and a 20% chance it will be wetter than average. As regards likely wind speeds, the summary suggests a 25% chance that it will be calmer than average, a 60% chance that they will be near average and 15% chance of windier than average conditions.
- 4.2 The EA continuously runs surge forecasts, informed by astronomical tide calculations. If a risk of coastal flooding is forecast, then this information is communicated to partners. Indeed, we are currently in the midst of notably high equinoctial spring tides, with a corresponding elevated risk of coastal flooding, if in combination with high winds, until 14th March at Sheerness and 15th March at Rye. However, coastal flooding can still occur outside of high spring tides.
- 4.3 Kent Flood Risk and Water Management Committee will continue to receive regular updates on water resources, flood alerts, weather warnings and response.

5. Recommendations

5.1 The Committee is asked to note the warnings received since the last meeting of the Committee.

6. Contact Details

Report Author: Tony Harwood (Resilience and Emergency Planning Manager), Infrastructure, Deputy Chief Executive's Department, tel. 03000 413 386, e-mail tony.harwood@kent.gov.uk

Relevant Director: Rebecca Spore (Director of Infrastructure), Deputy Chief Executive's Department tel. 03000 412 064, email rebecca.spore@kent.gov.uk

Ap	Appendix 1: EA Flood Alerts and Warnings issued since 14th November 2023					
No.	Date issued	Flood Zone	Status			
1	14/11/2023	Upper River Medway Area	Flood Alert			
2	14/112023	River Beult from Pluckley and Bethersden to Hampstead Lock at Yalding	Flood Alert			
3	14/11/2023	Lower River Medway Area	Flood Alert			
4	15/11/2023	Tidal Stour Area from Fordwich to Stonar Cut	Flood Alert			
5	16/11/2023	Upper River Stour	Flood Alert			
6	24/11/2023	Isle of Sheppey and Coast from Kemsley to Seasalter	Flood Alert			
7	24/11/2023	Coast from Whitstable to Margate	Flood Alert			
8	24/11/2023	Coast from Dartford to Allhallows	Flood Alert			
9	24/11/2023	Tidal Medway, Medway estuary and Isle of Grain	Flood Warning			
10	24/11/2023	Coast from Ramsgate to Kingsdown	Flood Alert			
11	24/11/2023	/2023 Coast from St Margaret's at Cliffe to Sandgate				
12	24/11/2023	Tidal Medway, Medway estuary and Isle of Grain	Flood Alert			
13	24/11/2023	Tidal Thames riverside from Dartford Creek and The Mardyke to the Thames Barrier	Flood Alert			
14	24/11/2023	Lower River Medway Area	Flood Alert			
15	24/11/2023	Tidal Stour Area from Fordwich to Stonar Cut	Flood Warning			
16	03/12/2023	Rivers Eden and Eden Brook Area	Flood Alert			
17	03/12/2023	Upper River Medway Area	Flood Alert Flood Alert			
18	03/12/2023	Upper River Stour				
19	03/12/2023	River Rother and its tributaries from Turks Bridge to the Royal Military Canal				
20	04/12/2024	River Beult from Pluckley and Bethersden to Hampstead Lock at Yalding Flood				
21	04/12/2024	Lower River Medway Area	Flood Alert			
22	09/12/2023	River Rother and its tributaries from Turks Bridge to the Royal Military Canal				
23	09/12/2023	Upper River Medway Area	Flood Alert			
24	09/12/2023	Upper River Stour	Flood Alert			
25	09/12/2023	River Beult from Pluckley and Bethersden to Hampstead Lock at Yalding				
26	12/12/2023	Tidal Stour Area from Fordwich to Stonar Cut	Flood Alert			

29 12/12/2023 Plenty, Swalecliffe and West Brooks Flood Alert 30 12/12/2023 Upper River Medway Area Flood Alert 31 12/12/2023 Upper River Stour Flood Alert 32 12/12/2023 River Teise area from Lamberhurst to Goudhurst Flood Alert 33 12/12/2023 River Bourne from Hadlow to East Peckham Flood Alert 34 12/12/2023 River Beult from Pluckley and Bethersden to Hampstead Lock at Yalding Flood Alert 35 12/12/2023 Lower River Medway Area Flood Alert 36 12/12/2023 Middle River Medway Area Flood Alert 37 13/12/2023 Grove Ferry and Plucks Gutter Flood Alert 39 20/12/2023 Groundwater flooding in East Kent Flood Alert 40 21/12/2023 Isle of Sheppey and Coast from Kemsley to Seasalter Flood Alert 41 22/12/2023 Tidal Stour Area from Fordwich to Stonar Cut Flood Alert 42 28/12/2023 Groundwater flooding in East Kent Flood Alert 43 31/12/2023 Lower River Medway Area <th>27</th> <th>12/12/2023</th> <th>Rivers Eden and Eden Brook Area</th> <th>Flood Alert</th>	27	12/12/2023	Rivers Eden and Eden Brook Area	Flood Alert
30 12/12/2023 Upper River Medway Area Flood Alert 31 12/12/2023 Upper River Stour Flood Alert 32 12/12/2023 River Teise area from Lamberhurst to Goudhurst Flood Alert 33 12/12/2023 River Bourne from Hadlow to East Peckham Flood Alert 34 12/12/2023 River Beult from Pluckley and Bethersden to Hampstead Lock at Yalding Flood Alert 35 12/12/2023 Lower River Medway Area Flood Alert 36 12/12/2023 Middle River Medway Area Flood Alert 37 13/12/2023 Grove Ferry and Plucks Gutter Flood Alert 39 20/12/2023 Groundwater flooding in East Kent Flood Alert 40 21/12/2023 Isle of Sheppey and Coast from Kemsley to Seasalter Flood Alert 41 22/12/2023 Tidal Stour Area from Fordwich to Stonar Cut Flood Alert 42 28/12/2023 Groundwater flooding in East Kent Flood Alert 43 31/12/2023 Upper River Medway Area Flood Alert 45 01/01/2024 River Beult from Pluckley and Bethersd	28	12/12/2023	River Darent from Westerham to Dartford	Flood Alert
31 12/12/2023 Upper River Stour Flood Alert 32 12/12/2023 River Teise area from Lamberhurst to Goudhurst Flood Alert 33 12/12/2023 River Bourne from Hadlow to East Peckham Flood Alert 34 12/12/2023 River Beult from Pluckley and Bethersden to Hampstead Lock at Yalding Flood Alert 35 12/12/2023 Lower River Medway Area Flood Alert 36 12/12/2023 Middle River Medway Area Flood Alert 37 13/12/2023 Grove Ferry and Plucks Gutter Flood Alert 39 20/12/2023 Groundwater flooding in East Kent Flood Alert 40 21/12/2023 Isle of Sheppey and Coast from Kemsley to Seasalter Flood Alert 41 22/12/2023 Tidal Stour Area from Fordwich to Stonar Cut Flood Alert 42 28/12/2023 Groundwater flooding in East Kent Flood Alert 43 31/12/2023 Upper River Medway Area Flood Alert 44 31/12/2023 Lower River Medway Area Flood Alert 45 01/01/2024 River Beult from Pluckley and Bethersd	29	12/12/2023	Plenty, Swalecliffe and West Brooks	Flood Alert
32 12/12/2023 River Teise area from Lamberhurst to Goudhurst 33 12/12/2023 River Bourne from Hadlow to East Peckham Flood Alert 34 12/12/2023 River Beult from Pluckley and Bethersden to Hampstead Lock at Yalding Flood Alert 35 12/12/2023 Lower River Medway Area Flood Alert 36 12/12/2023 Middle River Medway Area Flood Alert 37 13/12/2023 Grove Ferry and Plucks Gutter Flood Warning 38 19/12/2023 Groundwater flooding in East Kent Flood Alert 40 21/12/2023 Upper River Stour Flood Alert 41 22/12/2023 Isle of Sheppey and Coast from Kemsley to Seasalter Flood Alert 42 28/12/2023 Groundwater flooding in East Kent Flood Alert 43 31/12/2023 Groundwater flooding in East Kent Flood Alert 44 22/12/2023 Groundwater flooding in East Kent Flood Alert 45 31/12/2023 Groundwater flooding in East Kent Flood Alert 46 01/01/2024 River Beult from Pluckley and Bethersden to Hampstead Lock at Yalding Flood Alert 47 02/01/2024 River Beult from Pluckley and Bethersden to Hampstead Lock at Yalding Flood Alert 48 02/01/2024 River Beult from Pluckley and Bethersden to Hampstead Lock at Yalding Flood Alert 49 02/01/2024 River Bourne from Hadlow to East Peckham Flood Alert 50 02/01/2024 River Bourne from Hadlow to East Peckham Flood Alert 51 02/01/2024 River Bourne from Hadlow to East Peckham Flood Alert 52 04/01/2024 River Bourne from Westerham to Dartford Flood Alert 53 04/01/2024 River Bourne from Westerham to Dartford Flood Alert 54 04/01/2024 River Bourne from Hadlow to East Peckham Flood Alert 53 04/01/2024 River Bourne from Hadlow to East Peckham Flood Alert 54 04/01/2024 River Bourne from Hadlow to East Peckham Flood Alert 54 04/01/2024 River Bourne from Hadlow to East Peckham Flood Alert	30	12/12/2023	Upper River Medway Area	Flood Alert
32 12/12/2023 River Bourne from Hadlow to East Peckham Flood Alert 34 12/12/2023 River Beult from Pluckley and Bethersden to Hampstead Lock at Yalding Flood Alert 35 12/12/2023 Lower River Medway Area Flood Alert 36 12/12/2023 Middle River Medway Area Flood Alert 37 13/12/2023 Grove Ferry and Plucks Gutter Flood Alert 38 19/12/2023 Groundwater flooding in East Kent Flood Alert 39 20/12/2023 Upper River Stour Flood Alert 40 21/12/2023 Isle of Sheppey and Coast from Kemsley to Seasalter Flood Alert 41 22/12/2023 Flood From Fordwich to Stonar Cut Flood Alert 42 28/12/2023 Groundwater flooding in East Kent Flood Alert 43 31/12/2023 Upper River Stour Flood Alert 44 22/12/2023 Flood From Fordwich to Stonar Cut Flood Alert 44 31/12/2023 Upper River Medway Area Flood Alert 45 01/01/2024 River Beult from Pluckley and Bethersden to Hampstead Lock at Yalding Flood Alert 46 01/01/2024 River Beult from Pluckley and Bethersden to Hampstead Lock at Yalding Flood Alert 47 02/01/2024 River Beult from Pluckley and Bethersden to Hampstead Lock at Yalding Flood Alert 48 02/01/2024 River Bourne from Hadlow to East Peckham Flood Alert 49 02/01/2024 River Bourne from Hadlow to East Peckham Flood Alert 50 02/01/2024 River Bourne from Hadlow to East Peckham Flood Alert 51 02/01/2024 River Bourne from Westerham to Dartford Flood Alert 52 04/01/2024 River Bourne from Westerham to Dartford Flood Alert 53 04/01/2024 River Bourne from Hadlow to East Peckham Flood Alert 54 04/01/2024 River Bourne from Hadlow to East Peckham Flood Alert 54 04/01/2024 River Bourne from Hadlow to East Peckham Flood Alert 54 04/01/2024 River Bourne from Hadlow to East Peckham Flood Alert	31	12/12/2023	Upper River Stour	Flood Alert
34 12/12/2023 River Beult from Pluckley and Bethersden to Hampstead Lock at Yalding Flood Alert 36 12/12/2023 Lower River Medway Area Flood Alert 37 13/12/2023 Middle River Medway Area Flood Alert 37 13/12/2023 Grove Ferry and Plucks Gutter Warning 38 19/12/2023 Groundwater flooding in East Kent Flood Alert 40 21/12/2023 Upper River Stour Flood Alert 50 21/12/2023 Isle of Sheppey and Coast from Kemsley to Seasalter Flood Alert 22/12/2023 Tidal Stour Area from Fordwich to Stonar Cut Flood Alert 41 22/12/2023 Groundwater flooding in East Kent Flood Alert 42 28/12/2023 Groundwater flooding in East Kent Flood Alert 43 31/12/2023 Upper River Medway Area Flood Alert 44 31/12/2023 Upper River Medway Area Flood Alert 50 11/01/2024 River Beult from Pluckley and Bethersden to Hampstead Lock at Yalding Flood Alert 6 01/01/2024 River Bell throm Flood Alert 5 01/01/2024 River Rother and its tributaries from Turks Bridge 1 to the Royal Military Canal Flood Alert 6 02/01/2024 River Bourne from Hadlow to East Peckham Flood Alert 6 02/01/2024 River Bourne from Hadlow to East Peckham Flood Alert 7 02/01/2024 River Bourne from Hadlow to East Peckham Flood Alert 6 02/01/2024 River Bourne from Lamberhurst to Goudhurst Flood Alert 7 02/01/2024 River Darent from Westerham to Dartford Flood Alert 7 02/01/2024 River Darent from Westerham to Dartford Flood Alert 7 02/01/2024 River Darent from Westerham to Dartford Flood Alert 7 02/01/2024 River Bourne from Hadlow to East Peckham Flood Alert 7 02/01/2024 River Darent from Westerham to Dartford Flood Alert 7 02/01/2024 River Bourne from Hadlow to East Peckham Flood Alert 7 02/01/2024 River Darent from Westerham to Dartford Flood Alert 7 02/01/2024 River Bourne from Hadlow to East Peckham Flood Alert 7 02/01/2024 River Bourne from Hadlow to East Peckham Flood Alert 7 02/01/2024 River Bourne from Hadlow to East Peckham Flood Alert 7 02/01/2024 River Bourne from Hadlow to East Peckham Flood Alert 7 02/01/2024 River Bourne from Hadlow to East Peckham Flood Alert 7 02/01/2024 River Bourne from	32	12/12/2023		Flood Alert
Hampstead Lock at Yalding 12/12/2023	33	12/12/2023	River Bourne from Hadlow to East Peckham	Flood Alert
3612/12/2023Middle River Medway AreaFlood Alert3713/12/2023Grove Ferry and Plucks GutterFlood Warning3819/12/2023Groundwater flooding in East KentFlood Alert3920/12/2023Upper River StourFlood Alert4021/12/2023Isle of Sheppey and Coast from Kemsley to SeasalterFlood Alert4122/12/2023Tidal Stour Area from Fordwich to Stonar CutFlood Alert4228/12/2023Groundwater flooding in East KentFlood Alert4331/12/2023Upper River Medway AreaFlood Alert4431/12/2023Lower River Medway AreaFlood Alert4501/01/2024River Beult from Pluckley and Bethersden to Hampstead Lock at YaldingFlood Alert4601/01/2024Rivers Eden and Eden Brook AreaFlood Alert4702/01/2024River Rother and its tributaries from Turks Bridge to the Royal Military CanalFlood Alert4802/01/2024Upper River StourFlood Alert4902/01/2024River Bourne from Hadlow to East PeckhamFlood Alert5002/01/2024River Bourne from Lamberhurst to GoudhurstFlood Alert5102/01/2024River Darent from Westerham to DartfordFlood Alert5204/01/2024River Bourne from Hadlow to East PeckhamFlood Alert5304/01/2024River Bourne from Hadlow to East PeckhamFlood Alert5404/01/2024River Bourne from Hadlow to East PeckhamFlood Alert	34	12/12/2023	· · · · · · · · · · · · · · · · · · ·	Flood Alert
37 13/12/2023 Grove Ferry and Plucks Gutter Flood Warning 38 19/12/2023 Groundwater flooding in East Kent Flood Alert 39 20/12/2023 Upper River Stour Flood Alert 40 21/12/2023 Isle of Sheppey and Coast from Kemsley to Seasalter 41 22/12/2023 Tidal Stour Area from Fordwich to Stonar Cut Flood Alert 42 28/12/2023 Groundwater flooding in East Kent Flood Alert 43 31/12/2023 Upper River Medway Area Flood Alert 44 31/12/2023 Lower River Medway Area Flood Alert 45 01/01/2024 River Beult from Pluckley and Bethersden to Hampstead Lock at Yalding Flood Alert 46 01/01/2024 River Seden and Eden Brook Area Flood Alert 47 02/01/2024 River Rother and its tributaries from Turks Bridge to the Royal Military Canal Flood Alert 48 02/01/2024 Upper River Stour Flood Alert 50 02/01/2024 River Bourne from Hadlow to East Peckham Flood Alert 50 02/01/2024 River Bourne from Lamberhurst to Goudhurst Flood Alert 51 02/01/2024 River Darent from Westerham to Dartford Flood Alert 52 04/01/2024 River Darent from Westerham to Dartford Flood Alert 53 04/01/2024 River Bourne from Hadlow to East Peckham Flood Alert 54 04/01/2024 River Bourne from Hadlow to East Peckham Flood Alert	35	12/12/2023	Lower River Medway Area	Flood Alert
38 19/12/2023 Groundwater flooding in East Kent Flood Alert 39 20/12/2023 Upper River Stour Flood Alert 40 21/12/2023 Isle of Sheppey and Coast from Kemsley to Seasalter 41 22/12/2023 Tidal Stour Area from Fordwich to Stonar Cut Flood Alert 42 28/12/2023 Groundwater flooding in East Kent Flood Alert 43 31/12/2023 Upper River Medway Area Flood Alert 44 31/12/2023 Lower River Medway Area Flood Alert 45 01/01/2024 River Beult from Pluckley and Bethersden to Hampstead Lock at Yalding Flood Alert 46 01/01/2024 River Seden and Eden Brook Area Flood Alert 47 02/01/2024 River Rother and its tributaries from Turks Bridge to the Royal Military Canal Flood Alert 48 02/01/2024 Upper River Stour Flood Alert 50 02/01/2024 River Bourne from Hadlow to East Peckham Flood Alert 51 02/01/2024 River Bourne from Lamberhurst to Goudhurst Flood Alert 52 04/01/2024 River Darent from Westerham to Dartford Flood Alert 53 04/01/2024 River Bourne from Hadlow to East Peckham Flood Alert 54 04/01/2024 River Bourne from Hadlow to East Peckham Flood Alert	36	12/12/2023	Middle River Medway Area	Flood Alert
39 20/12/2023 Upper River Stour Flood Alert 40 21/12/2023 Isle of Sheppey and Coast from Kemsley to Seasalter Flood Alert 41 22/12/2023 Tidal Stour Area from Fordwich to Stonar Cut Flood Alert 42 28/12/2023 Groundwater flooding in East Kent Flood Alert 43 31/12/2023 Upper River Medway Area Flood Alert 44 31/12/2023 Lower River Medway Area Flood Alert 45 01/01/2024 River Beult from Pluckley and Bethersden to Hampstead Lock at Yalding Flood Alert 46 01/01/2024 Rivers Eden and Eden Brook Area Flood Alert 47 02/01/2024 River Rother and its tributaries from Turks Bridge to the Royal Military Canal Flood Alert 48 02/01/2024 Upper River Stour Flood Alert 49 02/01/2024 River Bourne from Hadlow to East Peckham Flood Alert 50 02/01/2024 River Bourne from Lamberhurst to Goudhurst Flood Alert 51 02/01/2024 River Darent from Westerham to Dartford Flood Alert 52 04/01/2024 River Bourne from Hadlow to East Peckham Flood Alert 53 04/01/2024 River Bourne from Hadlow to East Peckham Flood Alert	37	13/12/2023	Grove Ferry and Plucks Gutter	
Seasalter Flood Alert	38	19/12/2023	Groundwater flooding in East Kent	Flood Alert
41 22/12/2023 Tidal Stour Area from Fordwich to Stonar Cut Flood Alert 42 28/12/2023 Groundwater flooding in East Kent Flood Alert 43 31/12/2023 Upper River Medway Area Flood Alert 44 31/12/2023 Lower River Medway Area Flood Alert 45 01/01/2024 River Beult from Pluckley and Bethersden to Hampstead Lock at Yalding Flood Alert 46 01/01/2024 River Eden and Eden Brook Area Flood Alert 47 02/01/2024 River Rother and its tributaries from Turks Bridge to the Royal Military Canal Flood Alert 48 02/01/2024 Upper River Stour Flood Alert 49 02/01/2024 River Bourne from Hadlow to East Peckham Flood Alert 50 02/01/2024 River Bourne from Lamberhurst to Goudhurst Flood Alert 51 02/01/2024 River Darent from Westerham to Dartford Flood Alert 52 04/01/2024 River Darent from Westerham to Dartford Flood Alert 53 04/01/2024 River Bourne from Hadlow to East Peckham Flood Alert	39	20/12/2023	Upper River Stour	Flood Alert
42 28/12/2023 Groundwater flooding in East Kent Flood Alert 43 31/12/2023 Upper River Medway Area Flood Alert 44 31/12/2023 Lower River Medway Area Flood Alert 45 01/01/2024 River Beult from Pluckley and Bethersden to Hampstead Lock at Yalding Flood Alert 46 01/01/2024 Rivers Eden and Eden Brook Area Flood Alert 47 02/01/2024 River Rother and its tributaries from Turks Bridge to the Royal Military Canal Flood Alert 48 02/01/2024 Upper River Stour Flood Alert 49 02/01/2024 River Bourne from Hadlow to East Peckham Flood Alert 50 02/01/2024 River Bourne from Lamberhurst to Goudhurst Flood Alert 51 02/01/2024 River Darent from Westerham to Dartford Flood Alert 52 04/01/2024 River Bourne from Hadlow to East Peckham Flood Alert 53 04/01/2024 River Bourne from Hadlow to East Peckham Flood Alert	40	21/12/2023	1	Flood Alert
43 31/12/2023 Upper River Medway Area Flood Alert 44 31/12/2023 Lower River Medway Area Flood Alert 45 01/01/2024 River Beult from Pluckley and Bethersden to Hampstead Lock at Yalding Flood Alert 46 01/01/2024 River Seden and Eden Brook Area Flood Alert 47 02/01/2024 River Rother and its tributaries from Turks Bridge to the Royal Military Canal Flood Alert 48 02/01/2024 Upper River Stour Flood Alert 49 02/01/2024 River Bourne from Hadlow to East Peckham Flood Alert 50 02/01/2024 Middle River Medway Area Flood Alert 51 02/01/2024 River Teise area from Lamberhurst to Goudhurst Flood Alert 52 04/01/2024 River Darent from Westerham to Dartford Flood Alert 53 04/01/2024 River Bourne from Hadlow to East Peckham Flood Alert 54 04/01/2024 River Bourne from Hadlow to East Peckham Flood Alert	41	22/12/2023	Tidal Stour Area from Fordwich to Stonar Cut	Flood Alert
Lower River Medway Area Flood Alert 45 01/01/2024 River Beult from Pluckley and Bethersden to Hampstead Lock at Yalding Flood Alert 46 01/01/2024 Rivers Eden and Eden Brook Area Flood Alert 47 02/01/2024 River Rother and its tributaries from Turks Bridge to the Royal Military Canal Flood Alert 48 02/01/2024 Upper River Stour Flood Alert 49 02/01/2024 River Bourne from Hadlow to East Peckham Flood Alert 50 02/01/2024 Middle River Medway Area Flood Alert 51 02/01/2024 River Teise area from Lamberhurst to Goudhurst Flood Alert 52 04/01/2024 River Darent from Westerham to Dartford Flood Alert 53 04/01/2024 River Bourne from Hadlow to East Peckham Flood Alert 54 04/01/2024 River Bourne from Hadlow to East Peckham Flood Alert	42	28/12/2023	Groundwater flooding in East Kent	Flood Alert
45 01/01/2024 River Beult from Pluckley and Bethersden to Hampstead Lock at Yalding Flood Alert 46 01/01/2024 Rivers Eden and Eden Brook Area Flood Alert 47 02/01/2024 River Rother and its tributaries from Turks Bridge to the Royal Military Canal Flood Alert 48 02/01/2024 Upper River Stour Flood Alert 49 02/01/2024 River Bourne from Hadlow to East Peckham Flood Alert 50 02/01/2024 Middle River Medway Area Flood Alert 51 02/01/2024 River Teise area from Lamberhurst to Goudhurst Flood Alert 52 04/01/2024 River Darent from Westerham to Dartford Flood Alert 53 04/01/2024 River Bourne from Hadlow to East Peckham Flood Alert 54 04/01/2024 River Bourne from Hadlow to East Peckham Flood Alert	43	31/12/2023	Upper River Medway Area	Flood Alert
Hampstead Lock at Yalding 46 01/01/2024 Rivers Eden and Eden Brook Area Flood Alert 47 02/01/2024 River Rother and its tributaries from Turks Bridge to the Royal Military Canal 48 02/01/2024 Upper River Stour Flood Alert 49 02/01/2024 River Bourne from Hadlow to East Peckham Flood Alert 50 02/01/2024 Middle River Medway Area Flood Alert 51 02/01/2024 River Teise area from Lamberhurst to Goudhurst Flood Alert 52 04/01/2024 River Darent from Westerham to Dartford Flood Alert 53 04/01/2024 River Bourne from Hadlow to East Peckham Flood Alert 54 04/01/2024 River Bourne from Hadlow to East Peckham Flood Alert	44	31/12/2023	Lower River Medway Area	Flood Alert
47 02/01/2024 River Rother and its tributaries from Turks Bridge to the Royal Military Canal Flood Alert 48 02/01/2024 Upper River Stour Flood Alert 49 02/01/2024 River Bourne from Hadlow to East Peckham Flood Alert 50 02/01/2024 Middle River Medway Area Flood Alert 51 02/01/2024 River Teise area from Lamberhurst to Goudhurst Flood Alert 52 04/01/2024 River Darent from Westerham to Dartford Flood Alert 53 04/01/2024 River Bourne from Hadlow to East Peckham Flood Alert 54 04/01/2024 River Bourne from Hadlow to East Peckham Flood Alert	45	01/01/2024		Flood Alert
to the Royal Military Canal 102/01/2024 Upper River Stour Flood Alert 102/01/2024 River Bourne from Hadlow to East Peckham Flood Alert 102/01/2024 Middle River Medway Area Flood Alert 102/01/2024 River Teise area from Lamberhurst to Goudhurst Flood Alert 102/01/2024 River Darent from Westerham to Dartford Flood Alert 103/01/2024 River Bourne from Hadlow to East Peckham Flood Alert 104/01/2024 River Bourne from Hadlow to East Peckham Flood Alert 105/01/2024 River Bourne from Hadlow to East Peckham Flood Alert 105/01/2024 River Bourne from Hadlow to East Peckham Flood Alert 105/01/2024 River Bourne from Hadlow to East Peckham Flood Alert	46	01/01/2024	Rivers Eden and Eden Brook Area	Flood Alert
49 02/01/2024 River Bourne from Hadlow to East Peckham Flood Alert 50 02/01/2024 Middle River Medway Area Flood Alert 51 02/01/2024 River Teise area from Lamberhurst to Goudhurst Flood Alert 52 04/01/2024 River Darent from Westerham to Dartford Flood Alert 53 04/01/2024 River Bourne from Hadlow to East Peckham Flood Alert 54 04/01/2024 Rivers Eden and Eden Brook Area Flood Alert	47	02/01/2024	_	Flood Alert
5002/01/2024Middle River Medway AreaFlood Alert5102/01/2024River Teise area from Lamberhurst to GoudhurstFlood Alert5204/01/2024River Darent from Westerham to DartfordFlood Alert5304/01/2024River Bourne from Hadlow to East PeckhamFlood Alert5404/01/2024Rivers Eden and Eden Brook AreaFlood Alert	48	02/01/2024	Upper River Stour	Flood Alert
5102/01/2024River Teise area from Lamberhurst to GoudhurstFlood Alert5204/01/2024River Darent from Westerham to DartfordFlood Alert5304/01/2024River Bourne from Hadlow to East PeckhamFlood Alert5404/01/2024Rivers Eden and Eden Brook AreaFlood Alert	49	02/01/2024	River Bourne from Hadlow to East Peckham	Flood Alert
5102/01/2024GoudhurstFlood Alert5204/01/2024River Darent from Westerham to DartfordFlood Alert5304/01/2024River Bourne from Hadlow to East PeckhamFlood Alert5404/01/2024Rivers Eden and Eden Brook AreaFlood Alert	50	02/01/2024	Middle River Medway Area	Flood Alert
5304/01/2024River Bourne from Hadlow to East PeckhamFlood Alert5404/01/2024Rivers Eden and Eden Brook AreaFlood Alert	51	02/01/2024		Flood Alert
54 04/01/2024 Rivers Eden and Eden Brook Area Flood Alert	52	04/01/2024		
	53	04/01/2024	River Bourne from Hadlow to East Peckham	Flood Alert
FF 04/04/2024 Lipper Diver Medium Area Fleed Alert	54	04/01/2024	Rivers Eden and Eden Brook Area	Flood Alert
55 04/01/2024 Upper River Medway Area Flood Alert	55	04/01/2024		
56 04/01/2024 Shuttle and Cray Flood Alert	56	04/01/2024	Shuttle and Cray	Flood Alert

57	04/01/2024	River Teise area from Lamberhurst to	Flood Alert
_		Goudhurst River Teise and Lesser Teise area from	
58	04/01/2024	Horsmonden to Yalding Flood	
59	04/01/2024	River Beult from Pluckley and Bethersden to Hampstead Lock at Yalding	Flood Alert
60	05/01/2024	River Rother and its tributaries from Turks Bridge to the Royal Military Canal	Flood Alert
61	05/01/2024	Nailbourne and Little Stour Area	Flood Alert
62	05/01/2024	Lower River Stour	Flood Alert
63	13/01/2024	Isle of Sheppey and Coast from Kemsley to Seasalter	Flood Alert
64	14/01/2024	Coast from Ramsgate to Kingsdown	Flood Alert
65	14/01/2024	Coast from St Margaret's at Cliffe to Sandgate	Flood Alert
66	14/01/2024	Coast from Dartford to Allhallows	Flood Alert
67	14/01/2024	Coast from Whitstable to Margate	Flood Alert
68	14/01/2024	Tidal Medway, Medway estuary and Isle of Grain	Flood Alert
69	15/01/2024	Tidal Thames riverside from Dartford Creek and The Mardyke to the Thames Barrier	
70	15/01/2024	Coast from Dartford to Allhallows	Flood Alert
71	15/01/2024	Tidal Medway, Medway estuary and Isle of Grain	Flood Warning
72	25/01/2024	Groundwater flooding in East Kent	Flood Alert
73	31/01/2024	Isle of Shenney and Coast from Kemsley to	
74	02/02/2024	Groundwater flooding in East Kent	Flood Alert
75	08/02/2024	Rivers Eden and Eden Brook Area	Flood Alert
76	08/02/2024	Upper River Medway Area	Flood Alert
77	08/02/2024	River Bourne from Hadlow to East Peckham Flood	
78	08/02/2024	Upper River Stour	Flood Alert
79	08/02/2024	Lower River Stour	Flood Alert
80	08/02/2024	River Rother and its tributaries from Turks Bridge to the Royal Military Canal	
81	08/02/2024	River Beult from Pluckley and Bethersden to Hampstead Lock at Yalding Flood Al	
82	08/02/2024	Middle River Medway Area	Flood Alert
83	08/02/2024	Tidal Stour Area from Fordwich to Stonar Cut Flood Ale	

84	09/02/2024	Nailbourne and Little Stour Area	Flood Alert
85	09/02/2024	Groundwater flooding in East Kent	Flood Alert
86	10/02/2024	Tidal Thames riverside from Dartford Creek and The Mardyke to the Thames Barrier	Flood Alert
87	11/02/2024	Tidal Thames riverside from Dartford Creek and The Mardyke to the Thames Barrier	
88	12/02/2024	Tidal Thames riverside from Dartford Creek and The Mardyke to the Thames Barrier	Flood Alert
89	13/02/2024	Tidal Thames riverside from Dartford Creek and The Mardyke to the Thames Barrier	Flood Alert
90	18/02/2024	River Bourne from Hadlow to East Peckham	Flood Alert
91	18/02/2024	Rivers Eden and Eden Brook Area	Flood Alert
92	18/02/2024	Upper River Medway Area	Flood Alert
93	18/02/2024	Upper River Stour	Flood Alert
94	18/02/2024	River Darent from Westerham to Dartford	Flood Alert
95	18/02/2024	River Beult from Pluckley and Bethersden to Hampstead Lock at Yalding	Flood Alert
96	18/02/2024	River Rother and its tributaries from Turks Bridge to the Royal Military Canal	Flood Alert
97	18/02/2024	Lower River Medway Area	Flood Alert
98	22/02/2024	Upper River Medway Area	Flood Alert
99	22/02/2024	Upper River Stour	Flood Alert
100	22/02/2024	Rivers Eden and Eden Brook Area	Flood Alert
101	22/02/2024	Plenty, Swalecliffe and West Brooks	Flood Alert
102	22/02/2024	River Beult from Pluckley and Bethersden to Hampstead Lock at Yalding	Flood Alert
103	22/02/2024	River Rother and its tributaries from Turks Bridge to the Royal Military Canal	
104	22/02/2024	Lower River Medway Area	Flood Alert
105	22/02/2024	River Bourne from Hadlow to East Peckham	Flood Alert
106	23/02/2024	Lower River Stour Flood Al	
107	23/02/2024	Tidal Stour Area from Fordwich to Stonar Cut Flood	
108	24/02/2024	Tidal Stour Area from Fordwich to Stonar Cut Flood Al	
109	25/02/2024	Rivers on the Isle of Sheppey Area Flood Ale	

110	25/02/2024	River Darent from Westerham to Dartford	Flood Alert
111	25/02/2024	Haner Diver Medurey Area	Flood Alert
112	25/02/2024 25/02/2024	Upper River Medway Area Rivers Eden and Eden Brook Area	Flood Alert
113			Flood Alert
113	25/02/2024	Upper River Stour	Flood Alert
114	25/02/2024	River Rother and its tributaries from Turks Bridge to the Royal Military Canal	Flood Alert
115	25/02/2024	River Teise and Lesser Teise area from Horsmonden to Yalding	Flood Alert
116	25/02/2024	River Beult from Pluckley and Bethersden to Hampstead Lock at Yalding	Flood Alert
117	25/02/2024	Plenty, Swalecliffe and West Brooks	Flood Alert
118	25/02/2024	River Bourne from Hadlow to East Peckham	Flood Alert
119	25/02/2024	Middle River Medway Area	Flood Alert
120	25/02/2024	River Teise and Lesser Teise area from Horsmonden to Yalding	Flood Alert
121	25/02/2024	Middle River Medway Area	Flood Alert
122	25/02/2024	Lower River Stour	Flood Alert
123	25/02/2024	Hamstreet Arm Area	Flood Alert
124	26/02/2024	New Romney Sewage Arm Area	Flood Warning
125	26/02/2024	East Stour from Sellinge to East Ashford	Flood Warning
126	26/02/2024	New Romney Sewage Arm Area	Flood Alert
127	28/02/2024	Grove Ferry and Plucks Gutter	Flood Warning
128	28/02/2024	Tidal Stour Area from Fordwich to Stonar Cut	Flood Alert
129	29/02/2024	Tidal Stour Area from Fordwich to Stonar Cut	Flood Alert
130	29/02/2024	Grove Ferry and Plucks Gutter	Flood Warning
131	01/03/2024	Groundwater flooding in East Kent	Flood Alert
132	01/03/2024	Rivers Eden and Eden Brook Area	Flood Alert
133	01/03/2024	Upper River Medway Area	Flood Alert
134	01/03/2024	Upper River Stour	Flood Alert
135	01/03/2024	Lower River Medway	Flood Alert
136	01/03/2024	Lower River Stour	Flood Alert
137	02/03/2024	River Darent from Westerham to Dartford	Flood Alert
138	02/03/2024	River Rother and its tributaries from Turks Bridge to the Royal Military Canal	

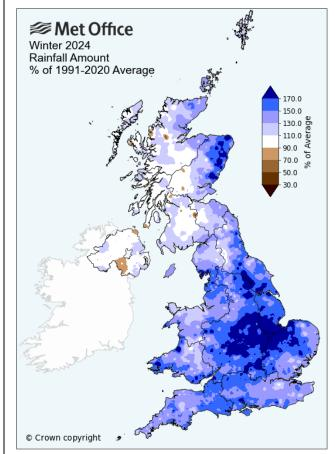
Appendix 2: Met Office Severe Weather Warnings – 1st June to 3rd November 2023

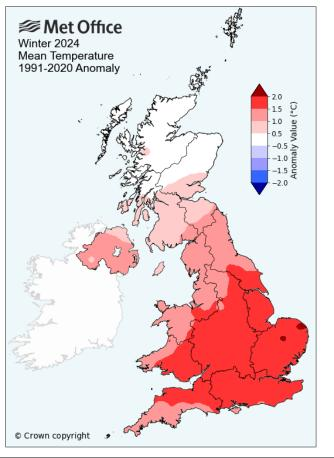
Weather Element	Number of Warnings	No of Different Events	Dates covered by Events
Rain	14	7	3 rd December, 8 th January, 8 th – 9 th January 17 th – 18 th January
Thunderstorm	2	1	14 th November
Wind	12	5	27 th December, 30 th – 31 st December, 2 nd January, 21 st – 22 nd January, 22 nd February
Snow and Ice	1	1	1 st – 2 nd December
Ice	4	4	3 rd December, 8 th January, 8 th – 9 th January, 17 th – 18 th January

Appendix 3: Environment Agency Thames Barrier closures since 12th July 2023					
No.	Thames Barrier closures	Date	Status		
1	Thames Barrier closed	23/11/23	Operational		
2	Thames Barrier closed	04/12/23	Operational		
3	Thames Barrier closed	13/01/24	Operational		
4	Thames Barrier closed	14/01/24	Operational		
5	Thames Barrier closed	15/01/24	Operational		
6	Thames Barrier closed	10/02/24	Operational		
7	Thames Barrier closed	11/02/24	Operational		
8	Thames Barrier closed	12/02/24	Operational		
9	Thames Barrier closed	13/02/24	Operational		
10	Thames Barrier closed	24/02/2024	Operational		

Appendix 4: Met Office Winter Statistics England Stats:

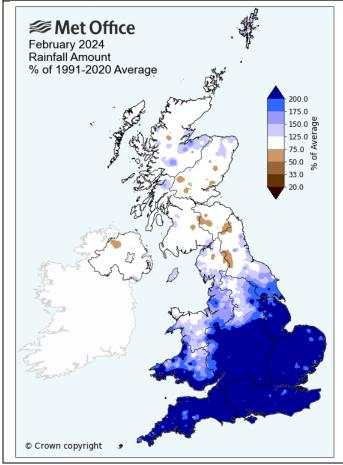
- Winter 2023/24 = Mild and Wet
- Rainfall = 149& of Long-Term Average
- Temperature = +1.7 Celsius

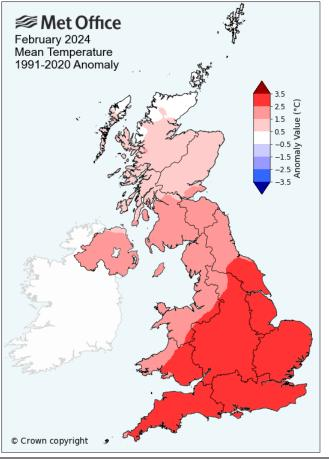




Appendix 4: Met Office February Statistics England Stats:

- February 2024 = Mild and Wet
- Rainfall = 196% of Long-Term Average
- Temperature = +2.9 Celsius





Appendix 4: Met Office Kent Statistics – November to February Compared to 1991-2020 Long-Term Average

Month	Rain ¹	Mean Temp ¹
November	161%	+0.1 C
December	113%	+2.3 C
January	84%	-0.1 C
February	242%	+3.2 C

