Commissioning Plan for Education Provision in Kent

2023 – 2027







TABLE OF CONTENTS

1.	Contact Details	5
2.	Foreword	6
3.	Executive Summary	7
3.1	Purpose	7
3.2	The Kent Context	7
3.3	What We Are Seeking to Achieve	7
3.4	Principles and Guidelines	7
3.5	Kent's Demographic Trends	7
3.6	Capital Funding	8
3.7	Kent's Forward Plan – Commissioning Summary	10
3.8	Special Educational Needs	13
3.9	Early Education and Childcare	13
3.10	Post-16 Education and Training in Kent	13
4.	What We Are Seeking to Achieve	15
5.	Principles and Planning Guidelines	16
5.1	Principles and Guidelines	16
5.2	Over-Arching Principles	16
5.3	Planning Guidelines – Primary	17
5.4	Planning Guidelines – Secondary	17
5.5	Planning Guidelines - Special Educational Needs	17
5.6	Planning Guidelines - Expansion of Popular Schools and New Provision	18
5.7	Small Schools	18
6.	Capital Funding	19
6.1	Introduction	19
6.2	Basic Need	19
6.3	Free Schools Programme	19
6.4	Developer Contributions	19
6.5	Value for Money	20
7.	Commissioning Statutory School Provision	22
7.1	Duties to Provide for Ages 4-16 Years	22
7.2	Kent-Wide Summary	22
7.3	Forecast Pupils in Mainstream Primary/Secondary Schools	26
7.4	Travel to School Flows	31
7.5	Migration into Kent	32
7.6	Ashford	34
7.7	Canterbury	42
7.8	Dartford	51
7.9	Dover	60
7.10	Folkestone and Hythe	68



7.11	Gravesham	75
7.12	Maidstone	83
7.13	Sevenoaks	91
7.14	Swale	100
7.15	Thanet	108
7.16	Tonbridge and Malling	115
7.17	Tunbridge Wells	122
8.	Commissioning Special Educational Needs	129
8.1	Duties to Provide for Special Educational Needs and Disabilities (SEND)	129
8.2	Kent Overview	129
8.3	Education Heath and Care Plans	130
8.4	Age Groups	130
8.5	SEN Need Types	131
8.6	Provision	132
8.7	Specialist Educational Provision in Kent – Specialist Resource Provisions	133
8.8	Kent Special Schools and Satellite Provisions	133
8.9	Independent Non-maintained Provision	
8.10	Post 16 SEN provision	133
	Forecasts and Future Demands	
8.12	Future Commissioning of Provision	136
	3	
9.	Commissioning Early Years Education and Childcare	138
		138
9.	Commissioning Early Years Education and Childcare Legislative Context and Free Entitlements Early Education and Childcare Provision in Kent	138 138 138
9. 9.1	Commissioning Early Years Education and Childcare Legislative Context and Free Entitlements	138 138 138
9. 9.1 9.2	Commissioning Early Years Education and Childcare Legislative Context and Free Entitlements Early Education and Childcare Provision in Kent	138 138 138 139
 9.1 9.2 9.3 	Commissioning Early Years Education and Childcare Legislative Context and Free Entitlements Early Education and Childcare Provision in Kent Childcare Sufficiency Assessment Sufficiency of Childcare Places for Children Aged 0-4 Years Old Sufficiency Estimates by Planning Area	138 138 139 139 140
 9.1 9.2 9.3 9.4 	Commissioning Early Years Education and Childcare Legislative Context and Free Entitlements Early Education and Childcare Provision in Kent Childcare Sufficiency Assessment Sufficiency of Childcare Places for Children Aged 0-4 Years Old Sufficiency Estimates by Planning Area Future Planning	138 138 139 139 140 140
9.1 9.2 9.3 9.4 9.5	Commissioning Early Years Education and Childcare Legislative Context and Free Entitlements Early Education and Childcare Provision in Kent Childcare Sufficiency Assessment Sufficiency of Childcare Places for Children Aged 0-4 Years Old Sufficiency Estimates by Planning Area	138 138 139 139 140 140
9.1 9.2 9.3 9.4 9.5 9.6 10.	Commissioning Early Years Education and Childcare Legislative Context and Free Entitlements Early Education and Childcare Provision in Kent Childcare Sufficiency Assessment Sufficiency of Childcare Places for Children Aged 0-4 Years Old Sufficiency Estimates by Planning Area Future Planning	138 138 139 139 140 140 142
9.1 9.2 9.3 9.4 9.5 9.6 10.1 10.2	Commissioning Early Years Education and Childcare Legislative Context and Free Entitlements Early Education and Childcare Provision in Kent Childcare Sufficiency Assessment Sufficiency of Childcare Places for Children Aged 0-4 Years Old Sufficiency Estimates by Planning Area Future Planning Post-16 Education and Training in Kent Duties to Provide for Post-16 Students 16-19 Review	138 138 139 139 140 140 142 142
9.1 9.2 9.3 9.4 9.5 9.6 10.1 10.2	Commissioning Early Years Education and Childcare Legislative Context and Free Entitlements Early Education and Childcare Provision in Kent Childcare Sufficiency Assessment Sufficiency of Childcare Places for Children Aged 0-4 Years Old Sufficiency Estimates by Planning Area Future Planning. Post-16 Education and Training in Kent Duties to Provide for Post-16 Students	138 138 139 139 140 140 142 142
9.1 9.2 9.3 9.4 9.5 9.6 10.1 10.2 10.3	Commissioning Early Years Education and Childcare Legislative Context and Free Entitlements Early Education and Childcare Provision in Kent Childcare Sufficiency Assessment Sufficiency of Childcare Places for Children Aged 0-4 Years Old Sufficiency Estimates by Planning Area Future Planning Post-16 Education and Training in Kent Duties to Provide for Post-16 Students 16-19 Review	138 138 139 139 140 140 142 142 142
9.1 9.2 9.3 9.4 9.5 9.6 10.1 10.2 10.3 10.4 10.5	Commissioning Early Years Education and Childcare Legislative Context and Free Entitlements Early Education and Childcare Provision in Kent Childcare Sufficiency Assessment Sufficiency of Childcare Places for Children Aged 0-4 Years Old Sufficiency Estimates by Planning Area Future Planning Post-16 Education and Training in Kent Duties to Provide for Post-16 Students 16-19 Review Kent's Key Priorities for the Next Four Years Expected Changes to the Post-16 Landscape, in the Next Year DfE Review of Post-16 Qualifications at Level 3 and Below	138 138 139 139 140 140 142 142 143 143
9.1 9.2 9.3 9.4 9.5 9.6 10.1 10.2 10.3 10.4 10.5 10.6	Commissioning Early Years Education and Childcare Legislative Context and Free Entitlements Early Education and Childcare Provision in Kent Childcare Sufficiency Assessment Sufficiency of Childcare Places for Children Aged 0-4 Years Old Sufficiency Estimates by Planning Area Future Planning Post-16 Education and Training in Kent Duties to Provide for Post-16 Students 16-19 Review Kent's Key Priorities for the Next Four Years Expected Changes to the Post-16 Landscape, in the Next Year DfE Review of Post-16 Qualifications at Level 3 and Below Provision Outside Schools and Colleges	138 138 139 139 140 140 142 142 143 143 143
9.1 9.2 9.3 9.4 9.5 9.6 10.1 10.2 10.3 10.4 10.5 10.6	Commissioning Early Years Education and Childcare Legislative Context and Free Entitlements Early Education and Childcare Provision in Kent Childcare Sufficiency Assessment Sufficiency of Childcare Places for Children Aged 0-4 Years Old Sufficiency Estimates by Planning Area Future Planning Post-16 Education and Training in Kent Duties to Provide for Post-16 Students 16-19 Review Kent's Key Priorities for the Next Four Years Expected Changes to the Post-16 Landscape, in the Next Year DfE Review of Post-16 Qualifications at Level 3 and Below	138 138 139 139 140 140 142 142 143 143 143
9. 9.1 9.2 9.3 9.4 9.5 9.6 10.1 10.2 10.3 10.4 10.5 10.6 10.7 10.8	Commissioning Early Years Education and Childcare Legislative Context and Free Entitlements Early Education and Childcare Provision in Kent Childcare Sufficiency Assessment Sufficiency of Childcare Places for Children Aged 0-4 Years Old Sufficiency Estimates by Planning Area Future Planning Post-16 Education and Training in Kent Duties to Provide for Post-16 Students 16-19 Review Kent's Key Priorities for the Next Four Years Expected Changes to the Post-16 Landscape, in the Next Year DfE Review of Post-16 Qualifications at Level 3 and Below Provision Outside Schools and Colleges Capital Funding District and Area Analysis	138 138 139 139 140 140 142 143 143 143 144 145 145
9. 9.1 9.2 9.3 9.4 9.5 9.6 10.1 10.2 10.3 10.4 10.5 10.6 10.7 10.8	Commissioning Early Years Education and Childcare Legislative Context and Free Entitlements Early Education and Childcare Provision in Kent Childcare Sufficiency Assessment Sufficiency of Childcare Places for Children Aged 0-4 Years Old Sufficiency Estimates by Planning Area Future Planning Post-16 Education and Training in Kent Duties to Provide for Post-16 Students 16-19 Review Kent's Key Priorities for the Next Four Years Expected Changes to the Post-16 Landscape, in the Next Year DfE Review of Post-16 Qualifications at Level 3 and Below Provision Outside Schools and Colleges Capital Funding	138 138 139 139 140 140 142 143 143 143 144 145 145
9. 9.1 9.2 9.3 9.4 9.5 9.6 10.1 10.2 10.3 10.4 10.5 10.6 10.7 10.8 10.9	Commissioning Early Years Education and Childcare Legislative Context and Free Entitlements Early Education and Childcare Provision in Kent Childcare Sufficiency Assessment Sufficiency of Childcare Places for Children Aged 0-4 Years Old Sufficiency Estimates by Planning Area Future Planning Post-16 Education and Training in Kent Duties to Provide for Post-16 Students 16-19 Review Kent's Key Priorities for the Next Four Years Expected Changes to the Post-16 Landscape, in the Next Year DfE Review of Post-16 Qualifications at Level 3 and Below Provision Outside Schools and Colleges Capital Funding District and Area Analysis	138 138 139 139 140 140 142 143 143 143 144 145 145 146
9. 9.1 9.2 9.3 9.4 9.5 9.6 10.1 10.2 10.3 10.4 10.5 10.6 10.7 10.8 10.9 11.	Commissioning Early Years Education and Childcare Legislative Context and Free Entitlements Early Education and Childcare Provision in Kent Childcare Sufficiency Assessment Sufficiency of Childcare Places for Children Aged 0-4 Years Old Sufficiency Estimates by Planning Area Future Planning Post-16 Education and Training in Kent Duties to Provide for Post-16 Students 16-19 Review Kent's Key Priorities for the Next Four Years Expected Changes to the Post-16 Landscape, in the Next Year DfE Review of Post-16 Qualifications at Level 3 and Below Provision Outside Schools and Colleges Capital Funding District and Area Analysis Summary of priorities:	138 138 139 139 140 140 142 142 143 143 143 144 145 145 146 147



1. Contact Details

The responsibility for the commissioning, planning and delivery of new school places in Kent is vested in the Director of Education, and the team of four Area Education Officers whose contact details are given below.

Christine McInnes
Director of Education
Sessions House, County Hall, Maidstone ME14 1XQ

Tel: 03000 418913

EAST KENT

Marisa White

Area Education Officer

Canterbury, Swale and Thanet

Brook House, Reeves Way, Whitstable CT5 3SS

Tel: 03000 418794

Lorraine Medwin

Area Schools Organisation Officer

Tel: 03000 422660

SOUTH KENT

David Adams

Area Education Officer

Ashford, Dover and Folkestone and Hythe

Kroner House, Eurogate Business Park, Ashford TN24 8XU

Tel: 03000 414989

Lee Round

Area Schools Organisation Officer

Tel: 03000 412309

NORTH KENT

Ian Watts

Area Education Officer

Dartford, Gravesham and Sevenoaks

Worrall House, 30 Kings Hill Avenue, Kings Hill

ME19 4AE

Tel: 03000 414302

David Hart

Area Schools Organisation Officer

Tel: 03000 410195

WEST KENT

Nick Abrahams

Area Education Officer

Maidstone, Tonbridge and Malling and

Tunbridge Wells

Sessions House, County Hall, Maidstone

ME14 1XQ

Tel: 03000 410058

Paul Wilson

Area Schools Organisation Officer

Tel: 03000 415650

2. Foreword

Welcome to the County Council's Commissioning Plan for Education Provision in Kent 2023-27 (KCP). This is the latest version of our five-year rolling Plan which we update annually. It sets out our future plans as Strategic Commissioner of education provision across all types and phases of education in Kent.

This Plan builds on the positive achievements of the last few years. We have continued to commission new primary, secondary and special provision to ensure we fulfil our statutory responsibility of ensuring a school place is available for every child, but also our non-statutory commitment to facilitate parental choice. This is not without its challenges, particularly in this period when we continue to see rolls rise in the secondary sector, primary rolls fall in some areas and the demand for specialist places increase.

For September 2023 we are pleased to report that we delivered the following commissioned provision:

- 1 FE permanent primary school places and 36 temporary Year R places.
- 9 FE permanent secondary school places and 285 temporary Year 7 places.
- 24 places in special schools or specialist resource provisions.

We could not have achieved this without the support of Headteachers, Governors and Academy Trusts who have helped us to ensure there are sufficient school places while at the same time leading their schools through the wide-ranging challenges brought about by the Covid-19 pandemic.

We forecast that between the 2021-22 and 2026-27 academic years total primary school rolls will rise by 977 pupils and secondary rolls will increase by 7,268 pupils, the profile of change in school rolls will vary across the county with some local areas requiring additional places to meet demand. As new homes are built, and the overall Kent population increases accordingly, further pressures will likely be felt. To meet need in specific localities, and to reflect housing development, for the academic years 2023-24 to 2026-27, 13.6FE of primary provision and 176 temporary Year R places will be needed and 32FE of secondary provision and 600 temporary Year 7 places.

As in previous years, we continue to see a significant increase in the number of pupils requiring a specialist place to meet their educational needs. We will address the need for high quality SEN provision within the context of the recommendations made in the OFSTED and the Care Quality Commission (CQC) SEND Inspection in 2019. Between the academic years 2023-24 to 2026-27 we currently intend to commission 854 additional specialist places.

Since March 2020 the Covid-19 pandemic has had a huge impact on all schools, children and young people; over the last two years the nature of the impact has changed, but the challenges have been wide reaching and remain significant. We continued to ensure sufficient supply of school places through the periods of lockdown and will continue to do so as prices of construction material and other goods continue to rise; however, without additional funding these extra costs may influence the decision-making process around the location and timing of new education provision.

Rory Love - Cabinet Member for Education and Skills

3. Executive Summary

3.1 Purpose

The County Council is the Strategic Commissioner of Education Provision in Kent. This Commissioning Plan sets out how we will carry out our responsibility for ensuring there are sufficient high quality places, in the right places for all learners, while at the same time fulfilling our other responsibilities to raise education standards and promote parental preference. The Plan details the expected future need for education provision, thereby enabling parents and education providers to put forward proposals as to how these needs might best be met.

This Plan reflects the dynamic and ongoing process of ensuring there are sufficient places for Kent children in schools, and other provisions. It is subject to regular discussion and consultation with schools, district/borough councils, KCC (Kent County Council) Elected Members, the diocesan authorities, and others. The content of this Plan reflects those discussions and consultations.

3.2 The Kent Context

Kent is a diverse County. It is largely rural with a collection of small towns. Economically our communities differ, with economic advantage generally in the West, and disadvantage concentrated in our coastal communities in the South and East. Early Years education and childcare are predominantly provided by the private and voluntary sectors. Our schools are a mix of maintained and academies and include infant, junior, primary, grammar, wide ability comprehensive, all-through, single sex and faith based. Post-16 opportunities are available through schools, colleges and private training organisations.

3.3 What We Are Seeking to Achieve

Our vision is that every child and young person should go to a good or outstanding early years setting and school, have access to the best teaching, and benefit from schools and other providers working in partnership with each other to share the best practice as they continue to improve. Commissioning education provision from good or better providers can assist in securing this vision. To address the commissioning needs outlined in this Plan we welcome proposals from existing schools, trusts, the three dioceses and new providers; those proposals should be aligned to the commission requirements set out in the Plan.

3.4 Principles and Guidelines

The role of the Local Authority is set within a legal framework of statutory duties which are set out in the relevant sections of the Plan. We also have a set of principles and planning guidelines to help us in our role as the Commissioner of Education Provision (Section 5). It is important that the Local Authority is transparent and clear when making commissioning decisions or assessing the relative merits of any proposals it might receive.

3.5 Kent's Demographic Trends

Information from the Office for National Statistics shows that in 2005 there were 15,613 live births in Kent (excluding Medway). The number of births rose each year up to 2012 when there was a baby boom of 18,147 children. Since this time, birth numbers have fallen to 16,537 in 2019. KCC will continue to monitor this data and forecast its impact over time.

As we have forecast for a number of years the increased number of births until 2012, which required us to add significant primary school places, this is now being felt in the secondary sector. Between the 2020-21 and 2025-26 academic years we forecast the secondary school



age population resident in Kent will rise by 7,567 pupils. The primary age population is forecast to fall during the same period.

The number of children on the rolls of Kent schools is driven by the size of the school-aged population in the county but is also influenced by the number of children resident outside of Kent on the rolls of the county's schools, the take-up of state funded school places and other factors such as the pace and type of new housing. Due to this a change in the overall school-aged population in the county does not on its own necessarily translate into the same change in the number of children on the rolls of schools in Kent. Additionally, changes in the overall school age population at County or district level do not necessarily mirror changes in population at smaller geographic levels, such as planning groups; these are explored in Section 7.

3.6 Capital Funding

The pressure on the County's Capital Budget continues, particularly as demand for secondary places and for specialist places grows. The cost of delivering school places is currently met from Basic Need grant from the Government, prudential borrowing by the County Council, Section 106 property developer contributions and the Community Infrastructure Levy (CIL). Government funding for 'Basic Need' is allocated on a formula based upon information provided by local authorities concerning forecast numbers of pupils and school capacity.

The Department for Education's (DfE) Free Schools Programme is another way to deliver some of the school provision Kent needs. We have encouraged promoters to submit bids to Waves 13 and 14, with some success, but this programme is not a significant contributor to places overall and does have financial risks.

KCC also secures developer contributions to the capital programme. The budget gap between what is needed for KCC to meet its statutory duties as school place commissioner and what is available is significant. All avenues are being explored to reduce the risks, but inevitably difficult decisions will have to be made to prioritise KCC's investment of the capital budget. The cost of construction has risen considerably since 2020 and is likely to continue during the Plan period. We will continue to manage and mitigate this as far as we are able to, however, pressure from inflation may become a constraint to our commissioning strategy.

3.7 Kent's Forward Plan – Commissioning Summary

Detailed analysis, at district level, of the future need for primary and secondary school places is contained in Section 7 of this Plan. Figures 3.1 and 3.2 provide a summary of the need for additional places, both permanent and temporary, identified within the Commissioning Plan:

Figure 3.1 Summary of the commissioning proposals for primary schools by district/borough

District	by 2023-24	by 2024-25	by 2025-26	by 2026-27	Between 2027-30	Post 2031
Ashford			0.3FE	2FE	2FE	2FE
Canterbury		1.5FE			3FE	
Dartford	1FE	1FE			5FE	
Dover				1FE	1.3FE	2FE
Folkestone and Hythe						2FE
Gravesham		0.3FE		1FE		
Maidstone	Up to 6 Year R temp place	Up to 70 Year R temp place	1FE Up to 70 Year R temp place	2FE	2FE	
Sevenoaks						
Swale			1FE	0.5FE	5FE	
Thanet					4FE	
Tonbridge and Malling	Up to 30 Year R temp place					
Tunbridge Wells			1FE			
Totals	1FE 36 Year R temp places	2.8FE 70 Year R temp places	3.3FE 70 Year R temp places	6.5FE	21.3FE	6FE

Total of 41.9FE of additional provision across the forecast period and up to 176 temporary Year R places

Figure 11.2: Summary of the commissioning proposals for secondary schools by planning group

Non-Selective Planning Group	by 2023-24	by 2024-25	by 2025-26	by 2026-27	Between 2027-30	Post 2031
Ashford North	4FE	2FE				2FE
ASTIIOTO NOTUI	Up to 90 Year 7 temp places					ZFE
Canterbury Coastal					1.5FE	
Dartford and Swanley		4FE		4FE		
Dover					2FE	
Faversham		1FE			1FE	
Gravesham and Longfield	1FE	2FE			2FE	
Maidstone District	Up to 90 Year 7 temp places	Up to 90 Year 7 temp places	3FE		6FE	
Sevenoaks and Borough Green	2FE	Up to 30 Year 7 temp places		Up to 30 Year 7 temp places	Up to 30 Year 7 temp places	
Sittingbourne	Up to 75 Year 7 temp places	Up to 30 Year 7 temp places	Up to 30 Year 7 temp places		6FE	
Selective Planning Group	by 2023-24	by 2024-25	by 2025-26	by 2026-27	Between 2027-30	Post 2031
Canterbury and Faversham	Up to 15 Year 7 temp places	Up to 15 Year 7 temp places		Up to 15 Year 7 temp places	1FE	
Maidstone and Malling				1FE		
North West Kent				6FE		
Sittingbourne and Sheppey	2FE					
Thanet	15 Year 7 temp places	15 Year 7 temp places	15 Year 7 temp places	15 Year 7 temp places		
West Kent				Up to 30 Year 7 temp places		
Total secondary commissioning	9FE 285 Year 7 temp places	9FE 180 Year 7 temp places	3FE 45 Year 7 temp places	11FE 90 Year 7 temp places	18.5FE 30 Year 7 temp places	2FE

Total of 52.5FE across the forecast period and 630 temporary Year 7 places

Figure 11.3: Summary of commissioning intentions for specialist provision

District	by 2023-24	by 2024-25	by 2025-26	by 2026-27
Ashford				
Canterbury	9 places			120 places
Dartford			40 places	
Dover				
Folkestone and Hythe				
Gravesham	15 places			
Maidstone				
Sevenoaks			250 places	
Swale		120 places	200 places	
Thanet				
Tonbridge and Malling		50 places		
Tunbridge Wells		50 places		
Totals	24 places	220 places	490 places	120 places

A total of 854 permanent places across the planned period



3.8 **Special Educational Needs**

The LA is responsible for issuing and maintaining Education Health and Care Plans (EHCPs) for children and young people between the ages of 0-25 years. As of January 2022, this totalled 17,733 children and young people with an EHCP. This is an increase of 2,452 since January 2021, an increase of 16% compared to 9.9% in England. In Kent 33.5% (31.1% in 2021) are educated in mainstream (including SRPs), whilst the England figure is 40.5.%. In Kent 39.7% of children and young people with EHCPs are educated in a special school compared to 34.8% nationally.

To ensure the LA is able to provide sustainable high quality provision, the system needs to be realigned and the proportion of children and young people catered for within each provision type brought in line with national figures, so that specialist places are for only those children and young people with the most complex needs. A significant change programme is ongoing to improve mainstream school SEND inclusion capacity so staff are skilled, confident and able to educate and support more children with EHCPs.

To meet the need for specialist places across Kent, including meeting the needs in areas of population growth, a mixture of new special schools, expansions of existing schools and the establishment of satellites and SRPs will be commissioned across Kent. This plan will only reflect a proportion of our commissioning intentions at this stage as the full plan will need to be informed by the review of our continuum of SEND provision, reporting in the first half of 2023.

3.9 Early Education and Childcare

Early Education and Childcare in Kent is available through a large, diverse and constantly shifting market of maintained, private, voluntary, independent and school-run providers, childminders and academies, all of which operate as individual businesses and are therefore subject to market forces.

Across the whole county, there are sufficient childcare places for 0-4 year olds. It is notable that there is a surplus of places in Gravesham (at this point last year there was a deficit of 229) for the first time since the requirement of LAs to report on childcare sufficiency was introduced in 2006. We consider this to be partly attributable to ongoing work over the years to encourage primary schools to lower their age range where appropriate to admit nursery aged children.

However, in Dover for the first time, the modelled demand was greater than the supply of places for the summer term in the 2021/2022 academic year. There is estimated to be a small deficit of 89 places in this district. A careful watch will be kept on this. All other districts have a surplus of places, with Tunbridge Wells and Dartford reporting a particularly significant surplus. Local intelligence is used alongside the data to assess if the indicative deficits of places are experienced 'on the ground.' For example, the large surplus of places in Dartford must be viewed in the context of the significant ongoing growth in the housing market and that children outside of Kent's geographical borders access childcare in this district.

3.10 Post-16 Education and Training in Kent

KCC has now completed the 16-19 review and the report, Pathways for all, was launched on 28 April 2022. The overall aim of the review was to improve the options and life chances of Kent's young people by enhancing the education, skills, and training opportunities available to them. To achieve this, it sought to develop a deeper and shared understanding of the issues facing both young people and providers.

KCC recognises increasing participation can only be achieved through strategic partnerships between 14-19 providers to maximise opportunities and outcomes, increase capacity, and develop appropriate high-quality learning pathways. This is a key recommendation of the 16-19



review and work has begun to set up a strategic board to facilitate this. Vulnerable learners, particularly those who do not have Mathematics and/or English GCSEs should have opportunities to engage in personalised pathways which lead to sustained employment. The low level and flexible learning offer have contracted dramatically across the whole County and a proactive approach is necessary to meet this need.

There has been an increase in the amount of provision available this year due to a final round of European Social Fund becoming available after lobbying of the DfE. However, this ends in March 2023 after which we will have to find another solution. The Shared Prosperity Fund, the government's replacement of ESF has been devolved to district rather than county level and skills will not be prioritised in this until 2024.

The results of DfE consultation on Level 3 qualifications has now been published; the main recommendation is that in future there should be two main pathways of study for 16-19 year olds, T levels and A levels. Other qualifications, including applied generals such as BTECs, will be defunded in stages from 2024 (Delayed from 2023 due to Covid), unless there is no overlap with a T level or A level. There is a recognition that some areas are not well served by A levels or T levels and there will be a process to develop new qualifications to meet that gap for delivery from 2025 onwards. The planned creation of this binary system, particularly as the implementation of T-levels, is untested and employer support for the workplace element has not been secured, has raised significant concerns across the sector and lobbying of government is taking place.

4. What We Are Seeking to Achieve

The Children, Young People and Education Directorate has a clear Mission Statement. This being as follows:

Our aim: Making Kent a county that works for all children.

Our vision: All Kent children feel safe, secure, loved, fulfilled, happy and optimistic.

We will do this by:

- Joining up services to support families at the right time and in the right place:
- Securing the best childcare, education and training opportunities;
- Being the best Corporate Parent we can be;
- Developing a culture of high aspiration and empathy for children and their families;
- Valuing children and young people's voices and listening to them.

The Commissioning Plan for Education Provision in Kent aims to support the Mission statement through 'securing the best childcare, education and training opportunities.'

Our Principles and Planning Guidelines (Section 6) underpin our commissioning decisions. This is further supported by a suite of key strategies including, but not limited to:

- Early Years and Childcare Strategy 2020-23
- Kent Strategy for SEND 2021-2024

To this extent we aim to:

- Ensure sufficient good or better school places for all children and young people in Kent.
- Implement the Early Years and Childcare Strategy 2020-23 to ensure we: develop a more integrated approach to early years and childcare provision and services; ensure better continuity of provision and services across the 0-5 year old age range; ensure an increasing number of children are school ready at the end of the Early Years Foundation Stage and mitigate the effect of poverty, inequality and disadvantage through the provision of high quality early education and childcare, including support for parents and carers and narrowing early development achievement gaps.
- Commission more high-quality specialist provision and support for pupils with Autistic Spectrum Disorder, Speech, Language and Communication Needs and Social, Emotional and Mental Health needs in mainstream and special schools.
- Work with schools, colleges, employers and training organisations to deliver the 14-24 Strategy for Learning, Employment and Skills to ensure the post-16 offer meets the requirements of increasing participation and offers a wide range of options which lead to progressive routes towards sustainable further or higher learning, employment with training or employment.



5. Principles and Planning Guidelines

In the national policy context, the Local Authority is the Commissioner of Education Provision and providers come from the private, voluntary, charitable and maintained sectors. The role of the Local Authority is set within a legal framework of statutory duties; the duties for each phase or type of education in Kent are shown under the relevant section in this Plan. Within this framework, the Local Authority continues to be the major provider of education by maintaining most Kent schools and it also fulfils the function of "provider of last resort" to ensure new provision is made when no other acceptable new provider comes forward.

Education in Kent is divided into three phases, although there is some overlap between these. These three phases are:

- Early Years: primarily delivered by private, voluntary and independent pre-school providers, accredited child-minders, and schools with maintained nursery classes.
- 4-16 years: "compulsory school age" during which schools are the main providers.
- Post-16: colleges and schools both offer substantial provision, with colleges as the sole provider for young people aged 19-25 years.

The Local Authority also has specific duties in relation to provision for pupils with Special Educational Needs, pupils excluded from school or pupils unable to attend school due to ill health.

5.1 Principles and Guidelines

It is important that the Local Authority is open and transparent in its role as the Strategic Commissioner of Education. To help guide us in this role we abide by clear principles and consider school organisation proposals against our planning guidelines. We stress that planning guidelines are not absolutes, but a starting point for the consideration of proposals.

5.2 Over-Arching Principles

- We will always put the needs of the learners first.
- Every child should have access to a local, good or outstanding school, which is appropriate to their needs.
- All education provision in Kent should be financially efficient and viable.
- We will aim to meet the needs and aspirations of parents and the local community.
- We will promote parental preference.
- We recognise perceptions may differ as to benefits and detrimental impacts of proposals.
 We aim to ensure our consultation processes capture the voice of all communities. To be supported proposals must demonstrate overall benefit to the community.
- The needs of Children in Care and those with SEN and disabilities will be given priority in any commissioning decision.
- We will also give priority to organisational changes that create environments better able to meet the needs of other vulnerable children, including those from minority ethnic communities and/or from low income families.
- We will make the most efficient use of resources.
- Any educational provision facing difficulties will be supported and challenged to recover in an efficient and timely manner. Where sufficient progress is not so achieved, we will seek to commission alternative provision or another provider.
- If a provision is considered or found to be inadequate by Ofsted, we will seek to commission alternative provision where we and the local community believe this to be the quickest route to provide high quality provision.



- In areas of housing growth, we will actively seek developer contributions to fund or part fund new and additional school provision.
- In areas of high surplus capacity, we will take action to reduce such surplus.¹

5.3 Planning Guidelines – Primary

- The curriculum is generally delivered in Key Stage specific classes. Therefore, for curriculum viability primary schools should be able to operate at least four classes.
- We will actively consider federation opportunities for small primary schools.
- Where possible, planned Published Admission Numbers (PANs) will be multiples of 30, but where this is not possible multiples of 15 are used.
- We believe all-through primary schools deliver better continuity of learning as the model for primary phase education in Kent. When the opportunity arises, we will either amalgamate separate infant and junior schools into a single primary school or federate the schools. However, we will have regard to existing local arrangements and seek to avoid leaving existing schools without links on which they have previously depended.
- At present primary school provision is co-educational, and we anticipate that future arrangements will conform to this pattern.
- Over time we have concluded that a minimum of 2FE provision (420 places) is preferred in terms of the efficient deployment of resources.

5.4 Planning Guidelines – Secondary

- All schools must be able to offer a broad and balanced curriculum and progression pathways for 14-19 year olds either alone, or via robust partnership arrangements.
- PANs for secondary schools will not normally be less than 120 or greater than 360. PANs for secondary schools will normally be multiples of 30.
- Over time we have concluded that the ideal size for the efficient deployment of resources is between 6FE and 8FE.
- Proposals for additional secondary places need to demonstrate a balance between selective and non-selective school places.
- We will encourage the formation of all-aged schools (primary through to secondary), if this is in the interests of the local community.

5.5 Planning Guidelines - Special Educational Needs

- We aim, over time, to build capacity in mainstream schools by broadening the skills and special arrangements that can be made within this sector to ensure compliance with the relevant duties under SEN and disability legislation.
- For children and young people who mainstream provision is not appropriate, we seek to make provision through Kent special schools. For young people aged 16-19 years provision may be at school or college. For young people who are aged 19-25 years provision is likely to be college based.
- We recognise the need for children and young people to live within their local community
 where possible and we seek to provide them with day places unless residential provision
 is needed for care or health reasons. In such cases agreement to joint placement and
 support will be sought from the relevant KCC teams or the Health Service.
- We aim to reduce the need for children to be transported to schools far away from their local communities.

¹ Actions might include re-classifying accommodation, removing temporary or unsuitable accommodation, leasing spaces to other users and promoting closures or amalgamations. We recognise that, increasingly, providers will be responsible for making such decisions about the use of their buildings, but we believe we all recognise the economic imperatives for such actions.



5.6 Planning Guidelines - Expansion of Popular Schools and New Provision

- We support diversity in the range of education provision available to children and young people. We recognise that new providers are entering the market, and that parents and communities are able to make free school applications.
- We also recognise that popular schools may wish to expand or be under pressure from the local community to do so.
- As the Strategic Commissioner of Education Provision, we welcome proposals from existing schools and new providers that address the needs identified in this Plan. This includes new provision to meet increased demand and new provision to address concerns about quality.
- In order for us to support any such proposal they must meet an identified need and should adhere to the planning principles and guidelines set out above.

5.7 Small Schools

KCC defines small schools as 'those schools with fewer than 150 pupils on roll and/or a measured capacity of less than 150 places'. We have over 100 primary schools that fit this criterion.

We value the work of our small schools and appreciate the challenges faced. We continue to work with partners to ensure small schools have the resilience to deal with the challenges they face in terms of leadership and management, teaching and learning and governance and finance so that they can enable their pupils to grow up, learn, develop and achieve and continue to play a valued role in their communities.

KCC and its partners, in particular the dioceses, will ensure that:

- Support is given to small schools seeking to collaborate, federate or join appropriate multiacademy trusts.
- They will work closely together to ensure that the distinctive character and ethos of small Church of England schools are protected and maintained in future collaborative arrangements.



6. Capital Funding

6.1 Introduction

The Local Authority as Strategic Commissioner of Education Provision has a key role in securing funding to provide sufficient education provision in the County, particularly in schools.

The cost of providing additional school places is met from Government Basic Need Grant, prudential borrowing by KCC and developer contributions. It continues to be clear through the County Council's Medium-Term Financial Plan that KCC is not in a position to undertake prudential borrowing to support new provision. To do so would place undue pressure on the revenue budget at what is already challenging times for the Authority. The prospect of having to meet the growth in demand for places through additional borrowing confronts the County Council with a dilemma between delivering its statutory duty on school places and maintaining its financial soundness. Members and officers continue to lobby Ministers and officials within the DfE over this critical issue. Delivery of the additional school places needed in the County will rely more than ever on an appropriate level of funding from Government and securing the maximum possible contribution from housing developers.

6.2 Basic Need

Basic Need funding is allocated by Government on the basis of a comparison of school capacity (not pupil admission numbers) against forecast mainstream pupil numbers from reception year to year 11 uplifted to provide a 2 per cent operating margin. Where capacity is lower than forecasts, the DfE provides funding towards the gap.

The allocations for the 2023-24 financial year are based upon the projected need for new places by September 2024 (the start of academic year 2024/25); Kent has been allocated £42.7m. The 'lumpy' nature of establishing new school provision means that the County Council incurs the majority of the capital costs at the outset of mitigating a forecast place deficit, e.g. expanding a school by a whole FE; whereas the Basic Need formula does not account for this and provides the Council with funding for places in an incremental way over a longer period of time.

6.3 Free Schools Programme

One funding option which can assist with or overcome the challenges of forward funding new schools is the Free Schools programme. We encouraged promoters to submit bids to Waves 13 and 14, with some success. However, as the free school programme has become more restrictive, being targeted to certain geographical areas of the Country in relation to mainstream schools, and of limited number for special schools and alternative provisions, it will not be the answer to all our needs. Additionally, it is not risk free for the Local Authority. Delays in delivery can require the Authority to put in place temporary provision with the resultant unplanned expense.

6.4 **Developer Contributions**

Each of the 12 districts in Kent are planning significant housing growth, it is essential that this growth is supported by sufficient education provision that is well integrated within the areas of growth and established at the right time. The cost of providing school places in response to housing growth is significant, the County Council seeks developer contributions towards mitigating this cost. Developer contributions for education are secured either through Section 106 (s106) agreements or through the Community Infrastructure Levy (CIL).

S106 agreements are secured from housing developers at the time that planning permission is granted, they are intended to ensure development proposals are acceptable in planning terms.



When securing a s106 agreement KCC will outline the additional impact the development would have on local schools, where we would need to add additional provision in response and the cost of doing so. Whilst district authorities, as the relevant Local Planning Authority, are the decision maker on whether contributions towards education provision should be made or not, once a s106 agreement is in place the housing developer becomes legally obligated to pay KCC contributions at specified points. We will continue to seek developer contributions at every opportunity allowed through legislation and apply funding secured to the most appropriate project in order to mitigate development. Where additional secondary school places are required in order to mitigate development we will seek to secure funding towards both selective and non selective places on the basis of 25% of the additional demand being within the selective sector; this will not preclude future residents of the development being able to apply for and access a school place in the same way as all other residents in Kent and does not impact the commissioning approach in an area which is based on the forecast need.

Five districts in Kent have adopted a CIL, which has largely replaced s106 agreements in those areas. The levy is a tariff-based system where developers are charged a set rate per square metre of development. There is no direct link between the development's impact on local infrastructure and the amount it pays. All CIL funding is paid to the relevant district or borough, which then determines how it will be spent once it is received; there is no funding ring-fenced for education provision and KCC will usually be required to 'bid' to the Borough for a share of the funding. This provides KCC with no security that development charged under CIL will contribute to the cost of new school provision at the time planning permission is granted. Under CIL the amounts collected for community infrastructure are typically lower than could be secured through S106 and the spending of CIL is entirely at the discretion of the District Authority and not KCC, which places the County Council at significant risk moving forward.

The reality is that in two-tier areas such as Kent, where education and planning responsibilities are not held within the same local authority, s106 agreements are the most effective mechanism for securing developer contributions for education, however an increasing number of District Authorities have adopted CIL; whilst s106 can continue to be used on the largest of developments in those areas, KCC's ability to secure contributions directly from developers to fund additional school places is diminishing. The County Council will continue to seek to contribute to national policy by presenting the case for reforms to the planning system to ensure capital funding is secured towards new school places at the point that planning permissions are issued.

6.5 Value for Money

In drawing up options for providing additional places, in addition to the Principles and Planning Guidelines set out in Section 5, the Local Authority consider a range of practical issues, such as:

- The condition and suitability of existing premises.
- The ability to expand or alter the premises (including arrangements whilst works progress).
- The works required to expand or alter the premises.
- The estimated capital costs.
- The size and topography of the site.
- Environmental considerations.
- Future proofing.
- Road access to the site, including transport and safety issues.

Kent is committed to securing value for money when providing additional school accommodation, in line with the DfE's baseline designs, and output performance specification.



The construction method for new accommodation will be that which is the most appropriate to meet the needs of provision, e.g. temporary or permanent provision and that which represents good value for money.

One of the key benchmarks against which we will be monitoring all Basic Need projects is the 'cost per pupil'. This benchmark divides the construction cost of the project by the number of pupils that the facility will accommodate to provide a project cost per pupil.

KCC commissioned consultancy AECOM to analyse costs of the KCC school construction programme and to benchmark against other Local Authority and DfE schemes. This report provides high level findings of a comparison between KCC costs and the National Schools Delivery Cost Benchmark database. KCC's average historic cost of delivering additional places in the primary phase is below national average; in the secondary phase it is above. These represent historic average costs (at Q4 2020 prices) and will increase with inflation in line with the cost of construction over time. The findings are below:

Figure 6.1: Average costs - National and Kent

Education Phase	Туре	National School Delivery Average Costs	KCC Average Costs
Drimon	Expansion	£17,470	£17,441
Primary	New Build	£25,285	£22,817
C	Expansion	£20,026	£24,040
Secondary	New Build	£22,127	£25,204

7. Commissioning Statutory School Provision

7.1 Duties to Provide for Ages 4-16 Years

The law requires local authorities to make provision for the education of children from the September following their fourth birthday to the end of the academic year in which their sixteenth birthday falls. Most Kent parents choose to send their children to Kent schools. Some parents choose to educate their children independently, either at independent schools or otherwise than at school (i.e. at home); others will send their children to maintained schools outside Kent (Kent maintained schools also admit some children from other areas). Kent will offer a school place to any resident child aged between 4-16 years.

A minority of young people aged 14-16 years are offered college placements or alternative curriculum provision, usually through school links. Some children are educated in special schools or non-school forms of special education provision because of their special educational needs.

The local authority has a statutory duty to provide full time education for pupils "not in education by reason of illness, exclusion or otherwise" which is appropriate to individual pupil needs. This duty is discharged through pupil referral units, alternative provision commissioned by secondary schools and the Health Needs Education Service.

7.2 Kent-Wide Summary

Detail on the requirement for additional school places is contained in the district/borough commentaries which follow. For 2023-24 and 2024-25 many projects are already in progress. For later years, the need for expansion in planning groups has been noted, but specific schools may not have been identified. For projects beyond 2024 the commissioning proposals may be dependent on the pace of planned housing development being realised. A Countywide summary of the proposals for primary, secondary and SEN school places in each district/borough are set out in Section 3.7.

Figure 7.1 shows the Kent birth rate and the number of recorded births as published by the Office of National Statistics (ONS). Births recorded by the ONS provide a consistent way of measuring and demonstrating changes in births over the last 30 years; it should be noted that the quantum of school places needed is not solely driven by the number of births and our forecasting takes into account those children resident in the county that were born elsewhere, and the forecast inward migration led by housing growth and other factors. Overall, Kent birth figures indicate a significant fall in the number of births since 2017 but show a slight upturn in 2021.

18,500 67.0 18.000 65.0 Sirth rate (births/1,000 women aged 15-44) 17,500 17.000 63.0 ري 16,500 الله 16,500 16,000 59.0 15,500 15,000 57.0 14,500 14,000 55.0 ■Births — Birth rate

Figure 7.1: Kent births and birth rates 1990-2021

*Source: Office for National Statistics, 2021

Figure 7.2 sets out the long-term population forecasts as generated by Kent Analytics. These represent a resident-based forecast of the number of children projected to reside in each district in the relevant periods, incorporating each district's adopted housing plans. These long-term forecasts provide strategic context to the Plan and forecast beyond the period that the more detailed school-based forecasts (included in each District section of this document) can offer.

At a County level, these forecasts suggest that the number of primary aged children will decrease by 2,557 pupils by 2031 but increase in the longer term, by 2036 the primary aged population will have increased by 2750 pupils over 2021. The number of secondary aged young people is forecast to rise by around 7,000 over the next five years, but will then decrease to circa 3,000 more young people by 2036-37 compared with 2021.

There are distinct differences in the population forecasts between the district/boroughs which need to be considered when making commissioning decisions. For example, both the primary and secondary aged child population in Ashford and Dartford Boroughs is expected to rise while in Dover the primary aged population is expected to fall throughout the period.

Figure 7.2: Long term population projections by district (KCC Business Intelligence)

	Prima	ry Children	Aged 4-11	Years	Seconda	Secondary Children Aged 11-16 Yea					
District	2021-22	2026-27	2031-32	2036-37	2021-22	2026-27	2031-32	2036-37			
Ashford	13,314	13,254	13,748	14,634	8,841	9,752	9,690	9,718			
Canterbury	12,783	12,405	12,738	13,184	9,171	9,827	9,377	9,502			
Dartford	12,817	13,490	13,146	13,237	8,098	9,291	9,674	9,298			
Dover	9,954	9,749	9,521	9,519	7,059	7,530	7,020	6,868			
Folkestone and Hythe	9,162	8,583	8,531	8,693	6,415	6,453	6,041	5,933			
Gravesham	11,234	11,004	10,888	11,094	7,351	7,957	7,765	7,527			
Maidstone	17,147	17,185	16,984	17,354	11,072	12,346	12,193	12,059			
Sevenoaks	12,009	11,658	11,893	12,778	8,271	8,805	8,549	8,575			
Swale	15,073	14,705	14,398	14,713	10,117	10,733	10,555	10,159			
Thanet	12,844	12,272	12,492	13,215	8,835	9,468	9,190	8,841			
Tonbridge and Malling	13,098	13,253	13,561	14,166	9,200	9,769	9,865	9,951			
Tunbridge Wells	11,253	10,573	10,397	10,851	8,731	8,800	8,295	8,016			
Kent	150,687	148,130	148,296	153,437	103,163	110,730	108,212	106,447			

Figure 7.3 outlines the historic and forecast house building by district/borough.

Figure 7.3: Housing completions and expected new housing by district as reported by end March 2022

	(Completion	s		Period 2	2017-22		I	Period 2022-27	,	
District	2002-07	2007-12	2012-17	Completions*	Extant*	Allocations*	Total	Extant	Allocations	Total	Grand total 2002-27
Sevenoaks	1,431	1,394	1,535	1,132	1,058	23	2,213	860	225	1,085	7,658
Gravesham	1,596	1,511	1,080	733	653	0	1,386	2,275	675	2,950	8,523
Tunbridge Wells	2,091	1,723	1,558	1,636	2,116	0	3,752	1,184	190	1,374	10,498
Dover	1,644	1,421	2,015	1,380	1,462	0	2,842	2,363	1,043	3,406	11,328
Folkestone and Hythe	2,162	1,577	1,659	1,174	1,008	13	2,195	2,328	1,986	4,314	11,907
Tonbridge and Malling	3,679	2,957	3,444	2,012	1,147	33	3,192	1,220	46	1,266	14,538
Dartford	3,170	2,085	3,770	2,602	470	357	3,429	741	3,250	3,991	16,445
Thanet	2,520	3,452	1,799	1,031	997	60	2,088	2,890	4,087	6,977	16,836
Swale	3,351	2,875	2,641	2,096	1,878	80	4,054	2,136	3,053	5,189	18,110
Canterbury	2,755	3,674	2,209	1,515	1,124	80	2,719	3,518	3,682	7,200	18,557
Ashford	3,620	2,912	2,571	2,247	2,355	198	4,800	2,768	3,174	5,942	19,845
Maidstone	3,261	3,786	3,477	4,494	1,464	905	6,863	1,026	2,881	3,907	21,294
Kent	31,280	29,367	27,758	22,052	15,732	1,749	39,533	23,309	24,292	47,601	175,539

Source: Housing Information Audit (HIA) 2019-20, Strategic Commissioning (Analytics), KCC Notes:

*Completions - Dwellings completed; Extant- Dwellings with planning permission but construction not yet completed; Allocations - Dwellings within an area designated for future housing development but not yet with planning permission



⁽¹⁾ Housing data relates to financial year (i.e. 2021-22 is the year up to 31st March 2022)

⁽²⁾ The first three 5-year time periods between 2002-17 show actual (gross) housing completions (excluding losses from demolitions etc.)

⁽³⁾ The period 2017-22 includes three years (2017-18, 2018-19 and 2019-20) of actual (gross) housing completions and two years (2020-21 and 2021-22) of expected housing completions (extant permissions and allocations)

⁽⁴⁾ The period 2022-27 shows expected housing completions (extant permissions and allocations)

All districts/boroughs are planning for significant house building, each district/borough is at a different stage of adopting their Local Plan, the figures above incorporate housing numbers from adopted Local Plans, not every district currently has a Local Plan covering the period 2026-31, however our school-based forecasts incorporate all consented housing whether that housing was allocated within a Local Plan or not.

Around 6,000 dwellings were built annually in the ten-year period up to 2011-12. This reduced to circa 5,500 dwellings per year in period 2012-17. A significant step change in housing completions has been seen since 2016-17 with 39533 new homes built in the five year period 2017-22, an average of 7907 new homes in each year. A long-term yearly average of around 9,500 dwellings is anticipated for the period 2022-27.

We need to ensure we are planning for the education infrastructure required. How we plan to provide for new housing is outlined in the individual district/borough sections. It is important to note that additional demand for school places from proposed housing plans that do not yet have planning permission or form part of a Borough's adopted Local Plan are not incorporated within the forecasts presented in 7.4 to 7.9. It is equally important to recognise that while surplus places might exist in districts, these will not always be in the right place to support demand generated by new housing.

7.3 Forecast Pupils in Mainstream Primary/Secondary Schools

For Kent primary schools we have seen a steady rise in the overall number of pupils since 2009-10 to 2019-20, rising from 106,097 to 126,251. However, in 2020-21 the primary total saw a slight drop to 125,939, before increasing to 126,768 in 2021/22; this is an annual increase of 829 and represents an increase in excess of 20% since 2009-10.

Figure 7.4 provides a breakdown of expected surplus or deficit capacity in Year R by district/borough, across the ten-year period to 2031-32. In general, the forecast indicates that there will be surpluses of places across the county with the exception of Dartford Borough that shows a small but growing deficit of places from 2027-28. In the individual district/borough sections we break down the expected surplus/deficit of places into smaller planning groups. This enables us to identify in more detail where and when provision may need to be added or removed.

This year's forecasts incorporate data relating to the pre-school aged population from NHS Digital, this is a new dataset produced by the NHS which the DfE has encouraged all Local Authorities to use; it replaces pre-school aged population data previously obtained from Kent Community Health Foundation Trust (KCHFT). In a small number of areas in Kent the NHS Digital data indicates there are more pre-school aged children resident than the KCHFT data; the effect of this is an increase in the forecast Year R demand compared for these areas compared to last year's forecasts, the impact of this is greatest in rural areas that have also seen high housing completions. The change in dataset will only impact forecasts for one year, we will closely monitor the pre-school aged population and ensure appropriate commissioning plans are in place within these areas to ensure sufficiency and sustainability of places at all times.

Figure 7.4: School-based surplus/deficit capacity summary (Year R)

District	2021-22 capacity	2021-22 (A)	2022-23 (F)	2023-24 (F)	2024-25 (F)	2025-26 (F)	2026-27 (F)	2027-28 (F)	2028-29 (F)	2029-30 (F)	2030-31 (F)	2031-32 (F)	2031-32 capacity
Ashford	1,715	166	91	277	199	232	215	211	200	187	175	163	1,715
Canterbury	1,553	185	96	147	217	210	215	219	231	241	249	256	1,544
Dartford	1,722	66	63	58	71	27	6	-5	-6	-16	-26	-34	1,755
Dover	1,338	198	179	230	205	198	187	174	165	159	154	151	1,350
Folkestone and Hythe	1,323	210	219	204	250	221	230	228	230	232	233	235	1,278
Gravesham	1,506	129	183	196	214	202	203	214	221	228	235	241	1,536
Maidstone	2,129	118	-6	114	74	80	61	55	53	41	33	28	2,129
Sevenoaks	1,547	262	160	191	317	197	194	192	190	191	195	198	1,502
Swale	2,060	258	248	134	337	342	346	348	344	339	334	332	2,055
Thanet	1,680	209	158	236	205	296	308	315	330	333	336	340	1,635
Tonbridge and Malling	1,798	211	94	176	182	175	152	146	142	131	124	120	1,772
Tunbridge Wells	1,326	137	66	101	90	114	117	121	126	129	132	135	1,296
Kent	19,697	2,149	1,550	2,065	2,362	2,295	2,234	2,219	2,226	2,193	2,175	2,164	19,567

Source: Management Information, Children, Young People and Education, KCC

The overall number of pupils in Kent secondary schools has risen since 2014-15, from 77,931 pupils to 89,866 in 2020-21, an increase in excess of 14% over a seven-year period. This has been driven by larger Year 6 cohorts entering the secondary sector and demand generated by housing development. We anticipate that the Year 7 rolls continue to increase during the Plan Period. This this level of roll will continue to require significant further investment in the secondary estate to maintain sufficiency of school places and will represent a major challenge to the Council and its commissioning partners in the years to come.

Figures 7.5 and 7.6 provides a breakdown of expected surplus or deficit capacity in Year 7 by non-selective and selective planning groups, across the 10-year period to 2031-32. Many of districts/boroughs are showing a need for additional non-selective Year 7 secondary school places at some point in the forecast period. Within the selective sector the forecast (Figure 7.6) shows a deficits of Year 7 places throughout the forecast period for the majority of planning groups. In part this has been due to selective schools accepting over PAN for a number of years rather than cohorts growing significantly.

The need for additional places in part can be managed through existing schools increasing the number of places offered on a temporary or permanent bases, but as not all of the pressure can be managed this way, there will be a need for new schools or satellites of existing schools. The individual district/borough sections break down the expected surplus/deficit of places into smaller planning groups based on pupil travel to learn patterns for both selective and non-selective. This enables us to identify in more detail where and when provision may be needed.

Figure 7.5: Non-selective school-based surplus/deficit capacity summary (Year 7)

Planning Group name	2021-22 capacity	2021-22 (A)	2022-23 (F)	2023-24 (F)	2024-25 (F)	2025-26 (F)	2026-27 (F)	2027-28 (F)	2028-29 (F)	2029-30 (F)	2030-31 (F)	2031-32 (F)	2031-32 capacity
Ashford North	840	-13	-104	-149	-146	-86	-154	-140	-142	-179	-45	-98	758
Canterbury City	560	3	99	101	98	93	67	52	66	12	36	29	680
Canterbury Coastal	618	-16	-33	-71	-8	-7	-13	-23	25	-12	22	79	618
Tenterden and Cranbrook	540	151	-7	-56	-17	-39	-59	-66	-63	-90	-67	-90	360
Dartford and Swanley	1,200	9	41	9	40	-6	-9	-45	-88	-103	-123	-87	1,260
Dover	480	58	48	20	48	64	27	43	59	70	84	86	480
Deal and Sandwich	435	31	20	-15	-18	10	3	8	15	-5	26	12	435
Folkestone and Hythe	685	81	-28	-16	-15	2	22	18	20	23	24	55	625
Faversham	210	-14	0	-5	-7	1	11	-32	-10	-2	-33	-7	210
Gravesham and Longfield	1,324	-14	35	-110	-50	-93	-110	-123	-139	-110	-76	-62	1,340
Maidstone District	1,560	119	-102	-180	-135	-177	-194	-248	-250	-351	-254	-276	1,530
Malling	540	108	101	81	79	93	109	64	87	67	80	62	543
Romney Marsh	180	-21	-8	-14	-10	-12	8	11	-8	5	14	17	180
Sevenoaks and Borough Green	585	-50	-31	-1	-27	13	-22	2	7	-26	9	40	610
Isle of Sheppey	390	57	104	77	66	99	107	101	103	105	99	125	390
Sittingbourne	840	-2	-47	-103	-74	-80	-42	-124	-70	-74	-125	-21	765
Thanet District	1,129	40	17	3	14	33	11	31	53	28	124	108	1,129
Tonbridge and Tunbridge Wells	1,529	105	48	42	95	86	25	60	65	-8	75	91	1,584
Kent	13,645	632	153	-387	-67	-6	-214	-412	-270	-648	-131	60	13,497

Source: Management Information, Children, Young People and Education, KCC



Figure 7.6: Selective school-based surplus/deficit capacity summary (Year 7)

Planning Group name	2021-22 capacity	2021-22 (A)	2022-23 (F)	2023-24 (F)	2024-25 (F)	2025-26 (F)	2026-27 (F)	2027-28 (F)	2028-29 (F)	2029-30 (F)	2030-31 (F)	2031-32 (F)	2031-32 capacity
Ashford	420	5	5	2	7	6	-5	-3	-5	-26	9	-2	420
Canterbury and Faversham	615	-4	-55	-20	-12	-3	-19	-45	-14	-49	-36	-10	645
North West Kent	720	-4	-29	-40	-24	-42	-48	-63	-76	-84	-89	-72	720
Dover District	440	2	3	-6	-6	6	-6	-1	-5	4	27	31	440
Folkestone and Hythe District	330	-19	36	43	43	51	61	59	57	60	63	76	330
Gravesham and Longfield	420	-28	-5	-61	-35	-54	-57	-61	-67	-59	-48	-46	420
Sittingbourne and Sheppey	300	11	23	5	10	13	24	1	19	10	-1	34	300
Thanet District	345	-6	-17	-19	-15	-10	-19	-12	0	-13	13	12	345
Maidstone and Malling	785	-1	-5	-33	-24	-29	-30	-56	-57	-99	-59	-69	785
West Kent	1,265	-19	-63	-39	-15	0	-53	-28	-2	-48	13	59	1,235
Cranbrook	60	-3	-5	19	24	31	26	17	19	11	12	12	90
Kent	5,700	-66	-110	-150	-47	-30	-125	-191	-132	-293	-95	26	5,730

Source: Management Information, Children, Young People and Education, KCC



7.4 Travel to School Flows

Figures 7.7 and 7.8 outline the travel to school flows for selective and non-selective provision in Kent districts. There are big differences between both the scale of travel to school flows and the direction of flows between districts; for example, Sevenoaks has a net outflow of circa 3,900 pupils across the selective and non-selective sectors combined, whereas Dartford has a net inflow of over 3,100 pupils. In the 2021-22 academic year of the 4,163 pupils that flowed into Dartford to take up secondary school places, over half of these (2,384 pupils) were from outside of Kent (mostly from London Boroughs). Tunbridge Wells has a high flow of pupils into the District particularly to access both non-selective denominational provision and selective provision. Tonbridge and Malling has high flows into and out of the District for both selective and non-selective provision.

Figure 7.7: Travel to school flows for non-selective pupils (years 7-11) in Kent mainstream schools (Autumn 2021)

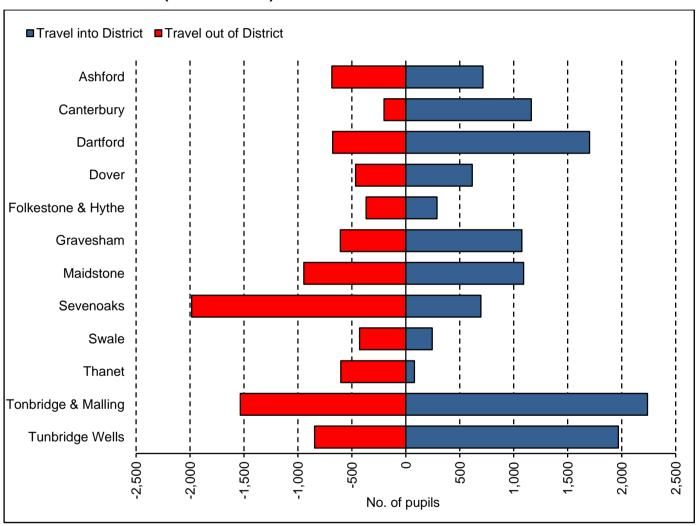
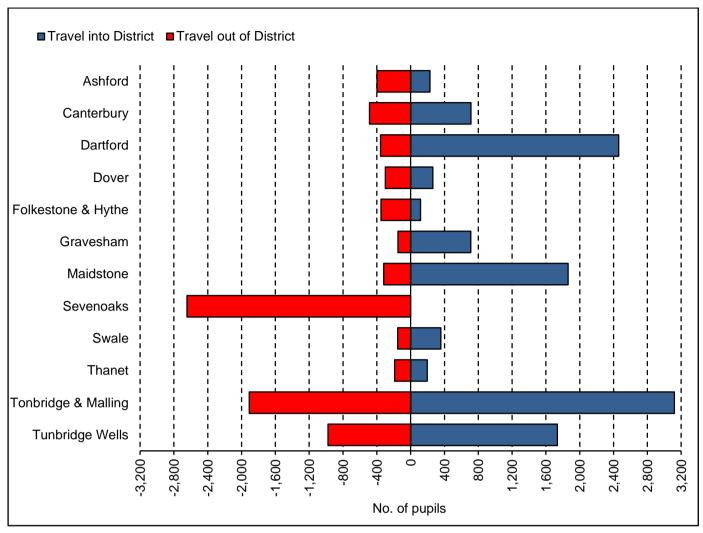


Figure 7.8: Travel to school flows for selective grammar pupils (years 7-11) in Kent mainstream schools (Autumn 2021)



Source: Management Information and Intelligence, Children, Young People and Education, KCC Notes:

- (1) Actual roll data 2021-22 Schools Census, Autumn 2021
- (2) Data excludes Duke of York's Royal Military School, Dover
- (3) The Sevenoaks Annex of Weald of Kent Grammar School is treated as being located in Tonbridge and Malling

7.5 Migration into Kent

Figure 7.9 sets out the net migration by pre-school, primary school and secondary school ages for 2019 and 2020. This shows that the overall net migration into Kent significant decline in net migration of school-age children to Kent; this includes three months of the Covid crisis where families may have put planned moves on (temporary) hold from the start of the pandemic in mid-March 2020 to end June 2020.

Figure 7.9: Pre-school (0-3 year olds), primary (4-10 year olds) and secondary aged (11-15 year olds) net migration year ending 30th June 2020

		20	19			20	20	
District	Kent districts*	London	Elsewhere	Total	Kent districts*	London	Elsewhere	Total
Pre-school	46	1,420	-368	1,098	67	1,051	-252	865
Primary	133	2,017	-408	1,742	67	1,576	-326	1,317
Secondary	<u> </u>		-122	856	62	815	-127	750

*Including Medway

Source: Office for National Statistics, Table IM2018-20

Across the County as a whole, any fluctuation in migration may only have a small proportional impact on pupil numbers. However, at a district/borough level the fluctuation from one year to the next can be significant requiring the LA to respond swiftly to ensure sufficient school places.

7.6 Ashford

Borough Commentary

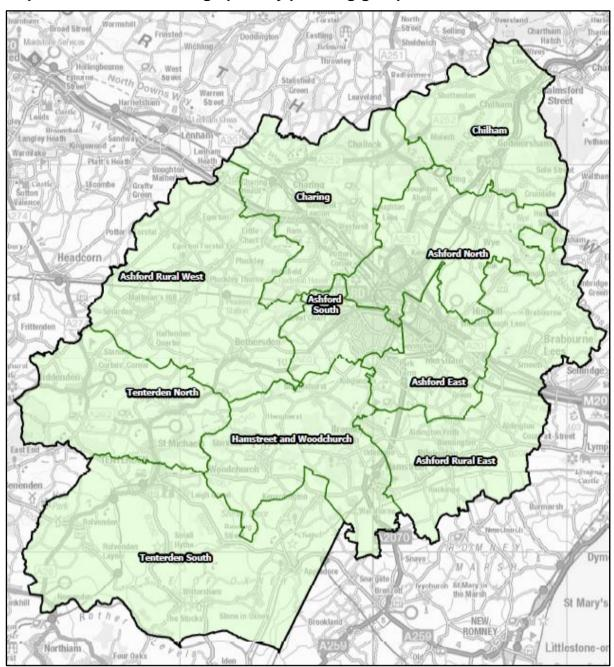
- The birth rate in Ashford has continued on a downward trend since 2017 at a greater rate than both the County and national averages. The number of recorded births has followed the same trend and is 156 births below the last high point in 2017.
- We forecast sufficient primary school places across the District throughout the Plan period, although there could be some localised pressures which may need to be addressed with localised solutions.
- Within the secondary sector, we will continue to see a deficit of non-selective secondary school places across Ashford Town and now in Tenterden due to the Department for Education's decision to close High Weald Academy from the end of the 2021-22 academic year.
- A new 900 place secondary school at Chilmington Green has received planning permission in June 2022. We are working with the Department of Education and the sponsors United Learning Trust to open the new school off-site in September 2023². The off-site provision will offer 120 Year 7 places. This, alongside the additional temporary Year 7 places already agreed with existing schools, will ensure that sufficient Year 7 places are available.
- The Local Plan (up to 2030) was adopted in the first quarter of 2019. Within the Plan, the Borough Council have identified that up to 13,544 new homes could be delivered by 2030. This equates to an average of 1,129 new homes per annum. During the period 2010/11 to 2019/20 an average of 608 homes were completed per annum (Kent Analytics Statistical Bulletin January 2022).

² Subject to agreement by the Secretary of State for Education



-

Map of the Ashford Borough primary planning groups



Ashford primary schools by planning group

Planning Groups	School	Status
Chilham	St. Mary's CE Primary School (Chilham)	Voluntary Controlled
Charing	Challock Primary School	Foundation
	Charing CE Primary School	Academy
Ashford North	Downs View Infant School	Community
	Goat Lees Primary School	Foundation
	Godinton Primary School	Academy
	Kennington CE Academy	Academy
	Lady Joanna Thornhill Endowed Primary School	Voluntary Controlled
	Phoenix Community Primary School	Foundation
	Repton Manor Primary School	Foundation
	St. Mary's CE Primary School (Ashford)	Voluntary Aided
	St. Teresa's RC Primary School	Academy



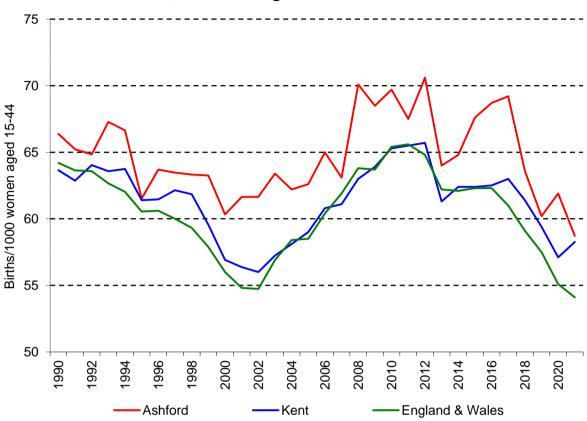
Planning Groups	School	Status
	Victoria Road Primary School	Community
Ashford Rural East	Aldington Primary School	Foundation
	Brabourne CE Primary School	Voluntary Controlled
	Brook Community Primary School	Foundation
	Smeeth Community Primary School	Foundation
Ashford East	East Stour Primary School	Academy
	Finberry Primary School	Academy
	Furley Park Primary Academy	Academy
	Kingsnorth CE Primary School	Academy
	Mersham Primary School	Foundation
	Willesborough Infant School	Community
	Willesborough Junior School	Foundation
	Ashford Oaks Primary School	Community
Ashford South	Beaver Green Primary School	Academy
	Chilmington Green Primary School	Free
	Great Chart Primary School	Community
	John Wallis CE Academy	Academy
	John Wesley CE and Methodist Primary School	Voluntary Aided
	St. Simon of England RC Primary School	Academy
Ashford Rural West	Bethersden School	Community
	Egerton CE Primary School	Voluntary Controlled
	Pluckley CE Primary School	Academy
	Smarden Primary School	Academy
Hamstreet and Woodchurch	Hamstreet Primary Academy	Academy
	Woodchurch CE Primary School	Voluntary Controlled
Tenterden North	High Halden CE Primary School	Voluntary Controlled
	John Mayne CE Primary School	Voluntary Controlled
	St. Michael's CE Primary School	Academy
Tenterden South	Rolvenden Primary School	Academy
	Tenterden CE Junior School	Academy
	Tenterden Infant School	Academy
	Wittersham CE Primary School	Voluntary Aided

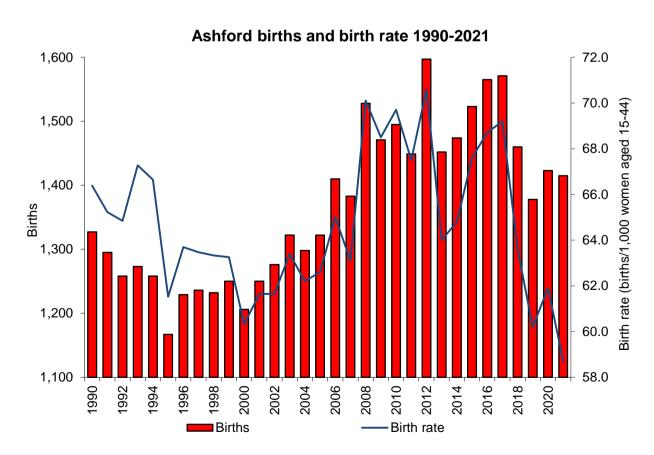


Birth rate and births analysis

the charts below set out the birth rates for the Borough and the number of recorded births.









Ashford Forecasts

Primary - Year R surplus/deficit capacity if no further action is taken

Planning Group name	2021-22 capacity	2021-22 (A)	2022-23 (F)	2023-24 (F)	2024-25 (F)	2025-26 (F)	2026-27 (F)	2027-28 (F)	2028-29 (F)	2029-30 (F)	2030-31 (F)	2031-32 (F)	2031-32 capacity
Chilham	15	1	1	1	4	5	5	5	5	5	5	5	15
Challock and Charing	50	3	2	1	0	-5	-5	- 5	-5	-6	-6	-6	50
Ashford North	450	39	-23	65	45	33	27	24	19	13	8	4	450
Ashford Rural East	80	6	16	8	13	10	10	10	10	10	10	10	80
Ashford East	420	52	31	90	42	89	86	84	82	78	75	72	420
Ashford South	390	29	48	86	85	79	74	72	69	65	59	54	390
Ashford Rural West	80	4	-4	4	1	-8	-8	-7	-6	- 5	-5	-4	80
Hamstreet and Woodchurch	71	11	14	10	8	12	11	11	10	9	8	7	71
Tenterden North	65	8	-1	2	1	4	4	4	4	4	5	6	65
Tenterden South	94	13	6	10	0	12	12	13	13	14	14	15	94
Ashford	1,715	166	91	277	199	232	215	211	200	187	175	163	1,715

Secondary - Forecast Year 7 surplus/deficit capacity if no further action is taken

Planning Group name	2021-22 capacity	2021-22 (A)	2022-23 (F)	2023-24 (F)	2024-25 (F)	2025-26 (F)	2026-27 (F)	2027-28 (F)	2028-29 (F)	2029-30 (F)	2030-31 (F)	2031-32 (F)	2031-32 capacity
Ashford North Non-Selective	840	-13	-104	-149	-146	-86	-154	-140	-142	-179	-45	-98	758
Tenterden and Cranbrook Non-Selective	540	151	-7	-56	-17	-39	-59	-66	-63	-90	-67	-90	360
Ashford Selective	420	5	5	2	7	6	-5	-3	-5	-26	9	-2	420

Primary Borough Commentary

Overall there is forecast to be surplus Year R places in the Borough that gradually reduces during the Plan period, but remains well over 2% surplus. Two planning groups are forecast to have a deficit of Year R places: Challock and Charing, and Ashford Rural West.

Ashford North Planning Group

Forecasts suggest a deficit of places in Year R in 2022-23 but a significant surplus from 2023/24 until the end of the decade. The increasing need for primary school places in the planning group over the last few years has been driven by ongoing developments in and around central Ashford which are now nearing completion.

In the longer term, planned new developments north of the M20 between Kennington, Willesborough and Eureka Park will increase demand. To address the need for primary school places to support new housing in and around the planning group, the Local Plan makes provision for a new 2FE primary school to be incorporated into the 'Conningbrook Park' development. The opening of the school is yet to be decided and will depend on the pressure that additional housing will bring. It is unlikely to be required until the latter half of the decade.

Ashford East Planning Group

Although forecasts suggest a significant level of surplus places across the forecast period (17.2% surplus capacity across Year R 2031-32). The level of surplus places will reduce as existing, permitted and allocated sites come forward. This included: Finberry, Waterbrook, New Town Works, Park Farm, Court Lodge and Willesborough Lees.

The Local Plan makes provision for a new 2FE primary school to be incorporated into the 'Court Lodge' development area, to meet the longer-term primary education needs driven by that development. As the masterplan for the development is still in progress, we would not expect the new primary school to be available until the latter half of this decade.

Charing and Challock Planning Group

Forecasts suggest a small deficit of primary school places throughout the Plan period, further development in the planning group could lead to the need for additional places in the long term. Additional provision if required could be achieved by the expansion of Charing CE Primary School by 0.3FE.

Ashford Rural West Planning Group

Forecasts suggest a deficit of places in this planning group from the 2025/26 academic year. This is due to an academy offering over their Published Admissions Number for a number of years which they are free to do as their own admissions authority. Should the Academy choose not to offer over their published Admissions Number in the future, it is expected that local families will be able to secure places in the planning area schools and those applying from further afield will secure place closer to their homes.

Secondary Borough Commentary

There are three planning groups which are within Ashford Borough or which cross the Borough boundary (See appendix 13.2 for the non-selective and selective planning group maps). Two planning groups are non-selective (Ashford North, Tenterden and Cranbrook), one selective. The commentary below outlines the forecast position for each of the planning groups.



Ashford North Non-Selective Planning Group

There are four existing schools in the Ashford North non-selective planning group: John Wallis Church of England Academy, The North School, The Towers School and Sixth Form Centre and Wye School.

Forecasts suggest a deficit of Year 7 places throughout the forecast period peaking at the end of the decade. Plans for a new school at Chilmington Green were approved in June 2022. It is the intention that this will be open in temporary accommodation for the 2023-24 academic year. Temporary places have been added previously and will continue to be required until Chilmington Green relocates onto the permanent site and can offer the full 6FE (180 places).

Tenterden and Cranbrook Non-Selective Planning Group

Following a substantive decision by the Secretary of State for Education to close High Weald Academy on 31 August 2022, this is a single school planning group containing Homewood School.

The Closure of High Weald Academy and the decision by the Tenterden Schools Trust to reduce the published admissions number of Homewood School from 390 to 360 places has led to deficits across the forecast period. The forecast suggests fluctuating deficits, with a low of -17 in 2024-25, before moving up to around 2 FE in the medium term forecast.

We anticipate that the additional places added at existing Ashford Schools for September 2023, the opening of Chilmington Green Secondary School off-site and additional places in Tunbridge Wells will provide sufficient capacity to accommodate the pupils.

Ashford Selective Planning Group

There are two selective schools in the Borough: Highworth Grammar School and The Norton Knatchbull Grammar School. Forecasts suggest that there will be a small deficit of places throughout, but we anticipate that this could be managed within the existing schools



Planned Commissioning – Ashford

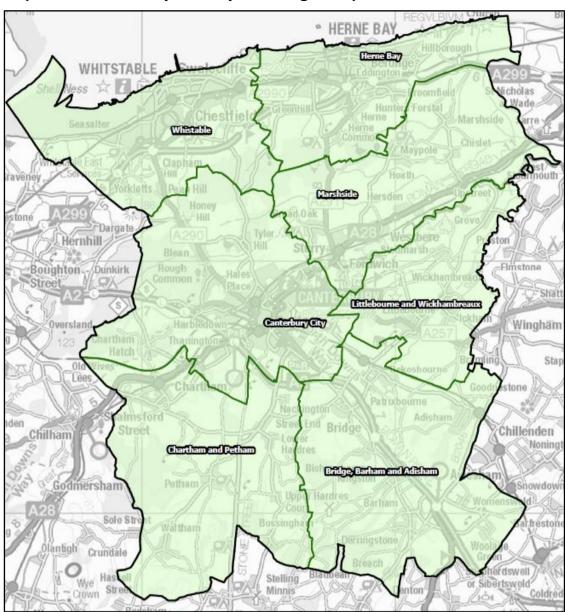
Planning Group	By 2023-24	By 2024-25	By 2025-26	By 2026-27	Between 2027-2030	Post 2031
Ashford North				2FE New provision at Conningbrook Park		
Ashford East					2FE of New provision at Court Lodge	
Charing			0.3FE Charing CEPS			
Ashford South						2FE of new provision at Chilmington Green
Ashford North Non-Selective	4FE (120) place at Chilmington Green Up to 90 temporary year 7 places	Additional 2FE (60 places) Chilmington Green				2FE Expansion of Chilmington Green

7.7 Canterbury

District commentary

- The Canterbury district birth rate differs to Kent and the national picture as it is significantly lower, reflecting the large student population. The birth rate has had a downward trend since the 1990s. However, following a shape fall in 2020, its birth rate rose notably in 2021 to around the rate evident in 2017. Similar, the number of births has declined since 2011, with a significant reduction in 2020, followed by a relatively strong recovery in 2021.
- We forecast surplus primary school places across the District throughout the forecast period of up to 14% in 2024/25, however there are variances across the planning groups. Within the secondary sector, we forecast surplus capacity for non-selective planning groups but pressures for selective places throughout the forecast period.
- Canterbury City Council's current Local Plan, adopted on 13 July 2017, proposed a total
 of just over 16,000 new homes during the Plan period up to 2031. This equates to an
 average of 925 dwellings per annum. During the 2010/11 to 2019/20 a total of 4329
 houses were completed (NET) with an average of 433 per year. This figure includes a
 high percentage of student accommodation.
- Canterbury City Council is in the process of drafting their new Local Plan for the district, which will set the blueprint up until 2040. The draft Local Plan (including the sites) will go out for public consultation in 2022 before it is examined by an inspector and a final decision is made.

Map of the Canterbury Primary Planning Groups



Canterbury Primary Schools by Planning Group

Planning Group	School	Status
	Blean Primary School	Community
	Canterbury Primary School	Academy
	Parkside Community Primary School	Foundation
	Pilgrims' Way Primary School	Academy
Canterbury City	St. John's CE Primary School (Canterbury)	Voluntary Controlled
	St. Peter's Methodist Primary School (Canterbury)	Voluntary Controlled
	St. Stephen's Infant School	Academy
	St. Stephen's Junior School	Academy
	St. Thomas' RC Primary School (Canterbury)	Voluntary Aided
	Wincheap Foundation Primary School	Foundation
	Chislet CE Primary School	Voluntary Controlled
Marshside	Water Meadows Primary School	Academy
iviai si islue	Hoath Primary School	Community
	Sturry CE Primary School	Academy
Bridge, Barham and Adisham	Adisham CE Primary School	Academy

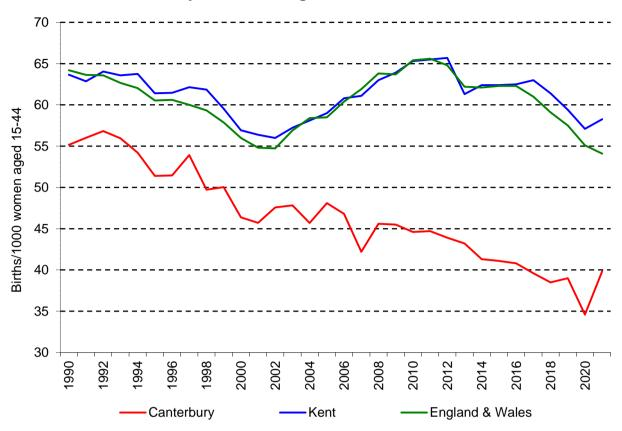


Planning Group	School	Status
	Barham CE Primary School	Voluntary Controlled
	Bridge and Patrixbourne CE Primary School	Voluntary Controlled
Littlebourne and Wickhambreaux	Littlebourne CE Primary School	Voluntary Controlled
Littlebourne and Wickhambreaux	Wickhambreaux CE Primary School	Voluntary Controlled
Chartham and Petham	Chartham Primary School	Academy
Charmani and Femani	Petham Primary School	Academy
	Joy Lane Primary School	Foundation
	St. Alphege CE Infant School	Voluntary Controlled
	St. Mary's RC Primary School (Whitstable)	Academy
Whitstable	Swalecliffe Community Primary School	Foundation
VVIIIStable	Westmeads Community Infant School	Community
	Whitstable and Seasalter Endowed CE Junior School	Voluntary Aided
	Whitstable Junior School	Foundation
	Briary Primary School	Academy
	Hampton Primary School	Academy
	Herne Bay Infant School	Community
Herne Bay	Herne Bay Junior School	Foundation
	Herne CE Infant School	Voluntary Controlled
	Herne CE Junior School	Voluntary Aided
	Reculver CE Primary School	Academy

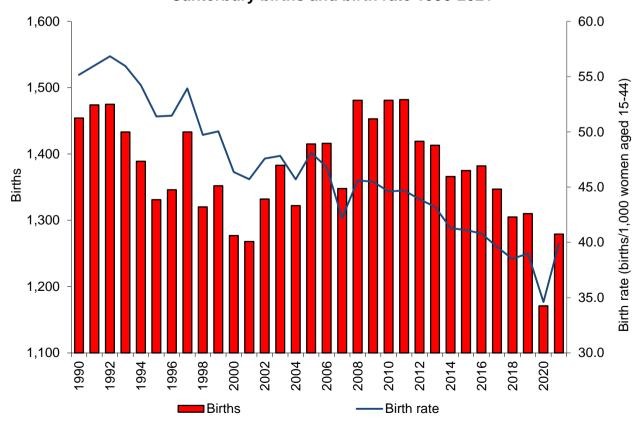
Birth Rate and Birth Analysis

The charts below set out the birth rates for the district and the number of recorded births.

Canterbury, Kent and England & Wales birth rates 1990-2021



Canterbury births and birth rate 1990-2021





Canterbury Forecasts

Primary - Year R Surplus/Deficit Capacity if No Further Action is Taken

Planning Group name	2021-22 capacity	2021-22 (A)	2022-23 (F)	2023-24 (F)	2024-25 (F)	2025-26 (F)	2026-27 (F)	2027-28 (F)	2028-29 (F)	2029-30 (F)	2030-31 (F)	2031-32 (F)	2031-32 capacity
Canterbury City	465	50	23	31	31	38	43	49	58	69	82	98	465
Marshside	119	9	3	2	5	13	13	13	13	13	13	13	119
Bridge, Barham and Adisham	105	7	-17	-14	-23	-33	-36	-39	-42	-45	-48	-52	105
Littlebourne and Wickhambreaux	30	0	-3	- 5	-9	-8	-9	-9	-9	-10	-10	-11	30
Chartham and Petham	84	14	12	11	16	19	20	21	22	23	23	23	75
Whitstable	360	76	73	102	131	115	118	120	124	126	127	127	360
Herne Bay	390	29	4	20	66	66	66	65	65	64	62	58	390
Canterbury	1,553	185	96	147	217	210	215	219	231	241	249	256	1,544

Secondary - Year 7 Surplus/Deficit Capacity if No Further Action is Taken

Planning Group name	2021-22 capacity	2021-22 (A)	2022-23 (F)	2023-24 (F)	2024-25 (F)	2025-26 (F)	2026-27 (F)	2027-28 (F)	2028-29 (F)	2029-30 (F)	2030-31 (F)	2031-32 (F)	2031-32 capacity
NS - Canterbury City	560	3	99	101	98	93	67	52	66	12	36	29	680
NS - Canterbury Coastal	618	-16	-33	-71	-8	-7	-13	-23	25	-12	22	79	618
SG - Canterbury and Faversham	615	-4	-55	-20	-12	-3	-19	-45	-14	-49	-36	-10	645

Primary District Commentary

Forecasts indicate that across Canterbury district there will be surplus capacity for Year R places. The surplus for Year R fluctuates throughout the forecast period from 147 surplus for 2023/24 to 256 for 2031/32 with significant difference in the different Planning Groups.

The lower rate of housebuilding combined with the decline in birth rate has resulted in surplus primary places, particularly in Herne Bay and Whitstable. Pressures in Bridge, Barham and Adisham and Littlebourne and Wickhambreaux are offset by surplus capacity in Canterbury City and will help to realign historical travel patterns of pupils travelling out of Canterbury to attend a village school.

Canterbury City Planning Group

Forecasts indicate a surplus of places in the planning group of over 1FE for Year R for the plan period. Increasing to over 3FE in 2031-32. However, new housing which is currently being built out on the Howe Barracks site in Canterbury (Howe Green) will increase demand in the medium term. To ensure sufficient local places are available, Pilgrims Way School will be expanded by 0.5FE to meet this localised need.

Forecasts indicate a surplus of places in the planning group of over 1FE for Year R for the plan period. Increasing to over 3FE in 2031-32. However, new housing which is currently being built out on the Howe Barracks site in Canterbury (Howe Green) will increase demand in the medium term. To ensure sufficient local places are available, Pilgrims Way School will be expanded by 0.5FE to meet this localised need. The first phase (1FE) of a new 2FE primary school in Thanington will also be established to serve the new housing development of 750 homes this phased approach will prevent overcapacity in the planning area.

Chartham and Petham Planning Group

Forecasts indicate a 0.5FE surplus capacity for Year R across the plan period.

Marshside Planning Group

Forecasts indicate a 0.5FE surplus of Year R places for the forecast period. However later in the forcast period, dependant on the order in which developments are built, we will expand Water Meadows Primary Academy by a form of entry or establish the first phase of a new 2FE primary school in Sturry/Broad Oak to serve the housing development in this planning group.

Littlebourne and Wickhambreaux Planning Group and Bridge, Barham and Adisham

Forecasts indicate that there will be a pressure for Year R places and a deficit of Year R-6 places within the planning groups. This is due to the significant number of families who traditionally travel into the planning groups for places rather than any indigenous pressure. No additional provision is required as there will remain sufficient places for local residents and those who have traditionally travelled into the planning groups will be able to access school places closer to their homes.

Whitstable Planning Group

Forecasts indicate between 3.5FE and 4FE surplus Year R places across the Plan period. Discussions will take place with schools on managing this surplus to ensure all schools remain viable.

Herne Bay Planning Group

Forecasts indicate a 2FE surplus for Year R places across the Plan period. If new housing developments are delivered in line with the Local Plan, additional capacity will need to be provided later in the plan period. Dependent on the order in which developments are built



out, this could be delivered through a 1FE expansion of Briary Primary School or the phased establishment of a new 2FE primary school on the Hillborough development.

Secondary District Commentary

There are three planning groups within Canterbury district, or which cross the Borough boundary (See appendix 13.2 for the non-selective and selective planning group maps). Two planning groups are non-selective (Canterbury City and Canterbury Coastal), one selective. The commentary below outlines the forecast position for each of the planning groups.

Canterbury City Non-Selective Planning Group

There are four schools in the Canterbury City non-selective planning group: Archbishop's School, Canterbury Academy, St Anselm's Catholic School and Barton Manor.

Forecasts indicate a surplus of places for Year 7 of 3.3 FE in 2023/24 reducing to 12 places in 2029-30. The surplus is a result of the opening of the new 5 FE Barton Manor School which was commissioned to meet demand from planned housing in Canterbury City. These developments have not been built out according to the timetable set out in the local plan resulting in this over-capacity, however the surplus capacity will support the deficit of places in the coastal planning group.

Canterbury Coastal Non-Selective Planning Group

There are three schools in the Canterbury Coastal non-selective planning group: The Whitstable School, Herne Bay High School and Spires Academy.

Year 7 forecasts indicate a fluctuating deficit and surplus places in the planning group. A deficit of 71 places (2.3FE) in 2023/24 to a surplus of 79 (2.6FE) places by 2031/32. This does not include strategic housing developments within the current local plan which have not progressed. The historical trend of students travelling from the coast to Canterbury City is starting to change as the popularity of all coastal schools continues to rise. The surplus of places in Canterbury City will support the need for places from 2023. Feasibilities have been undertaken to explore the future expansion of Herne Bay High by 1.5FE later in the forecast period to support the predicted growth in demand as a result of new housing developments in Herne Bay.

Canterbury and Faversham Selective Planning Group

There are four schools in the Canterbury and Faversham selective planning group: Barton Court Grammar School, Simon Langton Girl's Grammar School, Simon Langton Grammar School for Boys and Queen Elizabeth's Grammar School.

Forecasts indicate a pressure of between -0.1FE and 1.5FE for Year 7 places across the Plan period. Options will have to be considered to address the additional forecast need with either temporary expansion or a permanent expansion if large strategic development are built out.

Planned Commissioning - Canterbury

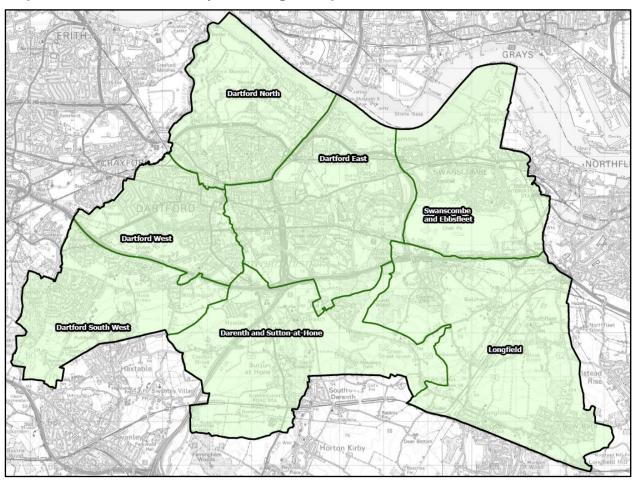
		-				
Planning Group	By 2023-24	By 2024-25	By 2025-26	By 2026-27	Between 27- 30	Post 2031
Canterbury City		0.5FE expansion of Pilgrims Way	1FE of new Primary School in Thanington			
Marshside					1FE expansion of Water Meadows 1 st 1FE of new provision in Sturry/ Broad Oak.	
Herne Bay					1FE new provision in Herne Bay or 1FE expansion of Briary PS	
Canterbury Coastal Non- Selective					1.5FE expansion of Herne Bay High School	
Canterbury and Faversham Selective	Up to 15 temporary places	Up to 15 temporary places		Up to 15 temporary places	1FE expansion	
Special School				New 120 place Special School on the coast		
Specialist Resourced Provisions	Expansion by 9 places of current SRP for ASD through conversion to become a Primary Cullum Centre					

7.8 Dartford

Borough Summary

- The Dartford birth rate has reduced slightly in 2021, however, the number of births
 continues to rise and both the rate and the number of births remain significantly higher
 than the Kent and national averages.
- There is demand for Primary places, with forecasts indicating small surpluses in the first half of the Plan period. From 2027, the indication is that there will be an overall deficit of Year R places for the remainder of the Plan period.
- Forecasts indicate that there is a surplus of secondary places for the first two years of the Plan period in the Dartford and Swanley Non-Selective planning group. This becomes a deficit from September 2025. The Gravesham and Longfield Non-Selective planning group moves into deficit for the whole of the Plan period.
- Selective demand in the North West Kent Selective Planning Group is under pressure throughout the whole Plan period.
- Dartford Borough Council and the Ebbsfleet Development Corporation estimated that between 2011 to 2026, approximately 17,300 new homes will be built. More recently, the Ebbsfleet Development Corporation has said that 15,000 new homes will be built in their area of responsibility alone. Dartford is also an area of high housing and population growth, with the Ebbsfleet Garden City forecast to provide 12,000 more new homes, in addition to the 3000 already built and occupied. Redevelopment in other parts of Dartford, under the auspices of Dartford Borough Council, will add more housing. A new Local Plan is being consulted on and it indicates a target of 790 new dwellings, per annum, for the duration of the plan period. This is a continuation of the existing Local Plan, which indicated a housing target of 17,900 new homes.
- Prior to the Covid pandemic, a significant factor to primary and secondary demand in Dartford Borough was the migration from urban centres in Greater London to locations such as Dartford Borough. Migration reduced significantly during the pandemic, but it is not unreasonable to suggest that post Covid, migration will pick up, possibly to pre-Covid levels.

Map of the Dartford Primary Planning Groups



Dartford Primary Schools by Planning Group

	School	Status
	Dartford Bridge Community Primary School	Academy
Death albani	Holy Trinity CE Primary School (Dartford)	Voluntary Aided
Dartford North	River Mill Primary School	Free
	St. Anselm's RC Primary School	Academy
	Temple Hill Primary Academy	Academy
	Oakfield Primary Academy	Academy
	Our Lady's RC Primary School	Voluntary Aided
Dartford West	Wentworth Primary School	Academy
	West Hill Primary Academy	Academy
	Westgate Primary School	Academy
	Brent Primary School	Academy
	Dartford Primary Academy	Academy
Dartford East	Fleetdown Primary School	Academy
	Gateway Primary Academy	Academy
	Stone St. Mary's CE Primary School	Academy
	Joyden's Wood Infant School	Academy
Dartford South West	Joyden's Wood Junior School	Academy
Dartiord South West	Maypole Primary School	Community
	Wilmington Primary School	Academy
Darenth and Sutton-	Greenlands Primary School	Academy
at-Hone	Sutton-at-Hone CE Primary School	Academy

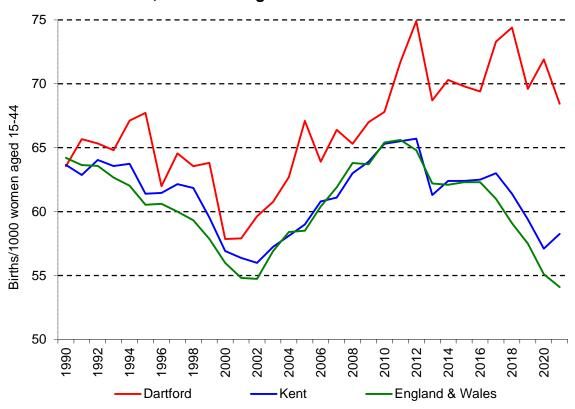


	School	Status
	Cherry Orchard Academy	Academy
0	Craylands School	Community
Swanscombe and Ebbsfleet	Ebbsfleet Green Primary School	Free
LDDSHEEt	Knockhall Primary School	Academy
	Manor Community Primary School	Academy
	Bean Primary School	Community
Longfield	Langafel CE Primary School	Voluntary Controlled
	Sedley's CE Primary School	Voluntary Aided

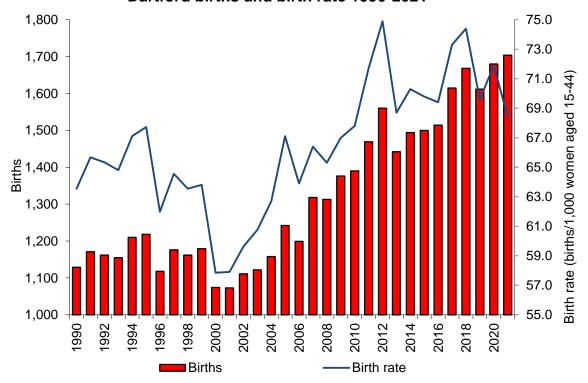
Birth Rate Analysis

The charts below set out the birth rates for the Borough and the number of recorded births.

Dartford, Kent and England & Wales birth rates 1990-2021



Dartford births and birth rate 1990-2021





Dartford Forecasts

Primary - Year R Surplus/Deficit Capacity if No Further Action is Taken

Planning Group name	2021-22 capacity	2021-22 (A)	2022-23 (F)	2023-24 (F)	2024-25 (F)	2025-26 (F)	2026-27 (F)	2027-28 (F)	2028-29 (F)	2029-30 (F)	2030-31 (F)	2031-32 (F)	2031-32 capacity
Dartford North	330	6	2	-45	3	-25	-40	-53	-63	-75	-87	-99	330
Dartford West	312	-2	-12	18	13	27	27	29	32	33	35	36	315
Dartford East	390	1	-4	3	-12	6	4	3	5	5	4	4	390
Dartford South West	180	10	18	6	8	5	6	9	12	14	16	19	180
Darenth and Sutton-at-Hone	90	11	7	19	22	15	16	17	18	19	21	22	90
Swanscombe and Ebbsfleet	330	37	50	45	28	-9	-16	-21	-23	-28	-32	-36	360
Longfield	90	3	2	13	9	8	9	11	14	15	17	19	90
Dartford	1,722	66	63	58	71	27	6	-5	-6	-16	-26	-34	1,755

Secondary - Year 7 Surplus/Deficit Capacity if No Further Action is Taken

Planning Group name	2021-22 capacity	2021-22 (A)	2022-23 (F)	2023-24 (F)	2024-25 (F)	2025-26 (F)	2026-27 (F)	2027-28 (F)	2028-29 (F)	2029-30 (F)	2030-31 (F)	2031-32 (F)	2031-32 capacity
Dartford and Swanley Non-Selective	1,200	9	41	9	40	-6	-9	-45	-88	-103	-123	-87	1,260
Gravesham and Longfield Non- Selective	1,324	-14	35	-110	-50	-93	-110	-123	-139	-110	-76	-62	1,340
Gravesham and Longfield Selective	420	-28	-5	-61	-35	-54	-57	-61	-67	-59	-48	-46	420
North West Kent Selective	720	-4	-29	-40	-24	-42	-48	-63	-76	-84	-89	-72	720

Primary District commentary

Forecasts indicate a small surplus for the first part of the Planning period for year R, which moves into deficit after 2027. Most of the demand comes from the Dartford North planning group and to a lesser extent, the Swanscombe and Ebbsfleet planning group.

In addition to the forecast need identified above, plans for further housing across the district will increase the need for school places. Over and above the current planned housing numbers, Dartford Borough Council are currently consulting on their revised local plan which could include up to an additional 7000 units. Housing growth could be exacerbated further by the Abbey Wood to Ebbsfleet Crossrail service.

The surplus figures for Years R – 6 reflect similar trends. KCC consider that, with the exception of Dartford North, the deficits can be managed within the existing capacity, but will look to negotiate individual temporary capacity with schools if the need arises.

Dartford North Planning Group

Much of this demand is driven by the new housing on the Dartford Northern Gateway. A smaller part of this demand is being created as the Bridge Development nears its final building phases.

To support the need for new school places, the forecasted demand will require a 1FE expansion of an existing primary school from 2023-24. Feasibility studies indicate that the most suitable candidate school is the Dartford Bridge Primary Academy.

It is anticipated that the increased demand for places in the planning group towards the end of the Plan period will be met by using the surplus in adjacent planning groups but may require a further 1FE of new provision.

Dartford East Planning Group

Additional demand for Year R places in Dartford East is 0.5FE for the September 2024 intake, but this fades away to a small surplus every year for the remainder of the Plan period. The deficit can be managed locally by using surplus capacity in adjacent planning groups. However, this is an area of considerable housing development, so KCC will continue to monitor the situation to ensure provision can be increased should future forecasts indicate increased pressure in the planning group.

Swanscombe and Ebbsfleet Planning Group

This planning area is significantly impacted by the Ebbsfleet Garden City development area. A new primary school was established on the Ebbsfleet Green development in 2020-21 which opened with 1FE. The increased demand for year R places due to the pace of housebuilding has necessitated that it be expanded to its capacity of 2FE ahead of the projected timeline. As the development progresses, a further new 2FE primary provision will be provided at the Alkerden all-through school for September 2024.

In the longer term, should housing be delivered at current rates, two further new schools will be required (Ashmere and Ebbsfleet Central), in addition to the establishment of the primary provision at Alkerden. This will provide a total of 6FE of new primary provision across the forecast period.

Secondary District Commentary

There are two non-selective and two selective planning groups that cover Dartford Borough or which cross the district boundary and two selective planning groups. See appendix 13.2 for the secondary planning group maps.

Dartford and Swanley Non-Selective Planning Group

There are seven schools in the Dartford and Swanley non-selective planning group: Dartford Science and Technology College, Ebbsfleet Academy, Inspiration Academy, Leigh Academy, Orchards Academy, Stone Lodge School and Wilmington Academy.

Demand remains manageable without any intervention until 2027, when the demand will be at least 1.5FE. This demand increases to 3FE for subsequent years. The new secondary school, Stone Lodge School, which opened in September 2019 is now admitting the full 8FE in the lower year groups.

A new all-ability secondary school, within the Ebbsfleet Garden City development (on the Alkerden campus), is due to open in September 2024, initially offering 4FE of non-selective provision. This school is being commissioned to provide places for the increased student population, primarily from the new housing.

In the medium term, this school will expand to its maximum capacity of 8FE, the timing of which will be subject to the demand from new housing, but will likely be from 2026.

Gravesham and Longfield Non-Selective Planning Group

There are seven schools in the Gravesham and Longfield non-selective planning group: Longfield Academy, Meopham School, Northfleet Technology College, Northfleet School for Girls, Thamesview School, Saint George's CE School and Saint John's Catholic Comprehensive School. See appendix 13.2 for the secondary planning group maps.

The planning group is in deficit for the whole of the planning period, peaking in 2028, where it reaches nearly 5FE. The deficit fluctuates from 2023 where it will require 4FE of provision, then falls to 2FE for 2024. From 2025, the deficit increases every year until 2030.

For 2023-24 KCC will commission a further permanent 1FE at Thamesview School. An additional 2FE will be required for 2024, and feasibilities are underway.

Longer term, KCC may need to consider 2FE of new provision for 2027, but this remains under review depending on the results of the Gravesham Local Plan. KCC will monitor the forecasts as the new Gravesham Local Plan becomes clear.

North West Kent Selective Planning Group

There are four schools in the North West Kent selective planning group: Wilmington Grammar School for Girls, Wilmington Grammar School for Boys, Dartford Grammar School and Dartford Grammar School for Girls.

Forecasted demand for selective places in the North West Kent Selective Planning Group indicates that the planning group will now be in deficit for the duration of the Plan period.

For 2023, the deficit is forecast to be 1.5FE. It remains within 1FE to 1.5FE until 2027, after which the deficit increases to more than 2FE. The deficit continues to increase, peaking at 3FE in 2030. Deficits in selective provision in adjacent planning groups indicate that a total of 6FE (3FE girls, 3FE boys) new selective provision is required across the North Kent area.



KCC will seek to commission 6FE additional Grammar places in this planning group for 2026. This could be facilitated either through the creation of satellites, or by the establishment of satellite sixth form centres, so freeing up teaching space for additional 7-11 places on main school sites.

Gravesham and Longfield Selective Planning Group

There are two schools in the Gravesham and Longfield selective planning group: Gravesend Grammar School and the Mayfield Grammar School.

Demand is forecast to be steady, but in deficit throughout the forecasting period. The deficit is about 2FE for the Plan period.

Following expansions to Mayfield Grammar School and the ongoing expansion of Gravesend Grammar School, both Gravesham Grammar Schools are at their capacity and cannot be expanded further. Therefore, this demand, will need to be managed across Borough boundaries. No new grammar schools can be built according to current government legislation.

Special Educational Needs

Demand for special school places, for all categories remains high. KCC needs to commission a new 250 place special school for Profound Severe and Complex Needs in 2025. A site has been identified in Sevenoaks District and feasibility studies are underway.

Given the nature of Special Schools and the distances that students travel to receive an appropriate education, the provision is being designed to cater for students in the whole North Kent area.

The new all through school at Alkerden will provide 15 primary Specialist Resource Provision places and 25 secondary places.



Planned Commissioning - Dartford

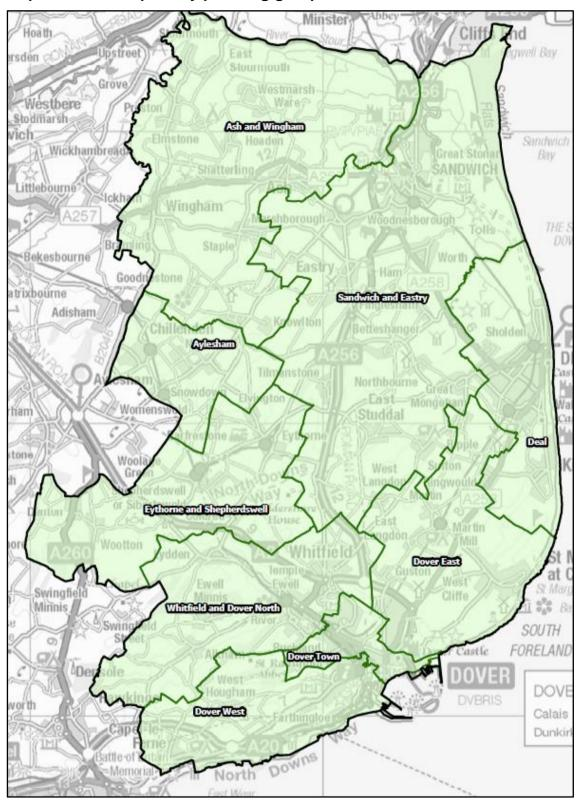
Planning Group	By 2023-24	By 2024-25	By 2025-26	By 2026-27	Between 27- 30	Post 2031
Dartford North	1FE expansion					
Swanscombe and Ebbsfleet		1 FE new provision at Alkerden			2FE provision at Ashmere 2FE provision at Ebbsfleet Central 1FE expansion at Alkerden	
Dartford and Swanley Non- Selective Planning Group		4FE new provision at Alkerden		4FE expansion at Alkerden		
Gravesham and Longfield Non- Selective	1FE permanent expansion Thamesview School	2FE new provision			2FE new provision	
North West Kent Selective				6FE selective provision		
Specialist Resourced Provisions		15 place primary SRP at Alkerden 25 place secondary SRP at Alkerden				
Special School			new 250 place special school for Profound Severe and Complex Needs			

7.9 Dover

District commentary

- The birth rate in Dover District has fallen and is 3 points below the County average. The number of recorded births in the District has risen slightly since the previous but by only 6 births.
- We forecast sufficient primary school places across the District throughout the Plan period, although there will be some localised pressures associated with house building which may need to be addressed.
- Within the secondary sector, we forecast sufficient places across the Dover non-selective schools and some small pressures in Deal and Sandwich non-selective schools and across the selective schools. Where this is the case, some additional temporary places may be required within existing provision.
- Dover District Council are in the process of producing a new Local Plan for the period 2020-2040. We are working with Dover District Council Officers to consider the impact on the need for additional school places particularly in the longer term.

Map of the Dover primary planning groups



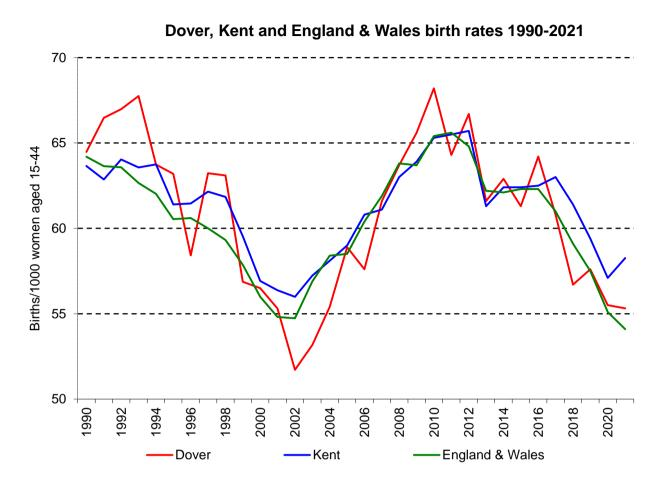
Dover primary schools by planning group

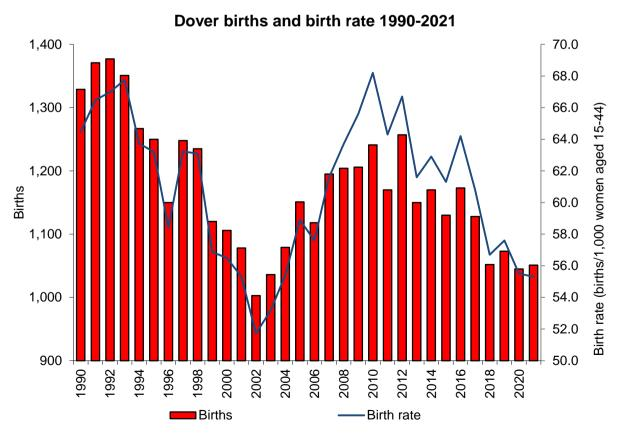
Planning Group	School	Status		
	Barton Junior School	Academy		
	Charlton CE Primary School	Academy		
	Green Park Community Primary School	Community		
Dover Town	Shatterlocks Infant School	Academy		
	St. Mary's CE Primary School (Dover)	Voluntary Aided		
	St. Richard's RC Primary School	Academy		
	White Cliffs Primary College for the Arts	Academy		
	Lydden Primary School	Community		
Whitfield and Dover North	River Primary School	Community		
	Temple Ewell CE Primary School	Academy		
	Whitfield Aspen School	Community		
	Aycliffe Community Primary School	Community		
	Capel-le-Ferne Primary School	Community		
Dover West	Priory Fields School	Academy		
	St. Martin's School (Dover)	Academy		
	Vale View Primary School	Academy		
	Guston CE Primary School	Voluntary Controlled		
Dover East	Langdon Primary School	Community		
	St. Margaret's-at-Cliffe Primary School	Community		
	Deal Parochial CE Primary School	Academy		
	Downs CE Primary School	Academy		
veal	Hornbeam Primary School	Academy		
Deal	Kingsdown and Ringwould CE Primary School	Academy		
	Sandown School	Academy		
	Sholden CE Primary School	Academy		
	St. Mary's RC Primary School (Deal)	Academy		
	Warden House Primary School	Academy		
	Eastry CE Primary School	Voluntary Controlled		
	Northbourne CE Primary School	Academy		
Sandwich and Eastry	Sandwich Infant School	Academy		
	Sandwich Junior School	Community		
	Worth Primary School	Academy		
	Ash Cartwright and Kelsey CE Primary School	Voluntary Aided		
Ash and Wingham	Goodnestone CE Primary School	Voluntary Controlled		
3 1	Preston Primary School	Community		
	Wingham Primary School	Community		
	Aylesham Primary School	Community		
Aylesham	Nonington CE Primary School	Voluntary Controlled		
	St. Joseph's RC Primary School (Aylesham)	Academy		
Eythorne and Shepherdswell	Eythorne Elvington Community Primary School	Community		
	Sibertswold CE Primary School	Voluntary Controlled		



Birth rate and birth analysis

The charts below set out the birth rates for the District and the number of recorded births.







Dover District Forecast

Primary - Year R surplus/deficit capacity if no further action is taken

Planning Group name	2021-22 capacity	2021-22 (A)	2022-23 (F)	2023-24 (F)	2024-25 (F)	2025-26 (F)	2026-27 (F)	2027-28 (F)	2028-29 (F)	2029-30 (F)	2030-31 (F)	2031-32 (F)	2031-32 capacity
Dover Town	270	56	71	70	73	67	69	69	69	70	71	72	270
Whitfield and Dover North	170	3	-1	-7	9	15	15	14	13	13	13	13	170
Dover West	170	20	29	37	31	41	42	41	41	40	40	40	170
Dover East	67	9	7	24	13	7	7	7	7	7	7	7	67
Deal	315	55	39	66	63	72	74	76	78	81	84	87	315
Sandwich and Eastry	116	10	19	12	18	17	13	10	10	11	12	13	116
Ash and Wingham	90	28	21	18	6	9	8	7	6	5	4	4	90
Aylesham	90	13	-15	1	-21	-42	-51	-61	-70	-79	-87	-95	102
Eythorne and Shepherdswell	50	4	9	9	14	11	11	11	11	11	11	11	50
Dover	1,338	198	179	230	205	198	187	174	165	159	154	151	1,350

Secondary - Year 7 surplus/deficit capacity if no further action is taken

Planning Group name	2021-22 capacity	2021-22 (A)	2022-23 (F)	2023-24 (F)	2024-25 (F)	2025-26 (F)	2026-27 (F)	2027-28 (F)	2028-29 (F)	2029-30 (F)	2030-31 (F)	2031-32 (F)	2031-32 capacity
Dover Non-Selective	480	58	48	20	48	64	27	43	59	70	84	86	480
Deal and Sandwich Non-Selective	435	31	20	-15	-18	10	3	8	15	-5	26	12	435
Dover District Selective	440	2	3	-6	-6	6	-6	-1	-5	4	27	31	440

Primary District Commentary

Across the District we forecast a significant surplus Year R throughout the Plan period. Two planning groups are showing a deficit of places: Whitfield and Dover North for 2 years and Aylesham throughout the forecast period.

Aylesham Planning Group

There has been a significant change in the forecasts from the previous version of the Commissioning Plan from a forecast surplus of places to the deficit we see above.

We are aware that, as one of the fastest selling developments in the Southeast, the pressure for primary school places can fluctuate swiftly in this planning group. However, the swing in the forecasts is due to an influx of young families moving into Aylesham, with 30 more children in each pre-school age group this year compared with the previous year.

When this growth rate is factored into the forecasts (and assuming it continues into the short to medium term) the result is an expected high demand for primary school places over the coming years. The reality may be a little different. For example, the suggested -15 place Year R deficit in the 2022-23 academic year is not being seen on the ground as there are around 30 Year R places surplus for the start of the academic year.

St. Joseph's RC Primary Academy have increased their published admissions number from 20 to 30 (1FE) from September 2023. In the short term, this will support the need for any additional places required. Some developer contributions are secured to support this expansion and the expansion of other schools in the planning group as and when required. We will continue monitor pupil numbers closely and to work with the schools in the planning group to ensure that sufficient primary school provision is available as required.

Whitfield and Dover North Planning Group

Much of this planning group comprises the area designated as the Whitfield Urban Expansion (WUE). The WUE has outline planning consent for 5,750 new homes to be delivered over the next 20 years. To provide sufficient primary school places the equivalent of three 2FE primary schools are included within the Master Plan. The first, the expansion of Whitfield Aspen Primary School on to a satellite site, opened for pupils in September 2021 offering an additional 1FE of provision. Planning permission is secured to add an addition block of classrooms, expanding the school to the full 4FE across the two sites. As planning permission is secured, we can react quickly to add this additional provision when required.

We will continue to monitor pupil numbers closely and to work with the schools in the planning group to manage any pressure for places until the expansion of Whitfield Aspen is required.

Dover East Planning Group

Surplus places are forecast throughout the Plan period. However, in the longer term places may be required to support the planned development at Connaught Barracks. Ideally this will be via the expansion of Guston Church of England Primary School. We are continuing to work with interested parties to secure the additional land that will be required to enable the expansion to happen.

Sandwich and Eastry Planning Group

Consented and proposed developments in Sandwich and the neighbouring villages of Eastry and Ash together account for possibly over 1,000 new homes. Should housing come forward as identified in the Local Plan, up to 1FE of provision in Sandwich may be required. The timing of this will be dependent on housing coming forward and is likely to be late in the decade at the



earliest. Land will be required for either a new school or to allow the relocation and expansion of an existing school.

Secondary District Commentary

There are three secondary planning groups within Dover District (See appendix 13.2 for the non-selective and selective planning group maps). Two planning groups are non-selective (Dover, Deal and Sandwich) and one selective. The commentary below outlines the forecast position for each of the planning groups.

Dover Non-Selective Planning Group

There are three Schools in the Dover non-selective planning group: Astor College of the Arts, Dover Christ Church Academy and St. Edmunds RC School. The Whitfield Urban Expansion will, over time, increase the pressure on local secondary school places which will be met initially via expansion of Dover Christ Church Academy as the local school. A feasibility study is being undertaken so that KCC will be ready to expand the Academy as and when required.

Deal and Sandwich Non-Selective Planning Group

There are two Schools in the Deal and Sandwich non-selective planning group: Goodwin Academy and Sandwich Technology School. Forecasts suggest short term deficit of Year 7 places in the years 2022-23 and 2023-24. This is in part due to the well-established flow of families travelling into the planning group from Thanet to access school places. As indicated above (Sandwich and Eastry Planning Group) there could be up to 1,000 new homes in Sandwich and neighbouring villages. Should there be any localised pressures it will be managed within existing schools.

Dover Selective Planning Group

Selective provision is provided by three schools: Dover Boys Grammar, Dover Girls Grammar and Sir Roger Manwood's Grammar. A small deficit of Year 7 places in is forecast in several years which, if it comes forward, can be managed in existing schools. Developer contributions are being collected to support the expansion of selective provision should that be required to support additional housing.



Planned Commissioning - Dover

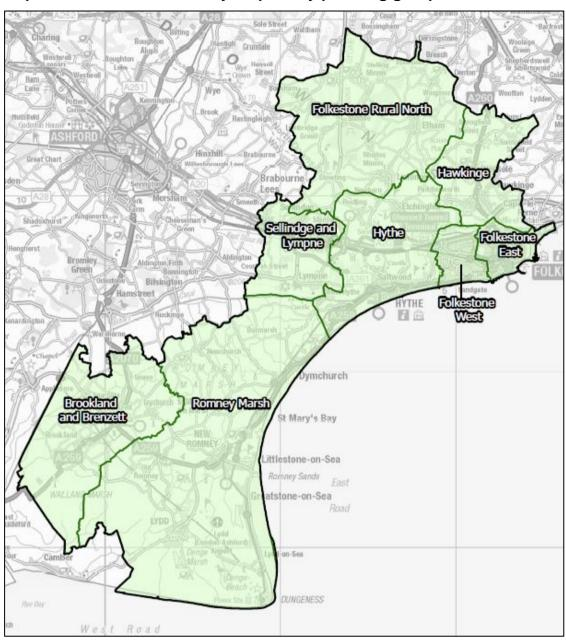
Planning Group	By 2023-24	By 2024-25	By 2025-26	By 2026-27	Between 2027-2030	Post 2031
Whitfield and North Dover				Expansion of Whitfield Aspen Satellite by 1FE		New 2FE primary school in Whitfield
Dover East					0.3FE expansion of Guston CE Primary School	
Aylesham		Up to 1FE additional provision in Aylesham				
Sandwich and Eastry					1FE Sandwich planning group	
Dover Non- selective					2FE at Dover Christ Church academy	

7.10 Folkestone and Hythe

District commentary

- The birth rate in Folkestone and Hythe has risen 2 points from the previous year, being almost in line with the County average. The number of recorded births in the followed the same trend rising by 40 from the previous year.
- We forecast a significant surplus of primary school places across the District throughout the Plan period. Within the secondary sector, we forecast a small deficit of non-selective secondary school places in both Folkestone and Hythe and Romney Marsh 3-4 years.
 Following 2025-26 the rolls start to fall and a surplus of non-selective places resumes across the District.
- The adopted Core Strategy (2022) sets out a long-term vision for the District from 2019/20 to 2036/37. The indicative housing trajectory form the Core Strategy suggest that 13,407 new dwellings could be delivered in the period 2019/20 to 2036/37. With Otterpool Park accounting for 5,593 of these dwellings. This would be an average of 745 per annum. During the period 2010/11 to 2019/20 an average of 323 homes were completed per annum (Kent Analytics Statistical Bulletin January 2022.
- Plans for the Garden Town at Otterpool Park continue to progress. The level of development would require significant educational infrastructure across not only primary and secondary phases but also early years and specialist provision. We continue to work with the District Council and the promoter of the site to identify how and when new provision will be required.

Map of the Folkestone and Hythe primary planning groups



Folkestone and Hythe primary schools by planning group

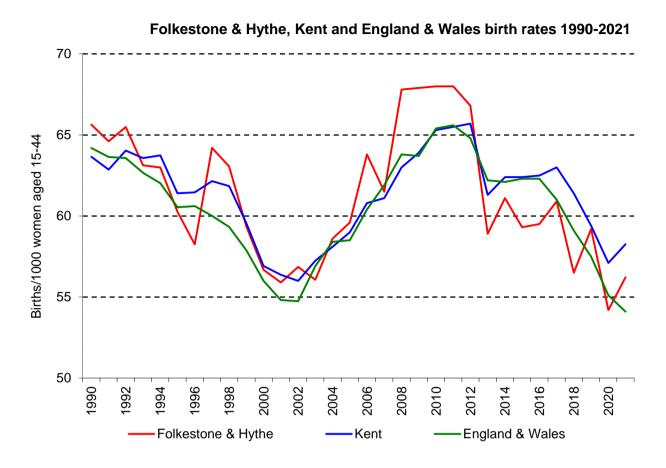
Planning Groups	School	Status			
	Castle Hill Community Primary School	Community			
	Christ Church CE Academy	Academy			
	Folkestone Primary Academy	Academy			
	Martello Primary School	Academy			
Folkestone East	Mundella Primary School	Academy			
Folkestone East	St. Eanswythe's CE Primary School	Academy			
	St. Mary's CE Primary Academy (Folkestone)	Academy			
	St. Peter's CE Primary School (Folkestone)	Voluntary Controlled			
	Stella Maris RC Primary School	Academy			
	All Souls' CE Primary School	Academy			
	Cheriton Primary School	Foundation			
Folkestone West	Harcourt Primary School	Foundation			
	Morehall Primary School	Academy			
	Sandgate Primary School	Community			

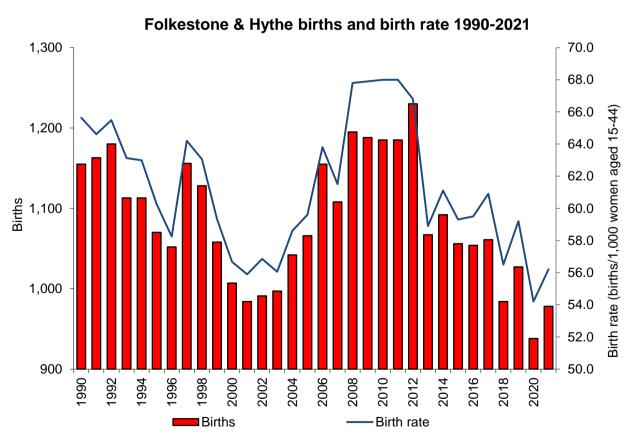


Planning Groups	School	Status			
	St. Martin's CE Primary School (Folkestone)	Voluntary Controlled			
	Churchill School (Hawkinge)	Foundation			
Hawkinge	Hawkinge Primary School	Foundation			
	Selsted CE Primary School	Voluntary Controlled			
	Bodsham CE Primary School	Voluntary Controlled			
	Elham CE Primary School	Voluntary Aided			
Folkestone Rural North	Lyminge CE Primary School	Voluntary Controlled			
	Stelling Minnis CE Primary School	Voluntary Controlled			
	Stowting CE Primary School	Voluntary Controlled			
	Hythe Bay CE Primary School	Voluntary Controlled			
	Palmarsh Primary School	Community			
Hythe	Saltwood CE Primary School	Voluntary Aided			
	Seabrook CE Primary School	Voluntary Controlled			
	St. Augustine's RC Primary School (Hythe)	Voluntary Aided			
Collindge and Lympha	Lympne CE Primary School	Voluntary Controlled			
Sellindge and Lympne	Sellindge Primary School	Community			
	Dymchurch Primary School	Academy			
Pompov Morob	Greatstone Primary School	Foundation			
Romney Marsh	Lydd Primary School	Academy			
	St. Nicholas CE Primary Academy	Academy			
Brookland and Brenzett	Brenzett CE Primary School	Academy			
DIOUNIANU ANU DIENZEU	Brookland CE Primary School	Voluntary Controlled			

Birth rate and birth analysis

The charts below set out the birth rates for the District and the number of recorded births.







Folkestone and Hythe Analysis

Primary - Year R surplus/deficit capacity if no further action is taken

Planning Group name	2021-22 capacity	2021-22 (A)	2022-23 (F)	2023-24 (F)	2024-25 (F)	2025-26 (F)	2026-27 (F)	2027-28 (F)	2028-29 (F)	2029-30 (F)	2030-31 (F)	2031-32 (F)	2031-32 capacity
Folkestone East	373	38	62	51	75	64	68	70	72	74	75	77	373
Folkestone West	285	52	44	27	19	29	29	27	25	23	21	20	255
Hawkinge	135	20	33	39	43	32	32	33	33	33	32	32	135
Folkestone Rural North	93	16	11	24	23	21	22	22	23	23	24	24	93
Hythe	155	26	8	-4	23	12	13	9	9	8	8	8	140
Sellindge and Lympne	60	10	0	-3	- 5	-10	-10	-10	-10	-10	-10	-10	60
Romney Marsh	187	32	47	59	61	62	64	66	67	68	70	71	187
Brookland and Brenzett	35	16	13	12	11	12	12	12	12	13	13	13	35
Folkestone and Hythe	1,323	210	219	204	250	221	230	228	230	232	233	235	1,278

Secondary - Year 7 Surplus/Deficit Capacity if No Further Action is Taken

Planning Group name	2021-22 capacity	2021-22 (A)	2022-23 (F)	2023-24 (F)	2024-25 (F)	2025-26 (F)	2026-27 (F)	2027-28 (F)	2028-29 (F)	2029-30 (F)	2030-31 (F)	2031-32 (F)	2031-32 capacity
NS - Folkestone and Hythe	685	81	-28	-16	-15	2	22	18	20	23	24	55	625
NS - Romney Marsh	180	-21	-8	-14	-10	-12	8	11	-8	5	14	17	180
SG - Folkestone and Hythe District	330	-19	36	43	43	51	61	59	57	60	63	76	330

Primary District Commentary

We forecast a significant surplus of Year R places over the Plan period with 16% surplus in 2023-24 rising to 19.5% in 2024-25. Some planning groups forecast to see over one quarter of their Year R capacity vacant in the coming years.

As schools are primarily funded on the number of pupils on roll, low Year R numbers will impact on future budgets with some schools choosing to reduce their published admissions numbers. If required, we will work with schools both maintained by KCC and those led by academy trusts to reduce pupil admission numbers in areas of significant surplus places from 2023-24 onwards.

Folkestone West and Folkestone East Planning Groups

The Folkestone East and West planning groups cover the Town. Forecasts suggest that there will be significant surplus places across both planning groups throughout the Plan period. There is land and developer contributions for a new 2FE primary school at Shorncliffe Heights (Folkestone West). Given the forecast level of surplus places, it is unlikely this will come forward in this decade.

Sellindge and Lympne Planning Group

Current forecasts are showing a small deficit of Year R places from 2023-24 onwards. If required, Sellindge Primary School will increase their published admissions number to accommodate the additional pupils.

Romney Marsh Planning Group

Forecasts suggest a significant surplus of Year R places throughout the plan period. The District's Core Strategy provides for just under 600 new homes in the Romney Marsh planning group which in the longer-term will begin to reduce the surplus capacity. In the short to medium term, we will work with schools in the planning group to manage the high levels of surplus primary school places forecast.

Hythe Planning Group

We forecast fewer a small deficit of Year R places in 2023-24. This is due to Hythe Bay Church of England Primary School reducing their PAN by 15 places from September 2022. This was supported by KCC as there were significant surplus places in the planning group that was difficult for school to manage. This is only short term pressure, as from 2024-25 we forecast surplus places for the remainder of the plan period.

Secondary District Commentary

There are three planning groups within Folkestone and Hythe District (See appendix 13.2 for the non-selective and selective planning group maps). Two planning groups are non-selective (Folkestone and Hythe, Romney Marsh), one selective. The commentary below outlines the forecast position for each of the planning groups.

Folkestone and Hythe Non-Selective Planning Group

There are three schools in the Folkestone and Hythe non-selective planning group: Brockhill Park Performing Arts College, Folkestone Academy and The Turner Free School.

Forecasts suggest there will be a small deficit of Year 7 places in, 2022-23, 2023-24 and 2024/25. The forecast deficit during that period is due to Folkestone Academy reducing their published admissions number by 60 places from the 2022-23 academic year. The Turner Schools Trust (sponsors of Folkestone Academy and The Turner Free School) will offer additional places should the need arise.



Romney Marsh Non-Selective Planning Group

There is one non-selective school in the planning group: The Marsh Academy.

Forecasts suggest there could be a small deficit of Year 7 places in some years across the Plan period. As the Academy prioritises the admission of pupils who reside in the district, we anticipate there will be sufficient places for local pupils to be admitted whilst those travelling from further afield will be eased back into more local schools. We will work with the Marsh Academy to manage this.

Folkestone and Hythe Selective Planning Group

There are two selective schools in the District: Folkestone Girls Grammar and Harvey Grammar. Forecasts suggest there will be sufficient Year 7 places available throughout the Plan period.

Planned Commissioning – Folkestone and Hythe

Planning	By	By	By	By	Between	Post 2031
Group	2023-24	2024-25	2025-26	2026-27	27-30	
Folkestone West Primary						2FE new provision in Shorncliffe

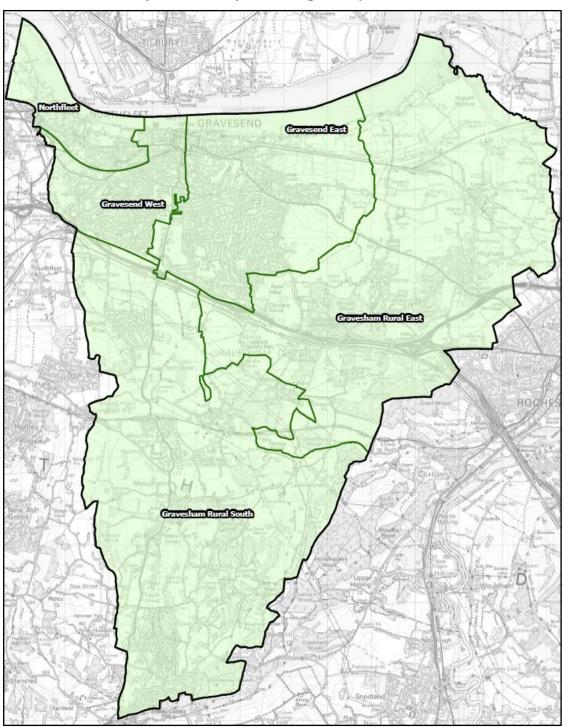


7.11 Gravesham

Borough Summary

- The Gravesham birth rate and number of births have fallen sharply since 2019, but are still above the county and national figures.
- Forecasts indicate that there are sufficient Year R places across the Primary planning groups.
- Demand for non-selective Secondary provision in Gravesham continues to increase, necessitating additional capacity. Selective secondary school rolls are also forecast to increase.
- The current Gravesham Borough Council Local Plan (adopted September 2014), states an intention to build 6,170 dwellings between 2011 to 2028. About 20% of the Ebbsfleet Development Corporation area is sited in Gravesham. During the 5-year period 2013-18 a total of 1,023 houses were completed with an average of 205 per annum.
- Prior to the Covid pandemic, a significant factor to primary and secondary demand in Gravesham Borough, was the migration from urban centres in Greater London to locations such as Gravesham Borough. Migration reduced significantly during the pandemic, but it is not unreasonable to suggest that post Covid, migration will pick up, possibly to pre-Covid levels.

Gravesham Primary Schools by Planning Group



Planning Group	School	Status
	Chantry Community Academy	Academy
	Holy Trinity CE Primary School (Gravesend)	Academy
	Kings Farm Primary School	Community
	Riverview Infant School	Academy
Gravesend East	Riverview Junior School	Academy
Graveseriu Last	Singlewell Primary School	Community
	St. John's RC Primary School (Gravesend)	Academy
	Tymberwood Academy	Academy
	Westcourt Primary School	Academy
	Whitehill Primary School	Academy

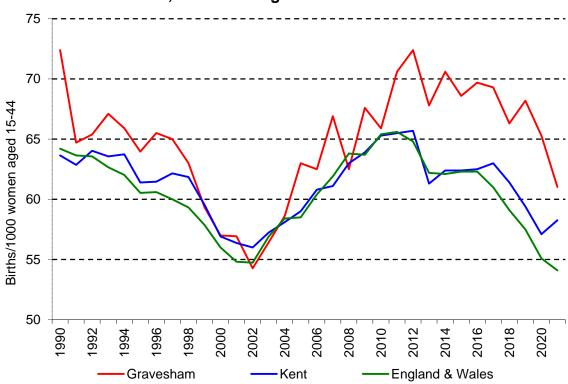


Planning Group	School	Status
	Cecil Road Primary School	Community
	Copperfield Academy	Academy
	Painters Ash Primary School	Community
Gravesend West	Saint George's CE Primary School (Gravesend)	Academy
Gravesend west	Shears Green Infant School	Academy
	Shears Green Junior School	Community
	Springhead Park Primary School	Free
	Wrotham Road Primary School	Academy
	Lawn Primary School	Community
Northfleet	Rosherville CE Primary Academy	Academy
Northieet	St. Botolph's CE Primary School (Gravesend)	Academy
	St. Joseph's RC Primary School (Northfleet)	Academy
Gravesham Rural East	Higham Primary School	Community
Gravesham Rurai East	Shorne CE Primary School	Academy
	Cobham Primary School	Community
	Culverstone Green Primary School	Academy
Gravesham Rural South	Istead Rise Primary School	Academy
	Meopham Community Academy	Academy
	Vigo Village School	Community

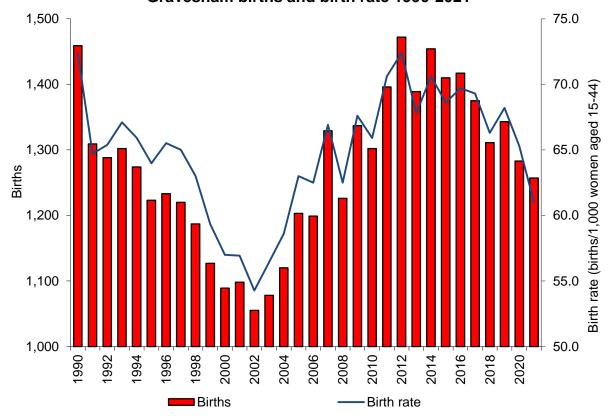
Birth Rate and Birth Analysis

The charts below set out the birth rates for the Borough and the number of recorded births.





Gravesham births and birth rate 1990-2021





Gravesham Forecasts

Primary - Year R Surplus/Deficit Capacity if No Further Action is Taken

Planning Group name	2021-22 capacity	2021-22 (A)	2022-23 (F)	2023-24 (F)	2024-25 (F)	2025-26 (F)	2026-27 (F)	2027-28 (F)	2028-29 (F)	2029-30 (F)	2030-31 (F)	2031-32 (F)	2031-32 capacity
Gravesend East	682	61	119	85	106	116	119	125	129	132	134	136	682
Gravesend West	444	52	44	94	104	85	85	89	90	93	95	96	474
Northfleet	140	4	14	5	-2	0	-3	-3	-4	-3	-2	-2	140
Gravesham Rural East	60	0	0	-11	-2	-7	-7	-7	-8	-8	-8	-8	60
Gravesham Rural South	180	12	7	24	8	8	9	11	13	15	16	18	180
Gravesham	1,506	129	183	196	214	202	203	214	221	228	235	241	1,536

Secondary - Year 7 Surplus/Deficit Capacity if No Further Action is Taken

Planning Group name	2021-22 capacity	2021-22 (A)	2022-23 (F)	2023-24 (F)	2024-25 (F)	2025-26 (F)	2026-27 (F)	2027-28 (F)	2028-29 (F)	2029-30 (F)	2030-31 (F)	2031-32 (F)	2031-32 capacity
Gravesham and Longfield Non-Selective	1,324	-14	35	-110	-50	-93	-110	-123	-139	-110	-76	-62	1,340
Gravesham and Longfield Selective	420	-28	-5	-61	-35	-54	-57	-61	-67	-59	-48	-46	420

Primary District commentary

Recent forecasts have indicated a stabilisation of demand that leaves a surplus of Year R capacity across the Borough. However locally, Gravesham Rural East and Northfleet planning groups indicate small deficits from September 2023.

The surplus figures for Years R-6 reflect similar trends. Though some action is required for further growth in specific areas of the Borough. For other planning areas within the Borough, we acknowledge surpluses could possibly lead to individual schools facing viability issues, if their intakes are significantly reduced for a prolonged period. KCC is working with schools primarily in the planning groups of Gravesham East and West to monitor the situation and to take mitigating action where necessary.

Gravesham is expected to publish a new local plan within the next two years. In addition to that, new housing development on the Northfleet Embankment and Gravesend Canal Basin will see demand for Primary School places increase. To support the growth in the Northfleet Embankment area, KCC will be commissioning additional provision by relocating and enlarging Rosherville Church of England Academy onto a new site.

New housing in the Coldharbour area will generate additional need for Year R places. This will be accommodated within the second FE of primary provision at Saint George's CE School.

Northfleet Planning Group

The planning group indicates a small deficit every year. This will largely be managed by using capacity in adjacent planning groups that show a surplus, such as Gravesend West.

In addition, new housing at the Harbour Village and Cable Wharf developments will require new provision. Rosherville Church of England Academy has a PAN of 20. This will be increased initially to 1FE and then to 2 FE as required, and a new school will be built a short distance away from the existing school, on the site of the old Rosherville Gardens.

Gravesham Rural East Planning Group

The planning group indicates a small deficit every year. Expansion of schools in the planning group is not considered viable, because it would create surpluses that could affect other schools' abilities to manage their budgets. The deficits will largely be managed by using capacity in adjacent planning groups that show a surplus, such as Gravesend East.

Secondary District Commentary

There is one selective and one non-selective planning groups that covers the Gravesham area. See appendix 13.2 for the secondary planning group maps.

Gravesham and Longfield Non-Selective Planning Group

There are seven schools in the Gravesham and Longfield non-selective planning group: Longfield Academy, Meopham School, Northfleet Technology College, Northfleet School for Girls, Thamesview School, Saint George's CE School and Saint John's Catholic Comprehensive School.

The planning group is in deficit for the whole of the planning period, peaking in 2028, where it reaches nearly 5FE. The deficit fluctuates from 2023 where it will require 4FE of provision, then falls to 2FE for 2024. From 2025, the deficit increases every year up to 2030.



For 2023-24 KCC will commission a further permanent 1FE at Thamesview School. An additional 2FE will be required for 2024, and feasibilities are underway.

Longer term, KCC may need to consider 2FE of new provision for 2027, but this remains under review depending on the results of the Gravesham Local Plan. KCC will monitor the forecasts as the new Gravesham Local Plan becomes clear.

Gravesham and Longfield Selective Planning Group

There are two schools in the Gravesham and Longfield selective planning group: Gravesend Grammar School and the Mayfield Grammar School.

Demand is forecast to be steady, but in deficit throughout the forecasting period. The deficit is about 2FE for the Plan period.

Following expansions to Mayfield Grammar School and the ongoing expansion of Gravesend Grammar School, both Gravesham Grammar Schools are at their capacity and cannot be expanded further. Therefore, this demand, will need to be managed across Borough boundaries. No new grammar schools can be built according to current government legislation.

Special Educational Needs

Demand for special school places, for all categories remains high. KCC needs to commission a new 250 place special school for Profound Severe and Complex Needs in 2025. A site has been identified in Sevenoaks District and feasibility studies are underway.

Given the nature of Special Schools and the distances that students travel to receive an appropriate education, the provision is being designed to cater for students in the whole North Kent area.

It is anticipated that Springhead Park Primary School will provide 15 primary SLCN places, for 2023-24 through the establishment of a Specialist Resource Provision.

Planned Commissioning – Gravesham

Planning Group	By 2023-24	By 2024-25	By 2025-26	By 2026-27	Between 27- 30	Post 2031
Northfleet		0.3FE (10 additional permanent places) at Rosherville CE Academy		1FE at Rosherville CE Academy		
Gravesham and Longfield Non- Selective	1FE permanent expansion Thamesview School	2 FE permanent expansion Thamesview School			2FE new provision	
Gravesham West		1FE expansion at St George's Primary provision				
Specialist Resourced	15 Place SLCN at					



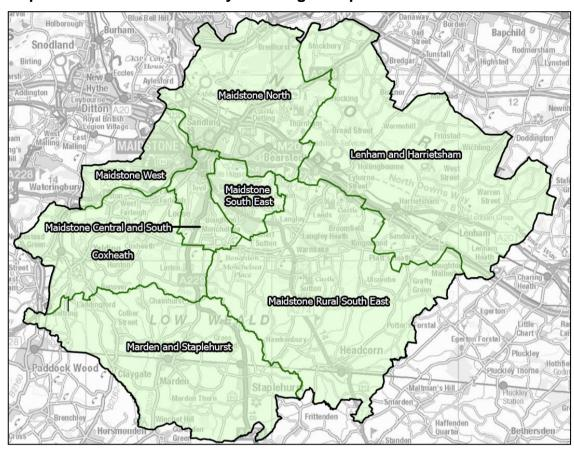
Planning Group	By 2023-24	By 2024-25	By 2025-26	By 2026-27	Between 27- 30	Post 2031
Provision	Springhead Park Primary					

7.12 Maidstone

Borough commentary

- The birth rate in Maidstone dropped sharply in 2019 and 2020, in line with the County and National trend. However, the birth rates and the number of births increased significantly in 2021.
- We forecast sufficient primary school places across the Borough throughout the Plan period. However, there is pressure for places forecast within some planning groups. Within the secondary sector, we forecast a pressure for places in both the non-selective and selective sectors.
- Maidstone Borough Council Local Plan was formally adopted in October 2017, setting out the scale and location of proposed development up to 2031. The Borough is planning for around 17,500 dwellings or just under 900 per annum. During the 5 year period 2015-16 to 2019-20 a total of 6084 houses were completed which is an average of 1216.80 per year and is above the 900 average required. However, it is worth noting that the average housing delivery was significantly below the required level during the initial years of the Plan period. The Borough undertook a review of its Local Plan that was submitted to the Secretary of State for independent examination on Thursday 31 March 2022; the review identifies further locations for additional housing growth that is not included within the forecasts presented.

Map of the Maidstone Primary Planning Groups



Maidstone Primary Schools by Planning Group

Planning Groups	School	Status
	Archbishop Courtenay CE Primary School	Academy
Maidstone Central and South	Boughton Monchelsea Primary School	Community
Maidstone Central and South	Loose Primary School	Community
	South Borough Primary School	Academy
	Tiger Primary School	Free
	Bearsted Primary Academy	Free
	Bredhurst CE Primary School	Voluntary Controlled
	Madginford Primary School	Community
	North Borough Junior School	Community
Maidstone North	Roseacre Junior School	Foundation
Maidstoffe North	Sandling Primary School	Community
	St. John's CE Primary School (Maidstone)	Academy
	St. Paul's Infant School	Community
	Thurnham CE Infant School	Voluntary Controlled
	Valley Invicta Primary School at East Borough	Academy
	Allington Primary School	Academy
	Barming Primary School	Academy
	Brunswick House Primary School	Community
Maidstone West	Jubilee Primary School	Free
ivialustoffe vvest	Palace Wood Primary School	Community
	St. Francis' RC School	Voluntary Aided
	St. Michael's CE Infant School	Voluntary Controlled
	St. Michael's CE Junior School	Voluntary Controlled



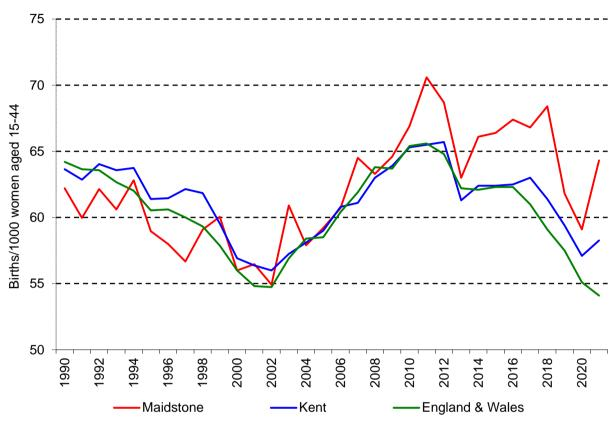
Planning Groups	School	Status
	West Borough Primary School	Community
	Greenfields Community Primary School	Community
	Holy Family RC Primary School	Academy
	Langley Park Primary Academy	Academy
Maidstone South East	Molehill Primary Academy	Academy
Maidstone South East	Oaks Primary Academy	Academy
	Park Way Primary School	Community
	Senacre Wood Primary School	Community
	Tree Tops Primary Academy	Academy
	Harrietsham CE Primary School	Voluntary Controlled
Lenham and Harrietsham	Hollingbourne Primary School	Community
Lennam and Hametsham	Lenham Primary School	Community
	Platts Heath Primary School	Community
	Coxheath Primary School	Community
	East Farleigh Primary School	Community
Coxheath	Hunton CE Primary School	Voluntary Aided
	Yalding St. Peter and St. Paul CE Primary School	Voluntary Controlled
	Laddingford St. Mary's CE Primary School	Voluntary Controlled
	Marden Primary Academy	Academy
Marden and Staplehurst	St. Margaret's Collier Street CE Primary School	Voluntary Controlled
	Staplehurst School	Community
	Headcorn Primary School	Community
	Kingswood Primary School	Community
Maidstone Rural South East	Leeds and Broomfield CE Primary School	Voluntary Controlled
	Sutton Valence Primary School	Community
	Ulcombe CE Primary School	Voluntary Controlled



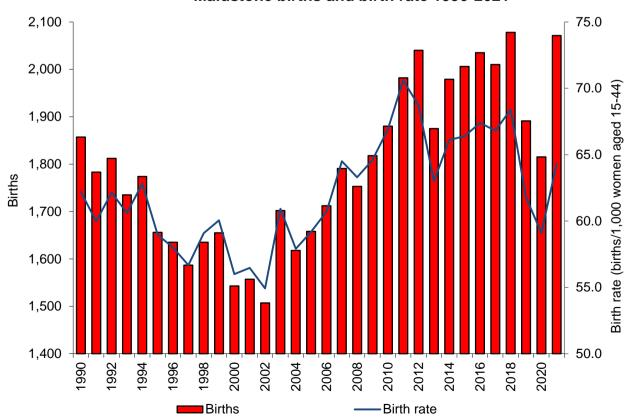
Birth Rate and Births Analysis

The charts below set out the birth rates for the Borough and the number of recorded births.

Maidstone, Kent and England & Wales birth rates 1990-2021



Maidstone births and birth rate 1990-2021





Maidstone Forecasts

Primary - Year R Surplus/Deficit Capacity if No Further Action is Taken

Planning Group name	2021-22 capacity	2021-22 (A)	2022-23 (F)	2023-24 (F)	2024-25 (F)	2025-26 (F)	2026-27 (F)	2027-28 (F)	2028-29 (F)	2029-30 (F)	2030-31 (F)	2031-32 (F)	2031-32 capacity
Maidstone Central and South	285	13	-4	14	15	24	22	22	22	21	20	18	285
Maidstone North	525	15	48	68	59	92	95	100	106	110	114	118	525
Maidstone West	460	9	1	38	61	74	71	71	72	71	71	70	460
Maidstone South East	327	17	6	19	12	44	41	39	37	34	32	29	327
Lenham and Harrietsham	118	25	1	0	13	-13	-15	-17	-18	-19	-21	-22	118
Coxheath	129	0	-36	-31	-51	-65	-68	-70	-71	-74	-75	-76	129
Marden and Staplehurst	145	23	-12	1	-21	-63	-69	-74	-78	-83	-87	-90	145
Maidstone Rural South East	140	16	-10	4	-14	-13	-15	-17	-17	-19	-20	-20	140
Maidstone	2,129	118	-6	114	74	80	61	55	53	41	33	28	2,129

Secondary - Year 7 Surplus/Deficit Capacity if No Further Action is Taken

Planning Group name	2021-22 capacity	2021-22 (A)	2022-23 (F)	2023-24 (F)	2024-25 (F)	2025-26 (F)	2026-27 (F)	2027-28 (F)	2028-29 (F)	2029-30 (F)	2030-31 (F)	2031-32 (F)	2031-32 capacity
Maidstone Non-Selective	1,560	119	-102	-180	-135	-177	-194	-248	-250	-351	-254	-276	1,530
Maidstone and Malling Selective	785	-1	-5	-33	-24	-29	-30	-56	-57	-99	-59	-69	785

Primary District commentary

Overall, forecasts indicate that there will be sufficient places for Year R across the Plan period for the Maidstone district. However, there is pressure for places within the rural planning groups.

We also anticipate additional pressure from permitted developments across the town centre area of Maidstone. There are numerous projects scheduled and on-going to convert retail and office spaces into new residential dwellings under permitted development. This will potentially increase the demand for primary places across the Maidstone town centre area in excess of that indicated in the forecasts.

Maidstone West Planning Group

Housing developments on the Maidstone side of Hermitage Lane will necessitate up to 2FE of additional provision. Land has been secured that would enable a 2FE primary school to be established on a site to the East of Hermitage Lane. Based on the current rate of housing growth it is currently not expected to be required within the Plan period, this will continue to be reviewed as houses are occupied. The location on the boundary between Maidstone and Tonbridge and Malling means that it is important to consider demand arising from housing growth local to the site in both Maidstone North and East Malling when anticipating the timing of the school's establishment.

Lenham and Harrietsham Planning Group

The planning group is initially forecast to be in surplus before moving to deficit from 2025/26. We will monitor the situation carefully to assess whether additional provision is needed, we anticipate that there will be sufficient places in neighbouring planning groups to meet the currently forecast demand. However, we will seek to commission a 1FE expansion of Lenham Primary School should permanent additional places be required post 2025/26.

Marden and Staplehurst Planning Group

The planning group forecast indicates a deficit of 21 places in 2024 that gradually increases to circa 3 FE by the end of the Plan period. We will seek to commission 20 additional places at Marden Primary Academy from September 2024 and up to 40 additional places across other schools within the planning group by September 2025.

Coxheath Planning Group

There is initially a deficit of around 1 FE which increases to over 2 FE for the remainder of Plan period. The number of completions of new houses within the Coxheath area has been high in recent years, with more school aged children moving into the new homes than in some other new housing developments; this has generated increased demand for school places. There is a potential that the pace of housebuilding may slow, or the profile of new occupants may change as the developments move to a new phase; we will however ensure that there is a place for every child, although this may be challenging to achieve. We will seek to expand schools within the area that currently have a PAN of less than 1FE, in addition we will seek a full 1FE expansion of an existing school alongside temporary provision to ensure sufficient places.

Maidstone Rural South East Planning Group

The planning group is initially forecast to have a small surplus before moving to deficit of around 0.5 FE from 2024/25. We will monitor the situation carefully to assess whether additional provision is needed, however, we anticipate that there will be sufficient places in neighbouring planning groups to meet the demand.



Secondary District Commentary

There are two planning groups which are within Maidstone Borough, one non-selective and one selective (See appendix 12.2 for the non-selective and selective planning group maps). The commentary below outlines the forecast position for each of the planning groups.

Maidstone Non-Selective Planning Group

There are eight schools in the Maidstone non-selective planning group: Cornwallis Academy, The Lenham School, Maplesden Noakes School, New Line Learning Academy, School of Science and Technology, St. Augustine Academy, St. Simon Stock Catholic School and Valley Park School.

The planning group is in deficit throughout the Plan period, with initial fluctuation between a 180 place deficit in 2023-24, that drops to 135 in 2024-35 before returning to circa 6 FE. The longer-term forecast suggests that the deficit will increase as the Plan period progresses.

In recent years, schools within this planning group have admitted over PAN, creating additional capacity. We anticipate this pattern to continue and will accommodate some of the forecast deficit. However, up to 90 places temporary places via bulges provision within the existing Secondary schools will be needed to meet the demand for places in during the initial years.

In the medium term, it will be necessary to commission up to 3 FE of permanent provision from 2025-26 in existing Secondary schools to meet the ongoing demand within planning group. In the longer term we anticipate the need for the establishment of a new secondary school from 2027 and will seek to work with partners, including the DfE, to identify an appropriate location within the Borough over the coming year.

Maidstone and Malling Selective Planning Group

There are four schools in the Maidstone selective planning group: Invicta Grammar School, Maidstone Grammar School for Girls and Oakwood Park Grammar School.

The forecasts for the planning group indicate that there will be a deficit of Year 7 places from 2023-24 and through the Plan period. To meet the demand for Year 7 places we have commissioned a 1 FE expansion of Maidstone Grammar School for Girls school from September 2023-24. In the longer term it may be necessary to expand an existing school by 1 FE. This will be dependent on the pace and school of housing development.

Planned Commissioning - Maidstone

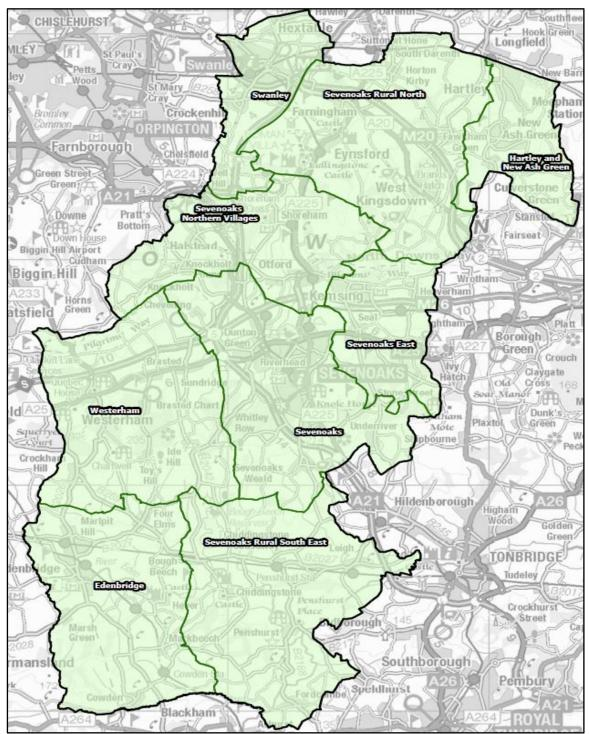
Planning Group	By 2023-24	By 2024-25	By 2025-26	By 2026-27	Between 27- 30	Post 2031
Maidstone West					New 2FE School on East of Hermitage Lane	
Lenham and Harrietsham Planning Group				1 FE permanent expansion of existing school		
Marden and Staplehurst		20 Places at Marden Primary Academy	Up to 40 permanent Places			
Coxheath	6 places at Yalding CoE Primary School	Up to 50 temporary places	1 FE permanent expansion of existing school Up to 30 temporary places	1FE permanent expansion of existing school		
Maidstone Non- Selective Planning Group	Up to 90 temporary Year 7 places in existing schools	Up to 90 temporary Year 7 places in existing schools	Up to 3 FE expansion within existing schools		Establishment of new 6FE secondary school	
Maidstone and Malling Selective Planning Group				1 FE permanent expansion of existing school		

7.13 Sevenoaks

District Summary

- The birth rate in Sevenoaks declined from 2018 to 2020, albeit the rate was above the County and National averages. In 2021 the rate rose considerably and returned near to the 2018 rate. The number of births has followed a similar pattern with a drop from 2018, before a recovery in 2021.
- There are surplus Year R places in the district across the Plan period. KCC will seek
 to establish local admission arrangements to enable schools to manage numbers,
 where surpluses may appear excessive.
- Sevenoaks District Council is expected to publish a new local plan over the next 18 months that will indicate building a significant number of new dwellings in the years up to 2035. Prior to the publication of the new plan, new housing development sites are being identified with one legacy site (Fort Halstead) being progressed before the new plan is published. Another site has also been identified in Sevenoaks Quarry. Both Fort Halstead and Sevenoaks Quarry sites have the potential for a new Primary School if the demand for new provision indicates a need.
- The Sevenoaks and Borough Green Non-Selective Planning Group is forecast to have a deficit of Year 7 secondary places throughout much of the Plan period, although the deficit tails off towards the end of the period.
- The Dartford and Swanley Non-Selective group is forecast to have sufficient Year 7
 places until September 2025 when a small deficit (fewer than 10 places) is identified
 for two years. In 2027, the demand accelerates and persists for every subsequent
 year.
- The West Kent Selective group is forecast to move from a deficit up to 2FE throughout much of the Plan period to small surpluses from 2030 onwards.

Map of the Sevenoaks Primary Planning Groups



Sevenoaks Primary Schools by Planning Group

Planning group	School	Status		
	Crockenhill Primary School	Community		
	Downsview Community Primary School	Community		
	Hextable Primary School	Community		
Swanley	High Firs Primary School	Community		
	Horizon Primary Academy	Academy		
	St. Bartholomew's RC Primary School	Voluntary Aided		
	St. Mary's CE Primary School (Swanley)	Voluntary Aided		
	St. Paul's CE Primary School	Voluntary Controlled		

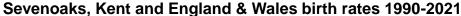


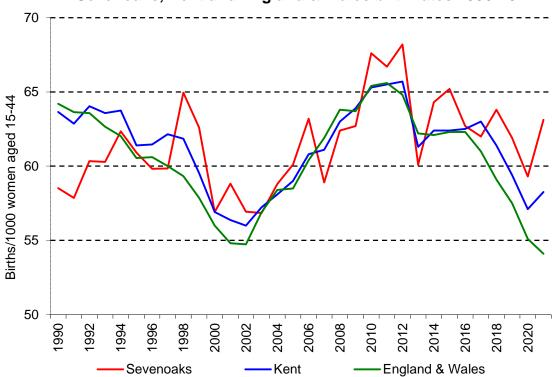
Planning group	School	Status		
	Anthony Roper Primary School	Foundation		
Sevenoaks Rural North	Fawkham CE Primary School	Voluntary Controlled		
Sevendaks Rurai North	Horton Kirby CE Primary School	Academy		
	West Kingsdown CE Primary School	Voluntary Controlled		
	Hartley Primary Academy	Academy		
Hartley and New Ash Green	New Ash Green Primary School	Community		
	Our Lady of Hartley RC Primary School	Academy		
	Halstead Community Primary School	Academy		
Cavanagla Northarn Villagaa	Otford Primary School	Community		
Sevenoaks Northern Villages	Shoreham Village School	Community		
	St. Katharine's Knockholt CE Primary School	Voluntary Aided		
	Kemsing Primary School	Community		
Sevenoaks East	Seal CE Primary School	Voluntary Controlled		
	St. Lawrence CE Primary School	Voluntary Controlled		
	Amherst School	Academy		
	Chevening St. Botolph's CE Primary School	Voluntary Aided		
	Dunton Green Primary School	Community		
	Lady Boswell's CE Primary School	Voluntary Aided		
Sevenoaks	Riverhead Infant School	Community		
	Sevenoaks Primary School	Community		
	St. John's CE Primary School (Sevenoaks)	Voluntary Controlled		
	St. Thomas' RC Primary School (Sevenoaks)	Academy		
	Weald Community Primary School	Community		
	Churchill CE Primary School (Westerham)	Voluntary Controlled		
Westerham	Crockham Hill CE Primary School	Voluntary Controlled		
vvesternam	Ide Hill CE Primary School	Voluntary Aided		
	Sundridge and Brasted CE Primary School	Voluntary Controlled		
	Edenbridge Primary School	Academy		
Edenbridge	Four Elms Primary School	Community		
	Hever CE Primary School	Voluntary Aided		
	Chiddingstone CE School	Academy		
Sevenoaks Rural South East	Fordcombe CE Primary School	Academy		
Sevendaks Rufai South East	Leigh Primary School	Community		
	Penshurst CE Primary School	Voluntary Aided		



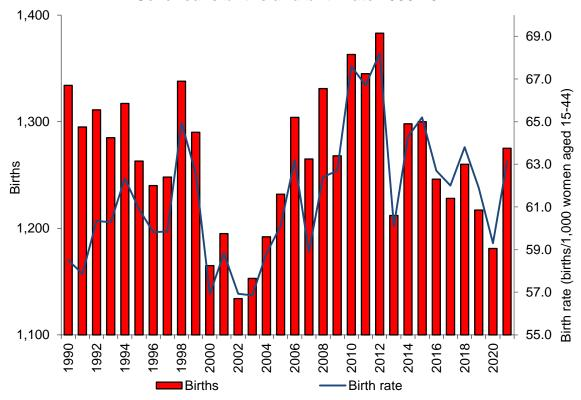
Birth Rate and Births Analysis

The charts below set out the birth rates for the district and the number of recorded births.





Sevenoaks births and birth rate 1990-2021





Sevenoaks Forecasts

Primary - Year R Surplus/Deficit Capacity if No Further Action is Taken

Planning Group name	2021-22 cap acit v	2021-22 (A)	2022-23 (F)	2023-24 (F)	2024-25 (F)	2025-26 (F)	2026-27 (F)	2027-28 (F)	2028-29 (F)	2029-30 (F)	2030-31 (F)	2031-32 (F)	2031-32 cap acit V
Swanley	305	19	23	5	45	22	20	19	16	15	15	15	305
Sevenoaks Rural North	135	25	17	20	21	-3	-2	0	2	5	7	10	120
Hartley and New Ash Green	150	1	-3	21	28	0	3	7	11	15	20	24	150
Sevenoaks Northern Villages	130	36	35	38	40	36	35	35	34	35	37	38	130
Sevenoaks East	102	20	10	18	24	7	7	6	6	6	6	7	102
Sevenoaks	390	56	32	53	100	86	81	77	72	68	64	60	390
Westerham	117	42	28	29	31	34	33	33	33	32	32	31	117
Edenbridge	135	49	-7	-6	16	-4	-4	-5	-5	-6	-7	-7	105
Sevenoaks Rural South East	83	14	24	13	11	19	19	19	19	20	20	20	83
Sevenoaks	1,547	262	160	191	317	197	194	192	190	191	195	198	1,502

Secondary - Year 7 Surplus/Deficit Capacity if No Further Action is Taken

Planning Group name	2021-22 cap acit v	2021-22 (A)	2022-23 (F)	2023-24 (F)	2024-25 (F)	2025-26 (F)	2026-27 (F)	2027-28 (F)	2028-29 (F)	2029-30 (F)	2030-31 (F)	2031-32 (F)	2031-32 cap acit y
Dartford and Swanley Non-Selective	1,200	9	41	9	40	-6	-9	-45	-88	-103	-123	-87	1,260
Sevenoaks and Borough Green Non- Selective	585	-50	-31	-1	-27	13	-22	2	7	-26	9	40	610
West Kent Selective	1,265	-19	-63	-39	-15	0	-53	-28	-2	-48	13	59	1,235

Primary District commentary

The Year R forecast indicates that no additional new Primary capacity is needed. If the levels of surplus forecast persist it could lead to individual schools facing viability issues, if their intakes are significantly reduced for a prolonged period. KCC is working with schools across the district to monitor the situation and to take mitigating action where necessary.

However, forecasts do not take into account the housing development that Sevenoaks District Council (SDC) has approved, prior to the publication of its new Local Plan, and that the new Sevenoaks District Local Plan is due. Two sites in Fort Halstead and Sevenoaks Quarry will create demand for Primary places. KCC is in discussion with Sevenoaks District Council on how best to accommodate this.

Where there is the potential for demand to overtop capacity, for example, in Edenbridge, such demand currently looks as if it can be accommodated in adjacent planning groups. This situation will be monitored and may be re-assessed following publication of the Local Plan.

Sevenoaks Rural North

There is currently a surplus for September 2023 and 2024, but this becomes a small deficit for years 2025 and 2027. Locally, the primary schools in the planning group would have the capacity to take additional numbers through bulge or temporary expansion, if required.

Edenbridge Planning Group

There will be a small deficit in Year R places over the next three years in the Edenbridge planning group. The capacity of the primary schools in the planning group have recently been reduced and so capacity could be rapidly increased should this become necessary.

Secondary District Commentary

There are two non-selective and one selective Secondary planning groups that are fully or partially within Sevenoaks District. Planning groups are determined by a variety of factors, including established pupil to school travel patterns and means that in many cases it is appropriate for planning group to cross district or borough boundaries to reflect travel to school patterns in those areas. See appendix 13.2 for the secondary planning group maps.

Sevenoaks has a traditional had a shortfall in capacity for both selective and non-selective with a number of students who are resident in Sevenoaks, with students travelling out of the district to attend selective or faith education. However, in 2021 the completion of the new satellite of Tunbridge Wells Grammar School for Boys provided both boys and girls (via the existing Weald of Kent Grammar School satellite) grammar places on the Wildernesse Site in Sevenoaks.

Dartford and Swanley Non-Selective Planning Group

There are seven schools in the Dartford and Swanley non-selective planning group: Dartford Science and Technology College, Ebbsfleet Academy, Inspiration Academy, Leigh Academy, Orchards Academy, Stone Lodge School and Wilmington Academy.

Demand remains manageable without any intervention until 2027, when the demand will be at least 1.5FE. This demand increases to 3FE for subsequent years. The new secondary school, Stone Lodge School, which opened in September 2019 is now admitting the full 8FE in the lower year groups.

A new all-ability secondary school, within the Ebbsfleet Garden City development (on the Alkerden campus), is due to open in September 2024, initially offering 4FE of non-selective provision. This school is being commissioned to provide places for the increased student population, primarily from the new housing. In the medium term, this school will expand to its



maximum capacity of 8FE, the timing of which will be subject to the demand from new housing, but will likely be from 2026.

Sevenoaks and Borough Green Non-Selective Planning Group

There are three schools in the Sevenoaks and Borough Green non-selective planning group: Knowle Academy, Wrotham School and Trinity School.

Forecasts indicate fluctuating demand for Year 7 places throughout the Plan period, with deficits of just under 1 FE forecast in 2024-25, 2026-27 and 2029-30, but small surpluses in the remaining years. We have commissioned the permanent expansion of Wrotham School to 210 PAN. We will also work with existing schools to offer bulge provision of up to 30 places to meet the deficits indicated.

There is pressure on Year 7 places until 2027. This fluctuates between 0 and 1FE for the duration of the forecast period. The reason for this demand is twofold. Firstly, it is a consequence of the rising primary school rolls from previous years in Sevenoaks district. Secondly, the amount of capacity available outside Sevenoaks district (Surrey and East Sussex) has been reducing over the last few years.

There are three issues in this planning group that need to be carefully managed. The first is the issue of the Local Plan, which has been explained above. The second is that KCC has concerns about whether sufficient funding will be made available to build or expand secondary provision. This is because Sevenoaks District Council is a CIL charging authority. New school funding via Section 106 funding and CIL does not provide sufficient funding to meet the costs of a new school. The third issue is linked to the second, in that suitable sites for a new secondary school are challenging to identify; or if available, are not in the best place to manage existing or new demand.

However, should the Sevenoaks Local Plan be agreed in the near future, additional housing will see this need increase. Feasibility studies are being undertaken to ensure the Council can react if this happens. No decision can be made until the Local Plan is published, but it is possible that the solution lies in Edenbridge where there is a site that could be available for a new secondary school.

West Kent Selective Planning Group

There are six schools in the planning group: Judd School, Tonbridge Grammar School, Weald of Kent Grammar School, Skinners' School, Tunbridge Wells Girls' Grammar School and Tunbridge Wells Grammar School for Boys.

The forecast indicates that there will be fluctuating deficits across all baring the final 2 years of the forecast period. It is anticipated that these forecast deficits will be met through commissioned bulge provision in existing schools where necessary or own admission authorities offering over their PAN. We will keep the need for additional permanent capacity under review.

Special Educational Needs

Demand for special school places, for all categories remains high. KCC needs to commission a new 250 place special school for Profound Severe and Complex Needs in 2025. A site has been identified in Sevenoaks District and feasibility studies are underway.

Given the nature of Special Schools and the distances that students travel to receive an appropriate education, the provision is being designed to cater for students in the whole North Kent area.



It is acknowledged that there are no Specialist Resourced Provisions (SRP) in Sevenoaks District. KCC is currently conducting a review of SRP provision across Kent. Should needs be identified, KCC will ensure new provision is commissioned, where possible, throughout the Plan period.

Planned Commissioning - Sevenoaks

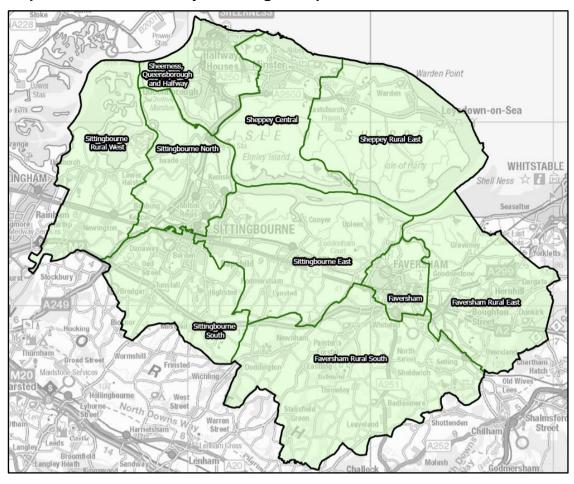
Planning Group	By 2023-24	By 2024-25	By 2025-26	By 2026-27	Between 27-30	Post 2031
Dartford and Swanley Non- Selective Planning Group		4FE new provision at Alkerden		4FE new provision at Alkerden		
Sevenoaks and Borough Green Non-Selective Planning Group	Up to 2FE expansion	Up to 30 temporary Year 7 places		Up to 30 temporary Year 7 places	Up to 30 temporary Year 7 places	
West Kent Selective				Up to 60 temporary places		
Special Schools			New 250 place PSCN school			

7.14 Swale

District commentary

- The birth rate for Swale remains slightly above the County average and follows a similar pattern with a sharply declining rate from 2016 to 2020, before a recovering moderately in 2021. The number of births recorded follows a similar pattern.
- We forecast surplus primary places across the District throughout the Plan period with up to 16.8% surplus Year R capacity in 2026/27, however there are variances across the planning groups. Within the secondary sector, we forecast a pressure in the Sittingbourne non selective planning group of up to -124 places (-16.2%).
- Swale Borough Council's Local Plan, adopted in July 2017, proposes a total of 13,192 new homes over the Plan period to 2031 with approximately 776 dwellings per year.
 During the 2010/11 to 2019/20 a total of 5,462 houses were completed (NET) with an average of 546 dwellings per year.
- Swale Borough Council is in the process of reviewing the current Swale Local Plan. The Local Plan Review will set out the planning framework for the borough for the period to 2038.

Map of the Swale Primary Planning Groups



Swale Primary Schools by Planning Group

Planning groups	School	Status
	Bysing Wood Primary School	Academy
	Davington Primary School	Community
Faversham	Ethelbert Road Primary School	Community
raveisilaili	Luddenham School	Academy
	Ospringe CE Primary School	Voluntary Controlled
	St. Mary of Charity CE Primary School	Academy
Faversham Rural East	Boughton-under-Blean and Dunkirk Primary School	Voluntary Controlled
	Graveney Primary School	Academy
	Hernhill CE Primary School	Voluntary Controlled
	Eastling Primary School	Community
Faversham Rural South	Selling CE Primary School	Academy
	Sheldwich Primary School	Academy
	Bapchild and Tonge CE Primary School	Voluntary Aided
	Canterbury Road Primary School	Community
	Lansdowne Primary School	Academy
Sittingbourne East	Lynsted and Norton Primary School	Academy
	South Avenue Primary School	Academy
	Sunny Bank Primary School	Academy
	Teynham Parochial CE Primary School	Voluntary Controlled
	Borden CE Primary School	Academy
Sittingbourne South	Bredgar CE Primary School	Academy
	Milstead and Frinsted CE Primary School	Academy



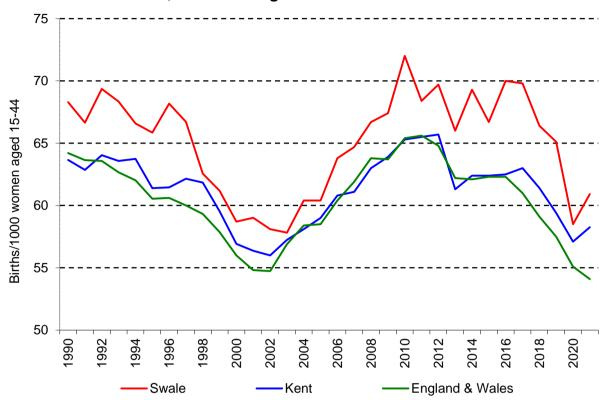
Planning groups	School	Status		
	Minterne Community Junior School	Academy		
	Oaks Community Infant School	Academy		
	Rodmersham Primary School	Community		
	St. Peter's RC Primary School (Sittingbourne)	Academy		
	Tunstall CE Primary School	Voluntary Aided		
	Westlands Primary School	Academy		
	Bobbing Village School	Academy		
	Grove Park Primary School	Academy		
Sittingbourne North	Iwade School	Academy		
	Kemsley Primary Academy	Academy		
	Milton Court Primary Academy	Academy		
	Regis Manor Primary School	Academy		
	Hartlip Endowed CE Primary School	Voluntary Aided		
Sittingbourne Rural West	Holywell Primary School	Academy		
Sittingbourne Kurai West	Lower Halstow Primary School	Community		
	Newington CE Primary School	Voluntary Controlled		
	Halfway Houses Primary School	Academy		
	Queenborough School	Academy		
Sheerness, Queenborough and	Richmond Academy	Academy		
Halfway	Rose Street Primary School	Community		
	St. Edward's RC Primary School	Academy		
	West Minster Primary School	Community		
	Minster in Sheppey Primary School	Academy		
Sheppey central	St. George's CE Primary School (Minster)	Academy		
	Thistle Hill Academy	Academy		
Sheppey Rural East	Eastchurch CE Primary School	Academy		

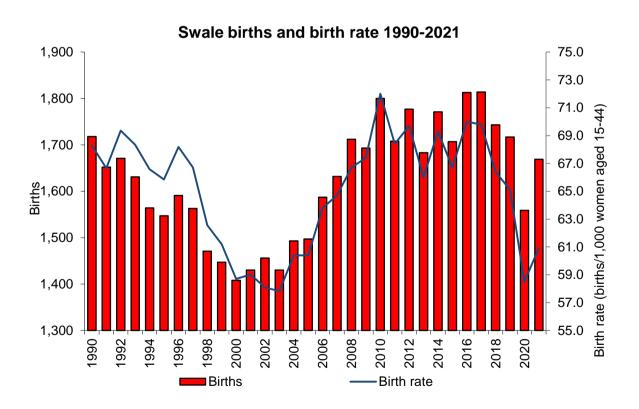


Birth Rate and Births Analysis

The charts below set out the birth rates for the Borough and the number of recorded births.

Swale, Kent and England & Wales birth rates 1990-2021







Swale Forecasts

Primary - Year R Surplus/Deficit Capacity if No Further Action is Taken

Planning Group name	2021-22 capacity	2021-22 (A)	2022-23 (F)	2023-24 (F)	2024-25 (F)	2025-26 (F)	2026-27 (F)	2027-28 (F)	2028-29 (F)	2029-30 (F)	2030-31 (F)	2031-32 (F)	2031-32 capacity
Faversham	240	47	57	19	46	35	37	40	42	43	45	46	240
Faversham Rural East	75	3	-5	3	5	12	12	13	13	14	14	15	75
Faversham Rural South	75	24	12	14	14	17	17	18	19	19	20	20	75
Sittingbourne East	275	39	65	5	58	46	45	45	44	43	41	40	270
Sittingbourne South	300	2	-5	-12	32	23	24	24	23	22	20	19	300
Sittingbourne North	330	20	34	23	57	47	46	44	40	36	32	28	330
Sittingbourne Rural West	105	6	-20	-21	-31	-42	-43	-44	-45	-46	-46	-46	105
Sheerness, Queenborough and Halfway	390	58	71	58	79	124	125	127	127	127	127	127	390
Sheppey Central	210	52	31	35	64	67	67	68	68	68	68	69	210
Sheppey Rural East	60	7	9	11	13	14	14	14	14	13	13	12	60
Swale	2,060	258	248	134	337	342	346	348	344	339	334	332	2,055

Secondary - Year 7 Surplus/Deficit Capacity if No Further Action is Taken

Planning Group name	2021-22 capacity	2021-22 (A)	2022-23 (F)	2023-24 (F)	2024-25 (F)	2025-26 (F)	2026-27 (F)	2027-28 (F)	2028-29 (F)	2029-30 (F)	2030-31 (F)	2031-32 (F)	2031-32 capacity
Faversham Non-Selective	210	-14	0	-5	-7	1	11	-32	-10	-2	-33	-7	210
Isle of Sheppey Non-Selective	390	57	104	77	66	99	107	101	103	105	99	125	390
Sittingbourne Non-Selective	840	-2	-47	-103	-74	-80	-42	-124	-70	-74	-125	-21	765
Canterbury and Faversham Selective	615	-4	-55	-20	-12	-3	-19	-45	-14	-49	-36	-10	645
Sittingbourne and Sheppey Selective	300	11	23	5	10	13	24	1	19	10	-1	34	300

Primary District Commentary

Forecasts indicate that across Swale district there will be surplus capacity for Year R. Year R surplus capacity peaks at 348 places 16.8% (11.6FE) in in 2027-28 for the district, however there are differences across the primary planning groups with place pressures in Sittingbourne Rural West and surplus capacity in Sheerness, Queenborough and Halfway of 4FE from 2025.

Faversham Planning Groups

Across the 3 Faversham planning groups a surplus of places is forecast. Forecasts indicate up to 2FE of surplus capacity in Year R from 2024/25 and gradually increasing across the forecast period dependent on build out and occupation of local strategic developments. Once these developments start to occupy, it is likely that there will be a need for additional capacity to the east of Faversham as current spare capacity is to the west of the town. Feasibilities have been undertaken for the future expansion of St Mary's of Charity by 1FE to meet this need when required.

Sittingbourne East Planning Group

Forecasts indicate a slight pressure for Year R places in Sittingbourne East Planning Group in 2023/24. It then shows a surplus of place of up to 1.5FE across the Plan period. It is anticipated that new housing developments in the planning area will increase the pressure on places and it is proposed to expand Sunny Bank Primary School by 0.5FE to meet this need when it arises. A 1FE expansion of Teynham Primary School will be required when the proposed housing in the locality is built out and occupied.

Sittingbourne South Planning Group

Forecasts indicate a slight pressure for Year R places in Sittingbourne South Planning Group in 2023/24. It then shows a surplus of place of 1FE in 2024/25 and gradually reducing to 0.6FE. It is anticipated that new housing developments in the planning area and a 2FE new primary school will be needed later in the Plan period to serve the need from the Wises Lane development.

Sittingbourne North Planning Group

Forecasts indicate a surplus of between 0.8FE and 1.5FE across the Plan period. A new 2 FE primary provision as part of an all-through school is to be established later in the Plan period on the Quinton Road development to provide primary places for this development of 1,400 new homes.

Sittingbourne Rural West Planning Group

Forecasts show a deficit of places across the forecast period of up to of between 0.7FE and 1.5FE places, It is anticipated that surplus capacity in adjacent primary planning areas will provide sufficient places across the plan period.

Sheerness, Queenborough and Halfway, Sheppey Central and Sheppey Rural East Planning Groups

Forecasts indicate a surplus of places of between 3.5FE and 6.9FE across these three planning groups. Discussions will take place with the schools on managing this surplus to ensure all schools remain viable.

Secondary District Commentary

There are five planning groups within Swale district, or which cross the district boundary (See appendix 13.2 for the non-selective and selective planning group maps). Three of which are non-selective (Faversham, Isle of Sheppey and Sittingbourne) and two selective (Sittingbourne)



and Sheppey, and Canterbury and Faversham). The commentary below outlines the forecast position for each of the planning groups.

Faversham Non-Selective Planning Group

The Abbey School is the only non-selective school in Faversham.

Forecasts indicate a pressure on places across the Plan period of up to 1FE place deficit for 2027. All the housing developments for Faversham identified in the current Local Plan are being built-out and a 1FE permanent expansion of The Abbey School will be required with a further 1FE of capacity potentially required to meet the need later in the forecast period as housing occupations increase.

Isle of Sheppey Non-Selective Planning Group

The Oasis Isle of Sheppey Academy is the only non-selective school in the Isle of Sheppey planning group. It is a large wide-ability school operating on two sites.

Forecasts for Year 7 show a continuing surplus of places over the Plan period of between 2.5FE to 3.5FE. This surplus will help to address the deficit in the Sittingbourne non-selective planning area. The forecast surplus places are a direct result of the increasing number of pupils travelling off the Isle of Sheppey for their education into Sittingbourne schools. This results in additional pressure on places in the Sittingbourne non-selective planning group schools. We will continue to work with Oasis Academy Trust, DfE, Regional Direction, Swale Borough Council and local parties to address this issue.

Sittingbourne Non-Selective Planning Group

There are three schools in the Sittingbourne non-selective planning group: Fulston Manor School, The Westlands School and The Sittingbourne School.

Forecasts indicate that for Year 7 there is a fluctuating deficit of places over the Plan period. In 2023 forecasts shows a deficit of 103 (3.4FE) places decreasing to 42 (1.4FE) in 2026 but arising again to 124 in 2027.

The pressure showing in Sittingbourne is exacerbated by large numbers of pupils travelling off the Isle of Sheppey for their secondary education. Surplus capacity in Oasis Isle of Sheppey Academy will help to offset some of the deficit in Sittingbourne but will not meet all the need in 2024 and 2025 and options to provide temporary capacity are being discussed with local secondary schools.

Discussion on the transfer of the North Sittingbourne Quinton Road site for a new 6FE secondary School are continuing. It is likely any transfer will not take place until 2026 at the earliest.

Sittingbourne and Sheppey Selective Planning Group

There are two Schools in the planning group, Borden Grammar School (Boys) and Highsted Grammar School (Girls).

Forecasts indicate small deficits in 2023, 2024 and 2027 with slight surpluses in 2022, 2025 and 2026. Both schools have an expansion project to increase their PANs by 1FE which is now reflected in the forecast and will provide sufficient capacity to meet local demand.

Canterbury and Faversham Selective Planning Group

There are four schools in the Canterbury and Faversham selective planning group: Barton Court Grammar School, Simon Langton Girl's Grammar School, Simon Langton Grammar School for Boys and Queen Elizabeth's Grammar School.



Forecasts indicate a pressure of between -0.1FE and 1.5FE for Year 7 places across the Plan period. Options will have to be considered to address the additional forecast need with either temporary expansion or a permanent expansion with local schools.

Planned Commissioning - Swale

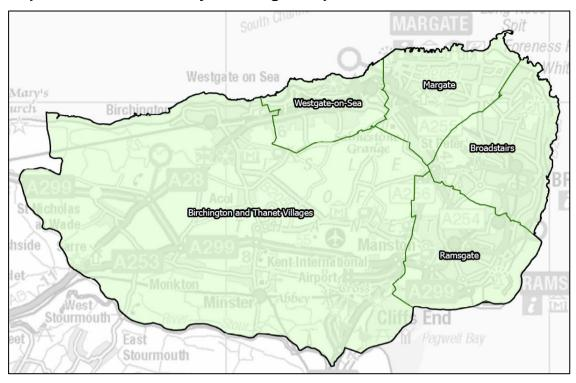
Planning Group	By 2023-24	By 2024-25	By 2025-26	By 2026-27	Between 27-30	Post 2031
Faversham			1FE expansion of St Mary's of Charity			
Sittingbourne East			1FE expansion of Teynham PS	0.5FE expansion of Sunny Bank PS		
Sittingbourne South					2FE new Primary School at Wises Lane	
Sittingbourne North					2FE new provision on Quinton Road	
Faversham Non-Selective		1FE expansion of Abbey School.			2 nd 1FE expansion of Abbey School.	
Sittingbourne Non-selective	Up to 75 Year 7 places	Up to 30 Year 7 places	Up to 30 Year 7 places		6FE new provision on Quinton Road	
Canterbury and Faversham Selective	Up to 30 temporary places	Up to 30 temporary places		Up to 30 temporary places	1FE expansion	
Special Schools		120 place Special Secondary School for SEMH with ASD	40 place expansion of Special school for SEMH with ASD to include Primary provision or a primary satellite.	140 place Special School PMLD/ASD		
Satellites		20 place secondary satellite of Meadowfield				

7.15 Thanet

District commentary

- The birth rate in Thanet has fallen steadily since 2017. It continued to decrease in 2021 and the rate dipped below the County average, although it was still greater than the national average (57.1% versus 54.1%). The number of births fell in 2021 and had similar pattern of decreased since 2017.
- We forecast surplus Primary school places across the district throughout the Plan period.
 Within the Secondary sector, Thanet Non-Selective planning group shows surplus capacity across the plan period whilst there is a small deficit of selective places throughout the Plan period for the Thanet Selective group.
- Thanet District Council's Local Plan to 2031, adopted on the 9 July 2020, includes the provision of 17,140 additional dwellings in the period up to 2031. During the period 2010/11-2018/19 a total of 3,793 houses were completed with an average of 379 per annum. The Council is carrying out a partial update of the Thanet Local Plan, including the topics recommended by the previous Local Plan Inspectors. The council plan to publish a draft Plan in 2022 which will set out the detailed policies and proposals for the area up to 2040.

Map of the Thanet Primary Planning Groups



Thanet Primary Schools by Planning Group

Planning Group	School	Status
	Cliftonville Primary School	Academy
	Drapers Mills Primary Academy	Academy
Margate	Holy Trinity and St. John's CE Primary School	Voluntary Controlled
3	Northdown Primary School	Academy
	Palm Bay Primary School	Academy
	Salmestone Primary School	Academy
	St. Gregory's RC Primary School	Academy
	Garlinge Primary School	Community
Westgate-on-Sea	St. Crispin's Community Infant School	Community
	St. Saviour's CE Junior School	Voluntary Controlled
	Chilton Primary School	Academy
	Christ Church CE Junior School	Academy
	Dame Janet Primary Academy	Academy
	Ellington Infant School	Community
	Newington Community Primary School (Ramsgate)	Community
Ramsgate	Newlands Primary School	Academy
	Priory Infant School	Community
	Ramsgate Arts Primary School	Free
	Ramsgate Holy Trinity CE Primary School	Voluntary Aided
	St. Ethelbert's RC Primary School	Voluntary Aided
	St. Laurence-in-Thanet CE Junior Academy	Academy
	Bromstone Primary School	Foundation
	Callis Grange Infant School	Community
Broadstairs	St. George's CE Primary School (Broadstairs)	Foundation
	St. Joseph's RC Primary School (Broadstairs)	Academy
	St. Mildred's Infant School	Community

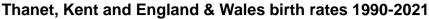


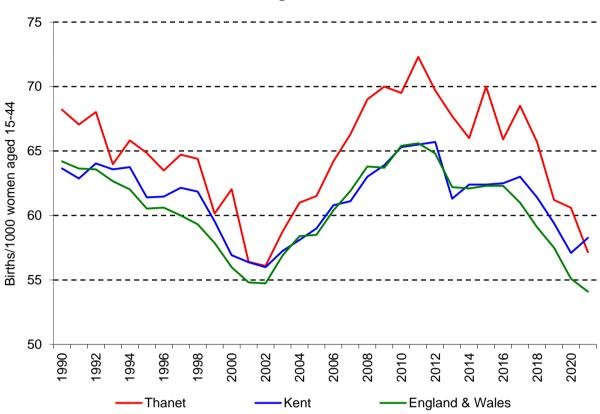
Planning Group	School	Status
	St. Peter-in-Thanet CE Junior School	Voluntary Aided
	Upton Junior School	Academy
	Birchington CE Primary School	Voluntary Controlled
Direkington and Thanet Villages	Minster CE Primary School	Voluntary Controlled
Birchington and Thanet Villages	Monkton CE Primary School	Voluntary Controlled
	St. Nicholas at Wade CE Primary School	Voluntary Controlled

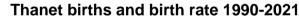


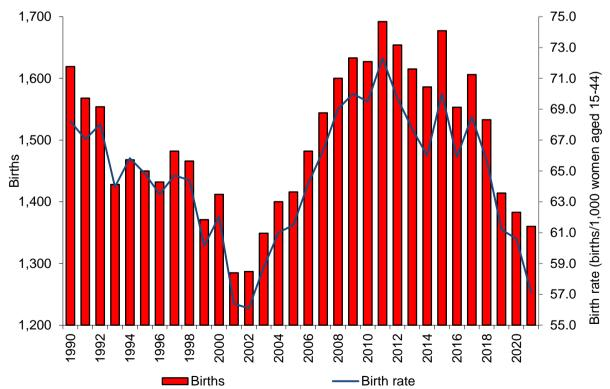
Birth Rate and Births Analysis

The charts below set out the birth rates for the district and the number of recorded births.











Thanet Forecasts

Primary - Year R Surplus/Deficit Capacity if No Further Action is Taken

Planning Group name	2021-22 capacity	2021-22 (A)	2022-23 (F)	2023-24 (F)	2024-25 (F)	2025-26 (F)	2026-27 (F)	2027-28 (F)	2028-29 (F)	2029-30 (F)	2030-31 (F)	2031-32 (F)	2031-32 capacity
Margate	435	17	43	86	94	101	104	105	107	108	108	108	435
Westgate-on-Sea	210	37	37	52	46	47	49	49	51	52	52	53	210
Ramsgate	540	124	74	68	44	134	141	147	154	157	160	163	495
Broadstairs	330	25	5	27	23	29	31	32	34	34	33	33	330
Birchington and Thanet Villages	165	6	-1	3	-2	-16	-16	-17	-17	-17	-18	-18	165
Thanet	1,680	209	158	236	205	296	308	315	330	333	336	340	1,635

Secondary - Year 7 Surplus/Deficit Capacity if No Further Action is Taken

Planning Group name	2021-22 capacity	2021-22 (A)	2022-23 (F)	2023-24 (F)	2024-25 (F)	2025-26 (F)	2026-27 (F)	2027-28 (F)	2028-29 (F)	2029-30 (F)	2030-31 (F)	2031-32 (F)	2031-32 capacity
Thanet Non Selective	1,129	40	17	3	14	33	11	31	53	28	124	108	1,129
Thanet Selective	345	-6	-17	-19	-15	-10	-19	-12	0	-13	13	12	345

Primary District Commentary

Forecasts indicate that Thanet district has surplus capacity for Year R places across the Plan period. Surplus capacity ranges between 6.8FE to a peak of 11FE in the forecast period.

There are significant differences within the individual planning groups, with Margate, Ramsgate showing high levels of surplus capacity and Westgate-on-sea and Broadstairs showing spare capacity whilst Birchington and Thanet Villages planning group has a deficit of places.

Margate Planning Group

Forecasts indicate surplus Year R places across the Plan period with between 2.8FE and 3.5FE. Discussions will take place with the schools on options to manage this surplus to ensure all schools remain viable. This could be through further reduction in Published Admission Numbers.

Ramsgate Planning Group

Forecasts indicate surplus Year R places across the Plan period with between 1.5FE and 5FE. Discussions will take place with the schools on options to manage this surplus to ensure all schools remain viable. This could be through reduction in Published Admission Numbers.

Planned developments within Birchington and Thanet Villages planning group will help to reduce the current deficit as a number of the villages border the Ramsgate planning group. A new 2FE primary school to serve the Manston Green Development will be required long term 2028-2031 if all housing proceeds as set out in the Local Plan.

Birchington and Thanet Planning Group

Forecasts indicate a pressure on Year R places in this planning group from 2023. From 2025 it is predicted to have a sustained deficit of 0.5FE. A surplus of places in the adjacent planning groups will support this short-term pressure. Any future pupil pressures arising from the developments closer to the borders of the Margate and Ramsgate planning groups could initially be accommodated in Margate and Ramsgate schools due to the surplus capacity available. New primary school provision to serve any new housing developments may be required later in the Plan period in Birchington and/or Westgate-on-Sea if all housing comes forward as set out in the Local Plan.

Secondary District Commentary

There are two planning groups which are within Thanet district, one non-selective and one selective (See appendix 13.2 for the non-selective and selective planning group maps). The commentary below outlines the forecast position for each of the planning groups.

Thanet Non-Selective Planning Group

There are six schools in the Thanet non-selective planning group: Charles Dickens School, Hartsdown Academy, King Ethelbert School, Royal Harbour Academy, St George's CE Foundation School and Ursuline College.

Forecasts indicate a rising surplus of places across the plan period from 3 places in 2023 to 1FE (30 places) in 2025 until 2027.

Thanet Selective Planning Group

There are two schools in the Thanet selective planning group: Chatham and Clarendon Grammar School and Dane Court Grammar School.

Forecasts indicate a slight fluctuation of deficit places of around 0.5FE from 2023 until 2027.



The two grammar schools in Thanet are both situated on sites where expansion is unlikely to be achievable due to site, planning and highway constraints. Discussions will take place with Thanet schools to identify options for meeting this slight pressure.

Planned Commissioning – Thanet

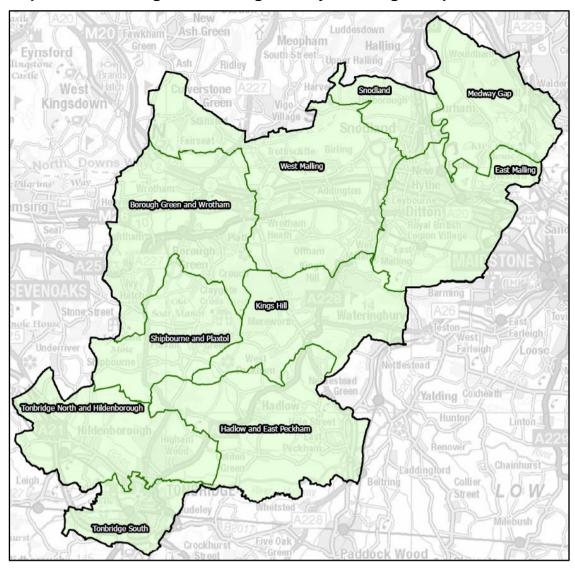
Planning Group	By 2023-24	By 2024-25	By 2025-26	By 2026-27	Between 27- 30	Post 2031
Ramsgate					2FE new primary at Manston Green	
Birchington and Thanet Villages					2FE new primary in Birchington	
Thanet Selective	Up to 15 Year 7 places					

7.16 Tonbridge and Malling

Borough commentary

- The birth rate for Tonbridge and Malling is slightly above the County average but has followed a similar pattern, dropping significantly from 2018 to 2020, before increasing slightly in 2021. The number of births also increased in 2021.
- We forecast sufficient primary school places across the Borough to meet demand across the Plan period. However, there is local place pressures within some planning groups which will need to be addressed. Within the secondary sector, we anticipate sufficient places during the Plan period for the Malling Non-Selective planning group and the Tonbridge and Tunbridge Wells Non-Selective but a deficit of places in the Sevenoaks and Borough Green Non-Selective selective group and the West Kent Selective planning group. Additional places will be required in these planning groups.
- On 13 July 2021, Tonbridge and Malling Borough Council withdrew their proposed Local Plan from public examination. The forecasts within this Plan incorporate consented housing proposals and remaining sites to be built out from the current Core Strategy. Any housing proposals from emerging Local Plans are not incorporated within the forecasts.

Map of the Tonbridge and Malling Primary Planning Groups



Tonbridge and Malling Primary Schools by Planning Group

Planning Groups	School	Status
	Bishop Chavasse CE Primary School	Free
Tonbridge South	Royal Rise Primary School	Academy
	Slade Primary School	Community
	Sussex Road Community Primary School	Community
	Cage Green Primary School	Academy
	Hildenborough CE Primary School	Voluntary Controlled
Tonbridge North and	Long Mead Community Primary School	Community
Hildenborough	St. Margaret Clitherow RC Primary School	Academy
	Stocks Green Primary School	Community
	Woodlands Primary School	Community
Hadlow and East Peckham	East Peckham Primary School	Community
Hadiow and East Peckhain	Hadlow Primary School	Community
Shipbourne and Plaxtol	Plaxtol Primary School	Community
Shipbourne and Plaxtor	Shipbourne School	Community
	Discovery School	Community
Kings Hill	Kings Hill School	Community
ings Hill	Mereworth Community Primary School	Community
	Valley Invicta Primary School at Kings Hill	Academy

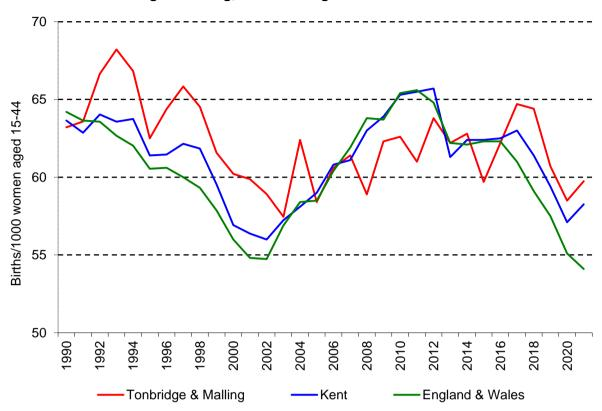


Planning Groups	School	Status
	Wateringbury CE Primary School	Voluntary Aided
	Borough Green Primary School	Foundation
Davestal Cream and Wretham	Ightham Primary School	Community
Borough Green and Wrotham	Platt CE Primary School	Voluntary Aided
	St. George's CE Primary School (Wrotham)	Voluntary Controlled
	More Park RC Primary School	Academy
	Offham Primary School	Community
	Ryarsh Primary School	Community
West Malling	Trottiscliffe CE Primary School	Voluntary Controlled
	Valley Invicta Primary School at Leybourne Chase	Academy
	West Malling CE Primary School	Academy
	Brookfield Infant School	Community
	Brookfield Junior School	Community
	Ditton CE Junior School	Voluntary Aided
	Ditton Infant School	Foundation
East Malling	Leybourne St. Peter and St. Paul CE Primary School	Voluntary Aided
	Lunsford Primary School	Community
	St. James the Great Academy	Academy
	St. Peter's CE Primary School (Aylesford)	Voluntary Controlled
	Valley Invicta Primary School at Aylesford	Academy
	Snodland CE Primary School	Voluntary Aided
Snodland	St. Katherine's School (Snodland)	Academy
Onodiana	Valley Invicta Primary School at Holborough Lakes	Academy
	Burham CE Primary School	Voluntary Controlled
Modway Gan	St. Mark's CE Primary School (Eccles)	Academy
Medway Gap	Tunbury Primary School	Community
	Wouldham All Saint's CE Primary School	Voluntary Controlled

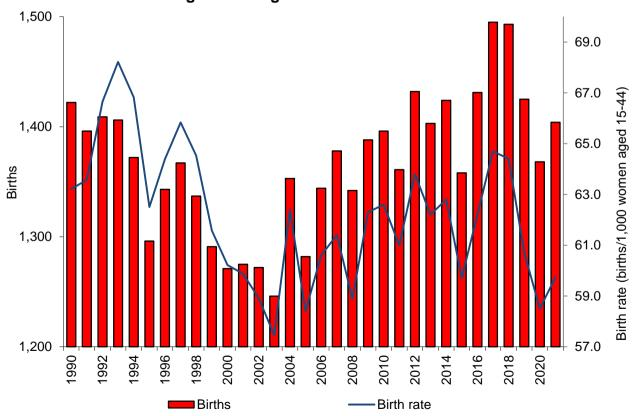
Birth Rate and Births Analysis

The charts below set out the birth rates for the Borough and the number of recorded births.

Tonbridge & Malling, Kent and England & Wales birth rates 1990-2021



Tonbridge & Malling births and birth rate 1990-2021



Tonbridge and Malling Analysis – Primary

Primary - Year R Surplus/Deficit Capacity if No Further Action is Taken

Planning Group name	2021-22 capacity	2021-22 (A)	2022-23 (F)	2023-24 (F)	2024-25 (F)	2025-26 (F)	2026-27 (F)	2027-28 (F)	2028-29 (F)	2029-30 (F)	2030-31 (F)	2031-32 (F)	2031-32 capacity
Tonbridge South	210	9	-4	22	31	28	26	27	28	28	29	30	210
Tonbridge North and Hildenborough	300	70	25	47	61	69	69	70	72	72	73	75	270
Hadlow and East Peckham	60	18	6	14	20	15	15	15	15	16	16	17	60
Shipbourne and Plaxtol	23	-2	-4	-1	6	-2	-2	-2	-2	-2	-1	-1	23
Kings Hill	240	21	38	42	38	34	34	35	36	35	35	35	240
Borough Green and Wrotham	131	16	10	18	26	1	-2	-3	-5	-6	-7	-8	135
West Malling	162	7	-15	-11	-12	-15	-22	-27	-32	-37	-43	-48	162
East Malling	294	5	0	30	15	33	31	31	32	31	31	32	294
Snodland	180	30	31	28	29	41	40	39	39	38	38	37	180
Medway Gap	198	37	5	-12	-31	-30	-35	-39	-41	-45	-47	-49	198
Tonbridge and Malling	1,798	211	94	176	182	175	152	146	142	131	124	120	1,772

Secondary - Year 7 Surplus/Deficit Capacity if No Further Action is Taken

Planning Group name	2021-22 capacity	2021-22 (A)	2022-23 (F)	2023-24 (F)	2024-25 (F)	2025-26 (F)	2026-27 (F)	2027-28 (F)	2028-29 (F)	2029-30 (F)	2030-31 (F)	2031-32 (F)	2031-32 capacity
Malling Non-Selective	540	108	101	81	79	93	109	64	87	67	80	62	543
Sevenoaks and Borough Green Non-Selective	585	-50	-31	-1	-27	13	-22	2	7	-26	9	40	610
Tonbridge and Tunbridge Wells Non-Selective	1,529	105	48	42	95	86	25	60	65	-8	75	91	1,584
West Kent Selective	1,265	-19	-63	-39	-15	0	-53	-28	-2	-48	13	59	1,235



Primary District Commentary

For primary education, the overall forecasts indicate sufficient places to meet demand across the Plan period. However, there are local place pressures within the some of the individual planning groups.

Shipbourne and Plaxtol Planning Group

There is forecast to be a very small deficit throughout the Plan period apart from in 2024-25 when there will be a small surplus. We will monitor the situation but would anticipate that the deficits will be accommodated in the neighbouring planning groups or within one of the small schools within the planning group offering over PAN.

Borough Green and Wrotham Planning Group

The planning group has surpluses forecast through to the 2025-26, but from 2026-27 onwards into the long term it is forecast to have a small deficit. We will monitor the situation and act appropriately nearer the time.

West Malling Planning Group

Forecasts for West Malling shows deficits throughout the Plan period for Year R and all years. The deficits are on average around 15 places through to 2027-28, before moving to around 1 FE deficit in the longer term. These deficits to 2027-28 be accommodated in the adjacent Kings Hill planning group.

Medway Gap Planning Group

The planning group is forecast to have a deficit through the Plan period, starting with a 12 place deficit in 2023-24 that moves to around 1 FE before increasing to around 1.5 FE for the longer term forecast. We will work with local schools to establish bulge provision before seeking a more permanent solution via the expansion of an existing school. The demand for school places within this group can be impacted by children resident in Medway, we will work with Medway Council when determining the most appropriate commissioning strategy for ensuring all children have a school place.

Secondary District Commentary

There are four planning groups which are within Tonbridge and Malling Borough or which cross the Borough boundary (See appendix 12.2 for the non-selective and selective planning group maps). Three of which are non-selective. The commentary below outlines the forecast position for each of the planning groups.

Malling Non-Selective Planning Group

There are three schools in the planning group: Aylesford School, Holmesdale School and Malling School. Forecasts indicate that there will be sufficient Year 7 across the Plan period.

Sevenoaks and Borough Green Non-Selective Planning Group

There are three schools in the Sevenoaks and Borough Green non-selective planning group: Knowle Academy, Wrotham School and Trinity School.

Forecasts indicate fluctuating demand for Year 7 places throughout the Plan period, with deficits of just under 1 FE forecast in 2024-25, 2026-27 and 2029-30, but small surpluses in the remaining years. We have commissioned the permanent expansion of Wrotham School to 210 PAN. We will also work with existing schools to offer bulge provision of up to 30 places to meet the deficits indicated.



Tonbridge and Tunbridge Wells Non-Selective Planning Group

There are eight schools in the planning group: Hadlow Rural Community School, Hayesbrook School, Hillview School for Girls, Hugh Christie Technology College, Bennett Memorial Diocesan School, Mascalls Academy, Skinners' Kent Academy and St. Gregory's Catholic School.

Forecasts indicate that there will be sufficient Year 7 places across the Plan period. It should be noted that these forecasts do not incorporate the impact of housing growth associated with unconsented or unallocated development outside of an adopted Local Plan, therefore future strategic housing growth may have a significant impact over and above the forecast need.

West Kent Selective Planning Group

There are six schools in the planning group: Judd School, Tonbridge Grammar School, Weald of Kent Grammar School, Skinners' School, Tunbridge Wells Girls' Grammar School and Tunbridge Wells Grammar School for Boys.

The forecast indicates that there will be fluctuating deficits across all baring the final 2 years of the forecast period. It is anticipated that these forecast deficits will be met through commissioned bulge provision in existing schools where necessary or own admission authorities offering over their PAN. We will keep the need for additional permanent capacity under review.

Planned Commissioning - Tonbridge and Malling

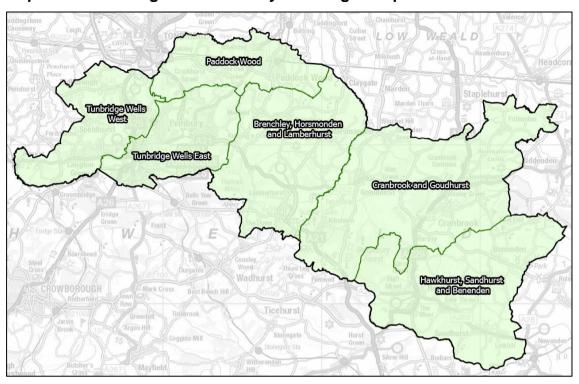
Planning Group	By 2023-24	By 2024-25	By 2025-26	By 2026-27	Between 27-30	Post 2031
Sevenoaks and Borough Green Non- Selective Planning Group	Up to 2FE expansion	Up to 30 temporary Year 7 places		Up to 30 temporary Year 7 places	Up to 30 temporary Year 7 places	
West Kent Selective				Up to 60 temporary Year 7 places		
Special School		50 place secondary PSCN special school satellite.				

7.17 Tunbridge Wells

Borough Commentary

- The birth rate for Tunbridge Wells has declined in recent years but increased significantly in 2021 and was on par with the County average in that year. The number of recorded births had fallen incrementally for the previous 4 years, but similarly increased in 2021.
- We forecast sufficient primary school places across the Borough throughout the Plan period albeit there is local place pressure within the Cranbrook and Goudhurst and the Paddock Wood planning groups. Within the secondary sector, we anticipate there will be sufficient places during the Plan period within the Tonbridge and Tunbridge Wells Non-Selective and the Cranbrook Selective groups. The forecast indicates a deficit of places for the Tenterden and Cranbrook Non-Selective and the West Kent Selective planning groups.
- Consultation took place on Issues and Options for the new Local Plan in 2017 and on a Draft Local Plan in autumn 2019, a final proposed Local Plan is now undergoing independent examination and is expected to be adopted in early 2023. The assessed housing need for the Borough is 678 dwellings per annum, equivalent to some 12,200 additional homes over the plan period to 2038. We will continue working with the Borough Council to ensure sufficient education provision is provided for future housing growth. During the 5 year period 2015-16 to 2019-20 a total of 2473 houses were completed with an average of 494.6 per year, which is below the required average.

Map of the Tunbridge Wells Primary Planning Groups



Tunbridge Wells Primary Schools by Planning Group

Blanning Crowns	School	Ctatura
Planning Groups	School	Status
	Broadwater Down Primary School	Community
	Claremont Primary School	Community
	Pembury School	Community
	Skinners' Kent Primary School	Academy
	St. Barnabas CE Primary School	Voluntary Aided
Tunbridge Wells East	St. James' CE Primary School	Voluntary Aided
	St. Mark's CE Primary School (Tunbridge Wells)	Voluntary Controlled
	St. Peter's CE Primary School (Tunbridge Wells)	Voluntary Controlled
	Temple Grove Academy	Academy
	Wells Free School	Free
	Bidborough CE Primary School	Voluntary Controlled
	Bishops Down Primary School	Community
	Langton Green Primary School	Community
	Rusthall St. Paul's CE Primary School	Voluntary Aided
	Southborough CE Primary School	Voluntary Controlled
Tunbridge Wells West	Speldhurst CE Primary School	Voluntary Aided
	St. Augustine's RC Primary School (Tunbridge Wells)	Academy
	St. John's CE Primary School (Tunbridge Wells)	Voluntary Controlled
	St. Matthew's High Brooms CE Primary School	Voluntary Controlled
Paddock Wood	Capel Primary School	Community
FAUGUCK VVOOU	Paddock Wood Primary School	Academy
Danaklari Hamini II.	Brenchley and Matfield CE Primary School	Academy
Brenchley, Horsmonden and Lamberhurst	Horsmonden Primary School	Academy
Lamboniuist	Lamberhurst St. Mary's CE Primary School	Voluntary Controlled
Cranbrook and Coudhingt	Colliers Green CE Primary School	Voluntary Aided
Cranbrook and Goudhurst	Cranbrook CE Primary School	Voluntary Controlled



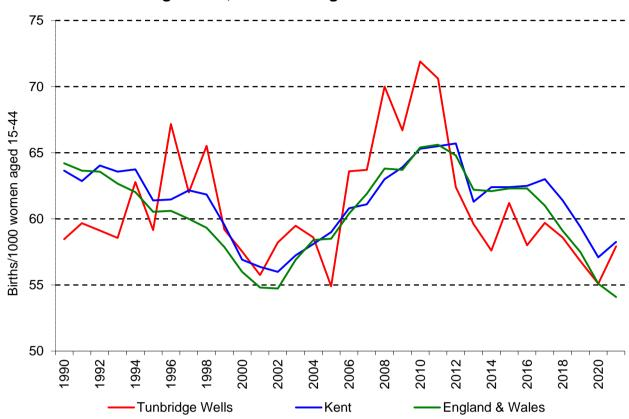
Planning Groups	School	Status		
	Frittenden CE Primary School	Voluntary Controlled		
	Goudhurst and Kilndown CE Primary School	Voluntary Controlled		
	Sissinghurst CE Primary School	Voluntary Aided		
Havelshound Considerant and	Benenden CE Primary School	Voluntary Controlled		
Hawkhurst, Sandhurst and Benenden	Hawkhurst CE Primary School	Voluntary Controlled		
Bonondon	Sandhurst Primary School	Community		

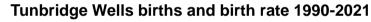


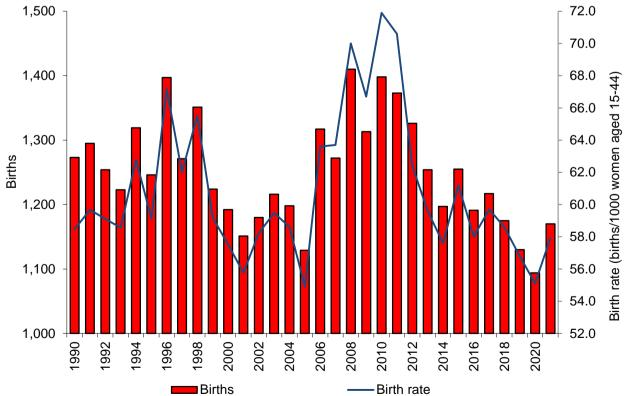
Birth Rate Analysis

The charts below set out the birth rates for the Borough and the number of recorded births.

Tunbridge Wells, Kent and England & Wales birth rates 1990-2021







Tunbridge Wells Forecasts

Primary - Year R Surplus/Deficit Capacity if No Further Action is Taken

Planning Group name	2021-22 capacity	2021-22 (A)	2022-23 (F)	2023-24 (F)	2024-25 (F)	2025-26 (F)	2026-27 (F)	2027-28 (F)	2028-29 (F)	2029-30 (F)	2030-31 (F)	2031-32 (F)	2031-32 capacity
Tunbridge Wells East	450	36	35	63	69	71	72	74	75	75	75	75	450
Tunbridge Wells West	465	51	28	28	25	63	66	68	70	71	72	73	435
Paddock Wood	120	24	3	5	-11	-2	-3	-3	-3	-4	-4	-5	120
Brenchley, Horsmonden and Lamberhurst	90	8	7	10	12	5	5	6	6	7	8	8	90
Cranbrook and Goudhurst	111	-1	-24	-16	-14	-30	-31	-31	-31	-31	-31	-30	111
Hawkhurst, Sandhurst and Benenden	90	19	18	11	9	7	8	8	10	11	12	13	90

Secondary - Year 7 Surplus/Deficit Capacity if No Further Action is Taken

Planning Group name	2021-22 capacity	2021-22 (A)	2022-23 (F)	2023-24 (F)	2024-25 (F)	2025-26 (F)	2026-27 (F)	2027-28 (F)	2028-29 (F)	2029-30 (F)	2030-31 (F)	2031-32 (F)	2031-32 capacity
Tenterden and Cranbrook Non- Selective	540	151	-7	-56	-17	-39	-59	-66	-63	-90	-67	-90	360
Tonbridge and Tunbridge Wells Non-Selective	1,529	105	48	42	95	86	25	60	65	-8	75	91	1,584
West Kent Selective	1,265	-19	-63	-39	-15	0	-53	-28	-2	-48	13	59	1,235
Cranbrook Selective	60	-3	- 5	19	24	31	26	17	19	11	12	12	90

Primary District Commentary

For primary education the overall forecasts indicate sufficient places to meet demand across the Plan period for Year R and all primary years. There is local place pressure within the Paddock Wood and Cranbrook and Goudhurst planning groups

The Year R surplus in Tunbridge Wells town (Tunbridge Wells East and West planning groups) is forecast to be circa 15%; depending on the distribution of this surplus between schools it may necessitate adjustment to the PANs of individual schools in order to ensure class sizes remain financially viable.

Paddock Wood Planning Group

There is forecast to be small deficits throughout the Plan period apart within the planning group. We will monitor the situation but would anticipate that the deficits will be accommodated in the neighbouring planning groups or within one of the small schools within the planning group offering over PAN.

Cranbrook and Goudhurst Planning Group

The forecast indicates that there will be deficits of around 15 places in the early years of the Plan period and then a 1 FE deficit for the remainder of the plan period. We will seek to provide sufficient capacity within the planning group through additional temporary provision in those schools with a PAN of less than 1FE from 2022-24 and will seek to permanently expand one school within the group by 1FE from September 2025.

Secondary District Commentary

There are four planning groups which are within Tunbridge Wells Borough or which cross the Borough boundary, two non-selective and two selective (See appendix 12.2 for the non-selective and selective planning group maps). The commentary below outlines the forecast position for each of the planning groups.

Tenterden and Cranbrook Non-Selective Planning Group

Following a substantive decision by the Secretary of State for Education to close High Weald Academy on 31 August 2022, this is a single school planning group containing Homewood School and Sixth Form Centre.

The Closure of High Weald Academy and the decision by the Tenterden Schools Trust to reduce the published admissions number of Homewood School from 390 to 360 places has led to forecast deficits across the forecast period. The level of deficit is expected to fluctuate, with a low of -17 in 2024-25, before moving up to around -2 FE in the medium term forecast.

We anticipate that the additional places added at existing Ashford Schools for September 2023, the opening of Chilmington Green Secondary School off-site and additional places in Tunbridge Wells will provide sufficient capacity to accommodate the pupils. It should also be noted that following High Weald Academy's closure, travel to school patterns in the area may change and will be monitored through future iterations of the Plan.

Tonbridge and Tunbridge Wells Non-Selective Planning Group

There are eight schools in the planning group: Hadlow Rural Community School, Hayesbrook School, Hillview School for Girls, Hugh Christie Technology College, Bennett Memorial Diocesan School, Mascalls Academy, Skinners' Kent Academy and St. Gregory's Catholic School.

Forecasts indicate that there will be sufficient Year 7 places across the Plan period. It should be



noted that these forecasts do not incorporate the impact of housing growth associated with unconsented or unallocated development outside of an adopted Local Plan, therefore future strategic housing growth may have a significant impact over and above the forecast need.

West Kent Selective Planning Group

There are six schools in the planning group: Judd School, Tonbridge Grammar School, Weald of Kent Grammar School, Skinners' School, Tunbridge Wells Girls' Grammar School and Tunbridge Wells Grammar School for Boys.

The forecast indicates that there will be fluctuating deficits across all baring the final 2 years of the forecast period. It is anticipated that these forecast deficits will be met through commissioned bulge provision in existing schools where necessary or own admission authorities offering over their PAN. We will keep the need for additional permanent capacity under review.

Cranbrook Selective Planning Group

There is only one school in the Cranbrook selective planning group: Cranbrook School. We forecast sufficient Year 7 and Years 7-11 places throughout the Plan period.

Planned Commissioning - Tunbridge Wells

Planning Group	By 2022-23	By 2023-24	By 2024-25	By 2025-26	Between 26- 29	Post 2030
Cranbrook and Goudhurst Planning Group				1 FE permanent expansion of existing school		
West Kent Selective					Up to 60 temporary places	
Special Schools		50 place secondary PSCN special school satellite.				

8. Commissioning Special Educational Needs

8.1 Duties to Provide for Special Educational Needs and Disabilities (SEND)

The Children and Families Act 2014 sets out the responsibility to improve services, life chances and choices for vulnerable children and to support families. It underpins wider reforms to ensure that all children and young people can succeed, no matter what their background. The Act extends the SEND system from birth to 25, where appropriate, giving children, young people and their parents/carers greater control and choice in decisions and ensuring needs are properly met.

The Equality Act 2010 and Part 3 of the Children and Families Act 2014 interact in several important ways. They share a common focus on removing barriers to learning. In the Children and Families Act 2014 duties for planning, commissioning, and reviewing provision, the Local Offer and the duties requiring different agencies to work together apply to all children and young people with SEN or disabilities.

The DfE (with DHSC) published (29 March 2022) the review of special educational needs and disabilities provision, and alternative provision, in England. The <u>SEND review: right support, right place, right time</u> started in 2019 and follows on from the reform of the SEND system under the Children and Families Act 2014. It proposes a single national SEND system and amongst other proposals is seeking feedback on the creation of new local SEND partnerships bringing together education, health and care partners with local government to produce local inclusion plans that set out how each area will meet the national standards. This would include geographically based local "families" of schools run by strong academy trusts and would include special schools and alternative provision.

8.2 Kent Overview

Kent's ambitions for children and young people with Special Education Needs (SEN) is articulated through its SEND strategy 2021-2024 which has been jointly developed by KCC and the NHS in conjunction with children, young people, parents and carers, Kent PACT (Kent Parents and Carers Together) and other key stakeholders.

https://www.kent.gov.uk/__data/assets/pdf_file/0012/13323/Strategy-for-children-with-special-educational-needs-and-disabilities.pdf

Greater detail on how these ambitions are supported is held within a number of supporting documents, with The County-Wide Approach to Inclusive Education (CATIE) being a principle source:

https://www.kelsi.org.uk/special-education-needs/inclusion/countywide-approach-to-inclusive-education

and also the KCC mainstream schools core standards: https://www.kent.gov.uk/education-and-children/special-educational-needs/send-strategies-and-policies/send-mainstream-corestandards

Special Schools play an important role in the continuum of education provision in Kent. However, we also need to focus on developing the role of mainstream schools in the SEND education continuum and the role of Specialist Resource Provisions (SRPs) in enabling mainstream schools to successfully support more complex children and young people with SEND.

Nationally there has been a large increase in demand for EHCPs and greater numbers of children and young people being supported in Local Authority (LA) maintained special and independent special schools. In Kent this trend has grown even faster, and we are now an



outlier nationally with a rate of growth in EHCPs well above national averages per 10,000 children. Kent has proportionately:

- fewer children identified as requiring SEN support in mainstream schools when compared to the national average.
- fewer children with EHCPs educated in our mainstream schools compared to national and statistical neighbour averages.
- far more children placed in either maintained special or independent special schools or Specialist Resource Provisions than national and statistical neighbour averages.

Kent is now part of the DfE Safety Valve programme. The programme aims to support Local Authorities to reform their High Needs systems and SEND services for children and young people while ensuring services are sustainable.

As part of the work to reform our SEND system, we have commissioned a review of our continuum of provision for children and young people with SEND. The review will look at the role of SRPs; identify any gaps or over-provision; assess whether the reintroduction of Units in specific areas and for certain need types would help with sufficiency and stability of provision for some children with SEN; and will also involve looking at how our special schools can best serve the needs of their local communities of children with SEND. This review will inform plans that will be consulted on early in 2023 with a view to implementing any changes, taking a phased approach, from September 2023 onwards. This means that the commissioning set out in this plan will be limited in scope until the review has completed.

Over the next year (2022/2023), informed by the review of the continuum of provision and the targets agreed with the DfE as part of Kent's Safety Valve programme, we will be developing a detailed SEN Sufficiency Plan that will inform local education SEN placement sufficiency during the Plan period. It is intended that this will also reduce unsustainable costs driven by increasing numbers of children having to be placed in high-cost independent and non-maintained sector schools and provision. The Plan will provide an evidence base that will support the implementation of a graduated approach for supporting the education of children and young people with SEND. From the perspective of place planning for meeting additional needs, bringing Kent in line with other LAs regarding inclusion of children and young people with EHCPs within mainstream schools is a crucial component of this plan. This direction of travel is being supported through a detailed programme of work, including investment in whole school nurture, an Inclusion Leadership development programme and the development of locality-based resources and hubs.

8.3 Education Heath and Care Plans

The LA is responsible for issuing and maintaining Education Health and Care Plans (EHCPs) for children and young people between the ages of 0-25 years. As of January 2022, this totalled 17,733 children and young people with an EHCP. This is an increase of 2,452 since January 2021, an increase of 16% compared to 9.9% in England.


8.4 Age Groups

Figure 8.1 shows the rate of children and young people with an EHCP per 1,000 population for the past 6 years. It shows that the proportion of the population aged 4 to 25 years with and EHCP continues to increase year on year.

Figure 8.1: Children and Young People with EHCPs rate with per 1,000 population 2017-2022

(F thing production is about
hool Aged Pupils
gure 8.3 shows the percentage of pupils in schools in Kent and England that have an EH0
ent has 4.8% of pupils compared to 4% for England. Whilst the rate of growth has increa-
tionally, Kent's increase started much earlier (2015) and has continued to increase a
eater rate.

Figure 8.3: Percentage of pupils with an EHCP Kent vs. England 2007-2022



8.5 **SEN Need Types**

Figure 8.4 shows that Autistic Spectrum Disorder (ASD) remains the most common primary need type with 42.4% of children and young people with an EHCP (0-25 years) having ASD identified as their primary need. This is a decrease from 42.7% in January 2021. The second highest in Kent is Social Emotional and Mental Health (SEMH) at 20.2% an increase from 19% in January 2021.



Figure 8.4: EHCPs by age group and need type January 2022

SEN Need Type	Under 5	Aged 5-10	Aged 11-15	Aged 16-19	Aged 20-25	Total	%
Autistic Spectrum Disorder	241	2429	2630	1438	773	7511	42.4%
Hearing Impairment	9	66	62	47	29	213	1.2%
Moderate Learning Difficulty	26	314	365	233	163	1101	6.2%
Multi-Sensory Impairment	4	5	7	3	1	20	0.1%
Physical Disability	39	201	196	153	74	663	3.7%
Profound and Multiple Learning Difficulty	22	162	112	62	31	389	2.2%
Severe Learning Difficulty	29	232	318	182	162	923	5.2%
Social, Emotional and Mental Health	13	725	1520	950	374	3582	20.2%
Specific Learning Difficulty	1	46	155	83	38	323	1.8%
Speech, Language and Communication Needs	267	1219	772	399	248	2905	16.4%
Visual Impairment	10	30	27	18	18	103	0.6%
Kent Total	661	5429	6164	3568	1911	17733	

Source: SEN2 Return January 2022

8.6 Provision

Figure 8.5 shows the number of EHCPs by establishment type (0-25 year olds); In Kent 33.5% (31.1% in 2021) are educated in mainstream (including SRPs), whilst the England figure is 40.5.%. In Kent 39.7% of children and young people with EHCPs are educated in a special school compared to 34.8% nationally.

To ensure the LA is able to provide sustainable high quality provision, the system needs to be realigned and the proportion of children and young people catered for within each provision type brought in line with national figures, so that specialist places are for only those children and young people with the most complex needs. A significant change programme is ongoing to improve mainstream school SEND inclusion capacity so staff are skilled, confident and able to educate and support more children with EHCPs. This realignment will be supported by the inclusive practices within Kent's Countywide Approach to Education and will ensure a greater proportion of Kent's children and young people will be supported and achieve their full potential in mainstream schools close to their homes.

To meet the need for specialist places across Kent, including meeting the needs in areas of population growth, a mixture of new special schools, expansions of existing schools and the establishment of satellites and SRPs will be commissioned across Kent. This plan will only reflect a proportion of our commissioning intentions at this stage as the full plan will need to be informed by the review of our continuum of SEND provision, reporting in the first half of 2023.

Figure 8.5: EHCPs by establishment type January 2022 (0-25 year olds)

Type of Establishment		2022	
Type of Establishment	Number	Kent %	England %
Mainstream school including SRPs	5947	33.5	40.5
Special school inc. independent.	7041	39.7	34.8
Non-maintained early years	61	0.3	0.5
Further education	3311	18.7	16.6
NEET	285	1.6	2.6
Educated elsewhere	1082	6.1	3.8
Alternative provision/Pupil referral unit	1	0	0.8
Other	5	0	0.8
Total	17733		

Source: https://explore-education-statistics.service.gov.uk/find-statistics/education-health-and-care-plans

8.7 Specialist Educational Provision in Kent – Specialist Resource Provisions

SRPs are mainstream based provision, reserved for children with EHCPs. An SRP serves children that require higher levels of support than cannot be provided with a mainstream school's normally available resource, but whose needs are not so complex that special school placements are appropriate. The current total designated number of SRP places in Kent primary and secondary schools is 1,375. A total of 1,364 SRP places have been commissioned for September 2022, an increase of 90 places from September 2021. The designated number can differ from the commissioned number of places in any given year. The commissioned number reflects the need for places in that particular year and can be lower or higher than the designated number. A further 1110 places have been commissioned at Further Education colleges, which is an increase of 75.

8.8 Kent Special Schools and Satellite Provisions

Kent has a total of 21 LA maintained special schools, 1 special academy and 2 Free Schools. For the academic year 2022/23 Kent has commissioned 5,495 places in Kent special schools, an increase of 259 places. Of the 5,495 places, 680 are post-16. The current total designated number across Kent special schools as of September 2022 was 5,480.

Several Special schools have satellites which are classes hosted in mainstream schools and are run by staff from the special school. These offer an opportunity for pupils to learn alongside mainstream peers, with support from specialist teaching staff as appropriate. Pupils remain on the roll of the special school and are included in the designated number of the special school.

We have recently undertaken capacity assessments of all our special schools to identify future capacity requirements and also to inform potential for future expansion. This information will form part of the review of our continuum of provision and inform future capital investment.

8.9 Independent Non-maintained Provision

Where we are unable to provide a specialist school placement in a Kent maintained special school or SRP, placements are commissioned in the independent and non-maintained sector. As of January 2022, 1,681 Kent, resident pupils had places funded in an independent non maintained school, an increase of 285 places (20.4%) from January 2021 and representing 9.5% of all EHCPs; 650 of these independent placements were for a primary diagnosis of ASD and 556 for SEMH.

8.10 Post 16 SEN provision

Most young people with SEND will complete their education alongside their peers by 18. However, some young people will require longer to complete and consolidate their education and training and the length of time will vary for each young person.

The Children and Families Act 2014 extended the special educational needs system to young people up to the age of 25. Consequently, since 2015 KCC has seen a large growth in the number of ECHPs for young people up to the age of 25. Figure 8.10 shows the growth by age from 2018 to 2022. In 2022 there were 2,578 young people with an EHCP who were aged 19 or over.

SEN 14+ cohort: EHCPs by age, 2018-22 Change 2018-22 1.300 14: +483 1,200 1.100 15: +367 1,000 16: +347 900 17: +235 800 18: +245 700 19: +293 600 500 20: +278 400 21: +329 300 22: +276 200 23: +203 100 24: +168 0 2019 2020 2021 2022 2018

Figure 8.10: Growth in EHCP numbers by age 2018-2022

ANALYTICS

Figure 8.11 shows the growth in EHCPs by Category of SEND. There has been an overall growth in EHCPs of 112% or 1.807 young people between 2018 and 2025, with SEMH remaining the SEND category with the largest growth at 260%. This is followed by Specific Learning Difficulties, which has increased by 179%, Speech, Language and Communication Needs, up 125%, and ASD and Profound and Multiple Learning Difficulty both up 113%.

Figure 8.11: Growth in ECHPs for 18-25 year olds by need type, 2018-22

Category of SEND	2018	2019	2020	2021	2022	% change 2018-22
Autistic Spectrum Disorder	637	842	1,022	1,157	1,354	113%
Hearing Impairment	31	36	34	44	49	58%
Moderate Learning Difficulty	187	217	232	264	275	47%
Multi-Sensory Impairment	-	-	1	1	2	N/A
Physical Disability	98	120	118	134	145	48%
Profound and Multiple Learning Difficulty	30	43	51	53	64	113%
Severe Learning Difficulty	185	209	245	251	244	32%
Social, Emotional and Mental Health	212	350	491	607	763	260%
Specific Learning Difficulty	28	37	45	65	78	179%
Speech, Language and Communication Needs	189	260	318	375	425	125%
Visual Impairment	20	23	27	25	25	25%
Total	1,617	2,137	2,584	2,976	3,424	112%

*After 2017 the SEND CODE 'Behavioural, Emotional and Social Development' (BESD) has not been used and the replacement term is 'Social, Emotional and Mental Health'. Therefore the two categories have been merged to calculate the % change.

We know the number of young people wanting to remain in education is growing. However, planning post 16 SEND provision is complex. KCC continues its work to establish a robust evidence base to resolve any gaps in provision. Remaining at their secondary school for 6th Form is one of the choices that young people with SEND can make; 16 of Kent's maintained special schools have 6th form provisions. In 2022/2023 the number of young people with SEND joining 6th Form provision decreased from the previous year from 699 to 670.

Figure 8.12 shows where 18 to 25 years olds with an EHCP continued their education in the 2021-22 academic year. The largest proportion by far attended General Further Education (FE), college or Higher Education (HE), with smaller proportions at Specialist Post-16



Institutions (SPI), Maintained Special Schools/Academies or a Non-maintained/Independent Special School (NMISS).

SEN 18+ cohort: School type 70% 1,960 57% 60% 50% 40% 30% 567 17% 20% 381 208 11% 152 108 10% 6% 41 4% 3% 1% 0% 0% Other Maintained Independent Mainstream SRP **EHCP** General FE / Specialist Post-16 Colleges / Special Special Issued / ΗE Institutions Awaiting Placement ANALYTICS

Figure 8.12: Where 18-25 year olds with an EHCP were educated in the 2021/22

FE, college or HE remains the most common type of provision attended across all the age groups. The proportion of young people attending these ranged from 41% among 18 year olds to 67% among those aged 22 years old. FE colleges provide a range of courses for post 16 to 19 SEND learners and are the most popular form of education for this group. However, due to a range of issues, FE colleges are not suitable in the first instance for many SEND learners and a proportion of learners drop out of college in the first semester.

SPIs provide an alternative to FE colleges offering more bespoke learning environments often for learners with additional or more complex needs. In recent years we have seen an increase in the number of 18-25 year olds attending an SPI, rising from 409 (14% of the total cohort) in 2021 to 567 (17% of the total cohort) in 2022. Of the SPIs in 2022, the majority have a contractual relationship with KCC. Growth in SPI provision to this point continues to be largely organic and provider-led. To ensure we have full County coverage, we wish to work in partnership with prospective providers as there is the need for more targeted SPI provision in the County.

We continue to work with FE Colleges to ensure that we have good geographical coverage of the right courses at the right levels and that there are clear pathways and partnerships with alternate types of providers such as SPIs to meet the needs of learners with more complex needs or requiring a more bespoke package.

We expect that the number of EHCPs for young people over the age of 18 will continue to grow as the population bulge continues to work its way through secondary school and into Post 16 and Post 19, and without careful planning, demand could outstrip supply. In order to ensure sufficient quality Post 16 SEND provision, we will continue to build on our present work to develop a Post 16 to 19 SEND Strategy. We want to explore new ways of working, including potential collaborations between partner agencies and organisations, which are service intelligence and data-driven; so, we get the right provision in the right area to meet need.

8.11 Forecasts and Future Demands

The number of new EHCPs forecasted is population driven. It is produced by calculating the rates of new 0–25 year-olds with and EHCP by key population age groups, based on the 2021 EHCP figures. These rates are applied to the Kent population forecast figures to estimate the number of new EHCP for the next eight years Figure 8.13 shows the forecast for EHCPs (0-25 years)

Figure 8.13 EHCPs Forecast (0-25 year olds)

Age Group	2021	2022	2023	2024	2025	2026	2027	2028	2029	2030
Early Years	52	78	38	39	39	39	40	40	40	41
Years R-6	5124	6022	6143	6160	6147	6108	6075	5997	5878	5874
Years 7-11	5314	6167	6955	7625	8244	8723	8984	9132	9282	9272
Years 12-13	1827	2053	2258	2489	2740	2985	3343	3686	3863	3941
Years 14+	2964	3413	3786	4265	4690	5169	5625	6175	6788	7445
Total	15281	17733	19179	20579	21860	23024	24068	25029	25852	26574
% Change		16%	8.2%	7.3%	6.2%	5.3%	4.5%	4.0%	3.3%	2.8%

The need groups of the forecasted new EHCPs are the proportion within each group based on the new EHCPs recorded between 2020 and 2022. Figure 8.14 shows the EHCP forecast for each need group.

Figure 8.14 EHCP forecast by need type.

Age Group	2021	2022	2023	2024	2025	2026	2027	2028	2029	2030
ASD	6519	7511	8044	8563	9026	9447	9817	10165	10449	10684
SEMH	2897	3580	4002	4400	4756	5071	5351	5595	5782	5936
SLCN	2390	2904	3277	3630	3978	4300	4610	4911	5189	5454
MLD/SPLD	1231	1424	1548	1675	1791	1905	2008	2092	2173	2250
SLD/PMLD	1313	1312	1279	1257	1227	1202	1163	1139	1117	1093
Other	931	1002	1029	1054	1081	1099	1120	1128	1141	1156
Total	15281	17733	19179	20579	21860	23024	24068	25029	25852	26574

8.12 Future Commissioning of Provision

Future commissioning intentions will be informed by the review of Kent's continuum of SEND provision and a need type and gap analysis that will be reflected in a detailed Sufficiency Plan developed in the first half of 2023. This will inform changes and additional provision required from September 2023 and throughout the rest of the Plan period. Commissioning intentions for this Plan will be limited to new SEN schools and satellites where there is already a case based on population growth and current patterns of travel to special schools outside of the areas where children live.

Additional SPRs that have been committed to or form part of a new academy's funding agreement will also be included, as will the establishment of Kent's first (and first nationally) Primary Cullum Centre, established in partnership with the National Autistic Society, the Cullum Foundation and Canterbury Academy as this will form part of developing Kent's future approach to supporting children and young people with autism in mainstream education.

A total of 910 new special school places are forecast to be commissioned and 55 SRP places that are already within the commissioning process. Additional SRP places may be commissioned following the completion of the review which will identify need type and geographical gaps. Figure 8.15 and 8.16 identifies the number, need type and district of these places.

Figure 8.15: Agreed and planned additional specialist provision across Kent Specialist Schools

						al Planı added		
Provision	Proposed opening date	Need Type	District	Potential Number of places	2023-2024	2024-2025	2025-2026	2026-2027
Special School (all through) - Whitstable	2026	PSCN/ ASD/ SEMH	Canterbury	120	0	0	0	48
Special School (All through) - Swanley	2025	PSCN	Sevenoaks	250	0	0	114	66
Isle of Sheppey (Secondary)	2024	SEMH with ASD	Swale	120	0	40	40	40
Expansion of Special school for SEMH with ASD to include Primary provision or a primary satellite.	2025	SEMH with ASD	Swale	40	0	0	0	10
1 x secondary Satellite of PSCN School	2025	PSCN	Swale	20	0	10	10	0
Special School (all through) – Isle of Sheppey	2026	PSCN/ ASD	Swale	140	0	0	0	54
Satellite of a PSCN School	2024	PSCN	Tonbridge and Malling	50	0	50	0	0
Satellite of a PSCN School	2024	PSCN	Tunbridge Wells	50	50	0	0	0
Total Special School places				790	50	100	164	218

Figure 8.16: Agreed and planned additional Specialist Resource Provisions

					Total Planned Places added by year				
Provision	Proposed opening date	Need Type	District	Potential Number of places	2023-2024	2024-2025	2025-2026	2026-2027	
Cullum Centre	2023	ASD	Canterbury	9	3	3	3	0	
Alkerden (Primary)	2025	ASD	Dartford	15	4	4	4	3	
Alkerden (Secondary)	2025	ASD	Dartford	25	5	5	5	5	
Springhead Park Primary	2023	SLCN	Gravesham	15	4	4	4	3	
Total Special School places				64	16	16	16	11	

9. Commissioning Early Years Education and Childcare

9.1 Legislative Context and Free Entitlements

Early Education and Childcare is legislatively governed by the Childcare Acts 2006 and 2016. These place a duty on all local authorities to improve outcomes for young children, to cut inequalities between them, to secure sufficient childcare to allow parents to work and specifically to ensure sufficient and flexible:

- 15 hours of early education for eligible two-year olds (the Two Year Old Entitlement, in Kent known as Free for Two)
- The Universal Entitlement of 15 hours for and all three and four-year olds
- 30 Hours of Free Childcare (the Extended Entitlement) for the three and four-year olds of eligible parents.

All free entitlement places can either be provided by Ofsted registered provision, schools where registration with Ofsted is not required or by schools registered with the DfE and inspected by the Independent Schools Inspectorate. In each case, the full Early Years Foundation Stage must be delivered. Places can be delivered over 38 weeks a year or, in line with provider ability and choice, stretched over up to 52 weeks.

9.2 Early Education and Childcare Provision in Kent

Early Education and Childcare in Kent is available through a large, diverse and constantly shifting market of maintained, private, voluntary, independent and school-run providers, childminders and academies, all of which operate as individual businesses and are therefore subject to market forces.

Early Years Childcare provision for children aged 0–4 years for at least four hours a day is provided by the aforementioned range of providers. Embedded within this childcare provision will always be at least one of the three free entitlements (without exception the Universal Entitlement). Levels of provision fluctuate regularly but the summative picture as of September 2022 based on Ofsted data is as follows:

- Private providers, **417** offering **31,355** childcare places for 0-4 year olds
- Voluntary providers, **187** offering **8,294** childcare places for 0-4 year olds
- Independent schools, 43 offering 1,942 childcare places for 0-4 year olds
- School run providers, **5** offering a total of **236** childcare places for 0-4 year olds
- Childminders, **943** offering **4,710** childcare places for 0-4 year olds
- Maintained provision, 27 maintained nursery classes and one maintained nursery school offering a total of 1,443 childcare places for
- 0-4 year olds
- Academies, 59 academies offering a total of 2,678 childcare places for
- 0-4 year olds
- FE colleges, 4 providers offering a total of 696 childcare places for 0-4 year olds
- Standalone Out of School Care: In total there are **131** stand-alone providers. Of those **51** offer breakfast clubs, **91** offer after school clubs and **71** run holiday playschemes.

It is acknowledged both nationally and in Kent that assessing the childcare market and ensuring sufficiency and long-term viability of provision is complex and presents a significant challenge for LAs. In Kent, when assessing supply, the criteria set out in the DfE's 2018 Statutory Guidance for Local Authorities is used. This states that childcare places should be high quality, accessible, inclusive, affordable and sustainable, thereby able to meet the needs of all children and families. The LA (in Kent as commissioned through The Education People) is



required to work with providers in making available a sufficient range of flexible provision, in the right geographical areas, at the right times and offering the right sessions to fit with both standard and atypical working patterns.

9.3 Childcare Sufficiency Assessment

The annual Childcare Sufficiency Assessment (CSA) enables officers to identify the supply of, and demand for, early years and childcare provision across the County, including where there might be over supply and particularly a deficit in provision. The Education People's Early Years and Childcare Service works with providers and potential providers to encourage the establishment of additional provision where it is required.

The CSA for the 2022/2023 academic year is based on the supply and demand for childcare in the Summer Term 2022 when demand for the take up and supply of childcare is greatest.

9.4 Sufficiency of Childcare Places for Children Aged 0-4 Years Old

In the context of the CSA 2022/2023 as described in paragraph 9.3, the assessment of sufficiency is calculated by comparing the total available childcare supply of places with the forecast number of eligible children in each age group living within in each planning group and district.

Analysis of historic patterns of take up show that the majority of families access childcare within the same district in which they live. The proportion of children accessing childcare within the district in which they live is used to interpret the extent of any indicative surplus or deficit in each district. Therefore, any stated deficit of places may not apply in real terms. The responsibilities of the Children and Families Information Service includes the fulfilment of KCC's statutory duty to provide a brokerage service for families who are unable to find childcare to meet their needs.

In this broad context, figure 9.1 provides an assessment of the population-based requirements and corresponding supply of places for 0-4 year olds incorporating all free entitlements and childcare funded by parents/carers or otherwise. This indicates that across the whole county, there are sufficient childcare places for 0-4 year olds.

It is notable that for the first time since the requirement of LAs to report on childcare sufficiency was introduced in 2006, there is a surplus of places in Gravesham (at this point last year there was a deficit of 229). We consider this to be attributable to ongoing and persistent work over the years to encourage primary schools to lower their age range to lowering the age range to admit nursery aged pupils including two year olds.

However, in Dover for the first time, the modelled demand was greater than the supply of places for the summer term in the 2021/2022 academic year. There is estimated to be a small deficit of 89 places in this district. A careful watch will be kept on this. All other districts have a surplus of places, with Tunbridge Wells and Dartford reporting a particularly significant surplus. Local intelligence is used alongside the data to assess if the indicative deficits of places are experienced 'on the ground.' For example, the large surplus of places in Dartford must be viewed in the context of the significant ongoing growth in the housing market and that children outside of Kent's geographical borders access childcare in this district.

The proportion of children accessing childcare within the district in which they live can be used to interpret the extent of the deficit in each district e.g. in Tonbridge and Malling only 86.3% of funded 3 and 4 year olds accessed childcare within the district of their home address, therefore the surplus of places may be greater than the 312 that are modelled.



Figure 9.1: 0-4 Year Old Childcare Sufficiency Assessment (Summer Term 2021/2022 Academic Year)

District	0-4 Year Old Population (Edge Analytics Forecast)	0-4 Year Olds Requiring Childcare (Modelled)	0-4 Year Old Childcare Places (Modelled)	Indicative Surplus/ Deficit of 0-4 Year Old Places	% of Funded 3 and 4 Year Olds Accessing a Childcare in their Home District as
Ashford	6,939	3,920	4,176	256	93.9%
Canterbury	6,222	3,528	4,104	576	94.0%
Dartford	7,759	3,939	4,971	1,032	91.5%
Dover	5,187	2,879	2,790	-89	92.3%
Folkestone and Hythe	4,674	2,572	3,452	880	95.0%
Gravesham	6,161	3,190	3,671	481	93.3%
Maidstone	9,657	5,574	5,823	249	90.7%
Sevenoaks	6,133	3,304	4,025	721	89.3%
Swale	8,013	4,519	5,359	840	97.6%
Thanet	6,554	3,581	4,332	751	97.2%
Tonbridge and Malling	6,913	3,958	4,270	312	86.3%
Tunbridge Wells	5,605	3,297	4,371	1,074	95.7%
Total	79,817	44,261	51,344	7,083	90.9%

9.5 Sufficiency Estimates by Planning Area

Sufficiency rates have also been calculated using primary planning areas, with this information being available in the CSA. Where some primary planning areas indicate a deficit of 0-4 childcare places, it must be considered that often neighbouring areas have a surfeit of places. For example, in primary planning areas where there is a low level of provision or a deficit of provision, children may be travelling to access settings in adjacent areas based on parental preference or travel to work patterns. At the other end of the scale, where primary planning areas have more provision than children, the children will be drawn from other areas to access places in these settings.

Within these extremes, the rates can be used to indicate where childcare provision may be lacking locally. The percentage of funded 3 and 4 year olds accessing a setting within the planning area in which they live can be used to interpret the extent of the deficit in each planning area. However, local qualitative analysis is required to understand whether the variation in local take up rates is driven by a preference for particular providers, commuting patterns or a lack of places in the local area. Primary planning areas with the highest indicative deficit of 0-4 year old childcare places are: Dartford North, Maidstone South East, Swanscombe and Ebbsfleet made Marden and Staplehurst. However, it should be noted that wherever a deficit exists in a primary planning area there is an overall surplus of places in the relevant district.

Primary planning areas with the largest indicative surplus of 0-4 year old childcare places are: Dartford West, Ashford North and Maidstone Central and South (previously Maidstone West).

9.6 Future Planning

Supporting the sufficiency, sustainability and quality of early years and childcare provision remains crucial in aiming to ensure a long term, sufficient supply of places. To do this to best effect, The Education People's Early Years and Childcare Service has Threads of Success, which is its accessible framework of services and products providing a comprehensive training, support and advice offer, differentiated for early years, school and out of school providers. The

Service will continue to work with providers and potential providers to encourage the establishment of additional provision should this be required, whether this is for Free Entitlements and/or parent/carer funded places.

The supply of Free Entitlement places for two, three and four year olds will be kept under review as planned new housing developments are built and potentially increase the demand for places. Where housing developments are proposed in school planning areas where there is an indicative deficit of places or where the size of a development means that it will require new provision; KCC will engage in discussions with developers to either seek funding to provide nursery provision which may include securing community rental or leasehold accommodation availability for private, voluntary or independent sector providers of 0-4 year old childcare.

When a new school is delivered according to the ESFA Baseline Design, a nursery space is now included in the design. As new schools are planned, KCC will work with the sponsor to identify early years provision and the most appropriate way to deliver this.

10. Post-16 Education and Training in Kent

10.1 Duties to Provide for Post-16 Students

LAs have responsibilities to support young people into education or training, which are set out in the following duties to:

- Secure sufficient suitable education and training provision for young people aged 16-19 years (and those aged 20-24 years with an Education, Health and Care Plan).
- Ensure support is available to all young people from the age of 13 years that will
 encourage, enable or assist them to participate in education or training (tracking young
 people's participation successfully is a key element of this duty).
- Have processes in place to deliver the 'September Guarantee' of an education or training place for all 16 and 17 year olds.

10.2 16-19 Review

KCC has now completed the 16-19 review and the report, Pathways for all, was launched on 28th April 2022. It is available at:

https://www.kelsi.org.uk/kent-16-to-19-

review#:~:text=The%20overall%20aim%20of%20the,both%20young%20people%20and%20providers

The overall aim of the review was to improve the options and life chances of Kent's young people by enhancing the education, skills, and training opportunities available to them. To achieve this, it sought to develop a deeper and shared understanding of the issues facing both young people and providers.

The review was therefore delivered in collaboration with providers from across the sector, and with the involvement of young people, their parents, and key stakeholders. The key recommendations are:

- Make a concerted effort to improve outcomes from 16+ provision
- In parallel, raise young people's aspirations through more effective CEIAG. Once raised, these aspirations need to be actively supported, including by those with an influence over what young people decide to do post-16. By proxy this means ensuring those who influence young people are themselves properly informed
- Develop an 'area offer' to support the current network of sixth forms, many of them very small by national standards. This should cover all providers (specifically including GFECs, other organisations providing vocational learning and alternative 16-19 providers) and will require collaboration between all concerned.
- Improve the provision available below Level 2
- Take further steps to support young people's mental health
- Improve and enable access to provision
- Take the opportunity to learn lessons from the Covid-19 lockdowns, and not simply assume everything should or will return to 'normal'
- Create a 16+ Strategic Leadership Board to ensure all involved parties collaborate to deliver these recommendations, and to oversee the sector's future strategic development.

Now that the Strategic Leadership Board has been established, the next stage will be to establish district based groups to ensure that all young people have access to the full range of educational opportunities.



10.3 Kent's Key Priorities for the Next Four Years

Even now, the Covid-19 pandemic will continue to have a major impact on young people leaving education. A briefing by The Resolution Foundation (Class of 2020: Education leavers in the current crisis, Henehan, May 2020) suggests that their employment and earning prospects could be seriously impaired for up to 6 years with negative effects on social mobility for their entire working lives. Young people with low levels of attainment are particularly likely to be affected.

As well as facilitating increased levels of participation, the post-16 offer should prepare young people for the post Covid-19 world, particularly supporting their progression into employment, to mitigate the predicted negative impact on their prospects. This will also be important to hold down numbers of NEETs (Not in Education, Employment or Training) that are likely to be higher due to the disruption of education and support for young people. In September 2021, the Careers and Enterprise Company began rolling out the Careers Hub Model, offering support to all education providers to develop their delivery in this area. The aim was for all schools who want to be in the hub to be included by September 2022. This is also part of the Economic Wellbeing strand of Reconnect, KCC's Covid-19 response for young people. This is therefore a key priority.

KCC recognises increasing participation can only be achieved through strategic partnerships between 14-19 providers to maximise opportunities and outcomes, increase capacity, and develop appropriate high-quality learning pathways. This is a key recommendation of the 16-19 review and work has begun to set up a strategic board to facilitate this. Vulnerable learners, particularly those who do not have Mathematics and/or English GCSEs should have opportunities to engage in personalised pathways which lead to sustained employment. The low level and flexible learning offer have contracted dramatically across the whole County and a proactive approach is necessary to meet this need.

There has been an increase in the amount of provision available this year due to a final round of European Social Fund becoming available after lobbying of the DfE. However, this ends in March 2023 after which we will have to find another solution.

The Shared Prosperity Fund, the government's replacement of ESF has been devolved to district rather than county level and skills will not be prioritised in this until 2024.

10.4 Expected Changes to the Post-16 Landscape, in the Next Year

The roll out of T-levels began in September 2020. They offer students a mixture of classroom learning and 'on-the-job' experience during an industry placement of at least 315 hours (approximately 45 days). They will provide the knowledge and experience needed to open the door into skilled employment, further study or a higher education. It is likely that it will be some time before they have a major impact on post 16 education in the County.

10.5 DfE Review of Post-16 Qualifications at Level 3 and Below

Since 2019 the DFE has been consulting on the future of post 16 qualifications.

The consultation on Level 3 qualifications has now been published (https://assets.publishing.service.gov.uk/government/uploads/system/uploads/attachment_data/file/1074321/Review of post-16 qualifications at level 3 in England.pdf) but we still await the publication of the Level 2 consultation.

The main recommendation is that in future there should be two main pathways of study for 16-19 year olds, T levels and A levels. Other qualifications, including applied generals such as BTECs, will be defunded in stages from 2024 (Delayed from 2023 due to Covid), unless there is no overlap with a T level or A level. There is a recognition that some areas are not well served



by A levels or T levels and there will be a process to develop new qualifications to meet that gap for delivery from 2025 onwards.

The planned creation of this binary system, particularly as the implementation of T-levels, is untested and employer support for the workplace element has not been secured, has raised significant concerns across the sector and lobbying of government is taking place.

The timetable for reform of level 3 qualifications is:

- Withdraw approval for funding from 1 August 2020 for new starts on qualifications that the DfE deems meet its criteria for 'pre-existing qualifications'. Students already enrolled/registered on these courses will be funded through to completion.
- Withdraw approval for funding new starts on qualifications with no take-up from August 2021.
- Withdraw approval for funding for new starts on qualifications with low take-up (under 100 enrolments) from August 2021.
- 2022-2024 submission and approval of new qualifications for where there are gaps in A level or T level provision.
- From September 2024 onward, remove approval funding from applied general and vocational qualifications, where they overlap with A levels or T levels or do not meet defined characteristics that will be consulted on as part of the second consultation.
- From 2025 onward, delivery of new qualifications for where there are gaps in A level or T level provision.

KCC need to engage with employers and the Kent Invicta Chamber of Commerce, who will have responsibility for developing the Local Skills Improvement Plan. This plan will influence the development of the FE offer and the allocation of funding. This will impact on our duties to support participation in education and to ensure there are sufficient educational places.

10.6 Provision Outside Schools and Colleges

Kent has historically had a wide range of provision for those who do not wish to attend or who have dropped out of mainstream institutions. These learners are often the county's most vulnerable and have not attained good grades in their GCSEs. Most of this provision is at level 1 or below. The number of places declined dramatically after 2018/19 and has slowly increased since but not to previous levels. Currently the geographic spread of provision is very uneven leaving areas of the West with no provision at all.

Funding for these bespoke, independent post 16 providers has historically been available through European Social Funding (ESF) and via subcontracts with providers who have direct Education and Skills Funding Agency (ESFA) contracts. This funding has almost ceased, and provision has declined commensurately. Looking back over the last 4 years we can see:

- The number of providers offering this type of provision declined from 38 (2018/19) to 19 (2019/20). 2021 saw a small recovery and we now have 25 providers. In 20/21 this fell back to 23 providers as some left the market or became insolvent. This still falls short of the historic numbers of providers.
- The number of places available declined from 1451 (2018/19) to 755 (2019/20). This rose slightly to 799 places on 2020/21 but most of this was due to national organisations coming into the county and delivering exclusively online programmes, which were not suitable for many of our vulnerable learners. If these courses are discounted, we saw a further fall of 104 places to 651. In 2022 numbers rose to 1091 places but this is due to a final round of ESF becoming available. This will end in March 2023.



We have been working with the ESFA to bring more funding into the county to reverse the decline in provision. We provided an evidence base, which has raised the profile of the issue with the ESFA and DFE.

10.7 Capital Funding

The Local Authority currently receives no Basic Need funding for post-16. As secondary student numbers increase in the future, should additional post-16 provision be required it would be the responsibility of the ESFA to ensure this is provided.

Independent training providers cannot draw down capital funding. This hinders the development of their offer across the county as premisies costs are high.

10.8 District and Area Analysis

This section provides an overview of the provision and offers that we believe are needed in the areas based on an analysis of the present qualifications available.

A common feature for each area is the number of qualifications relating to Arts and Media and the increasing popularity of Psychology and Sociology. Level 3 mathematics and science courses are also offered in abundance across all areas, however, average outcomes for these courses are below the national average. Within each area schools are still duplicating courses, sometimes with group sizes below realistic sustainability. The individual providers with a low pupil number, typically deliver Entry and Level 1 qualifications and consideration needs to be given to the development of appropriate destinations from these programmes.

Across the County there are 23 recognised post-16 providers in addition to the number of schools providing sixth form provision. The LA will work closely with all providers to ensure any post-16 provision is appropriate to the needs of the area and there is joined up thinking between providers to ensure the best possible pathways are offered to all students.

Figure 10.1: Number of courses, by level, offered by schools or colleges through the post 16 online application system in 2020/2021 and 2021/2022 (as reported by the schools and colleges)

	No	rth	So	uth	Ea	ıst	We	est	Count	y Total
Level	2021	2022	2021	2022	2021	2022	2021	2022	2021	2022
Entry	2	1	12	15	15	23	3	6	32	45
1	22	17	37	50	55	54	41	27	155	148
2	70	61	93	133	97	137	87	69	347	400
3	470	487	542	550	627	689	682	678	2321	2404
Total	564	566	684	748	794	903	813	780	2855	2997

North - Dartford, Gravesham and Sevenoaks

There continues to be a need to develop further transition year, entry level and level one course places across the districts, with the provision in Dartford, Gravesham and Sevenoaks largely school and college based. North Kent college offers fewer Entry Level/lower level courses than other colleges and do not offer ESOL (English to Speakers of Other Languages). Some schools are responding to student needs and beginning to offer Level 2 courses. The area has also lost providers over the last couple of years, resulting in very limited or no training options for some young people.

South - Ashford, Dover and Folkestone and Hythe



Entry Level and Level 1 courses are being centralised by some provisions due to financial pressures which has required those, often vulnerable cohorts, to travel further to engage in such programmes, increasing the risk of dropouts. Provision in the area is mainly school and college based.

East - Canterbury, Swale and Thanet

Thanet has an established transition plan programme, and the college provides a good Level 1 offer. The Entry Level and flexible education offer is growing slowly. Swale needs greater transition support; The proportion of young people who become NEET at the age of 17 (Year 13) is high in this part of the County. Canterbury College has experienced very high demand for Level 1 courses.

West - Maidstone, Tonbridge and Malling and Tunbridge Wells

In Maidstone, there is a declining number of providers. A lot have moved out of the area in the past year. There are not enough places to meet the demand, so it has become more important for a good transition with the College. Dropouts are an issue as provision is sparse halfway through the academic year. In Tonbridge and Tunbridge Wells, provision is almost entirely within schools or college based. There is a need to develop further transition year, Entry Level and Level 1 course places across the districts. School Sixth Form entry requirements in the west are higher than other areas due to the high number of Grammar Schools in the area.

10.9 Summary of priorities:

- Qualification reform Support will be needed to ensure that the changes coming due to the review of post 16 qualifications have a positive impact on the offer to young people.
- Securing the offer for the most vulnerable A collaborative approach is needed to stop the decline and develop the offer for this cohort.
- Employer Involvement Recent legislation places employers at the heart of developing and delivering vocational education and defining skills needs at an area level.
- Implementing the 16-19 review Clear issues have been identified and will require ongoing collaboration across the sector to find solutions.



11. Appendices

11.1 Forecasting Methodology Summary

To inform the process of forecasting Primary school pupil numbers, KCC receives information from the Kent Primary Care Agency to track the number of births and location of Pre-school age children. The Pre-school age population is forecast into Primary school rolls according to trend-based intake patterns by ward area. Secondary school forecasts are calculated by projecting forward the Year 6 cohort, also according to trend-based intake patterns. If the size of the Year 6 cohort is forecast to rise, the projected Year 7 cohort size at Secondary schools will also be forecast to rise.

It is recognised that past trends are not always an indication of the future. However, for the Secondary phase, travel to school patterns are firmly established, parental preference is arguably more constant than in the Primary phase and large numbers of pupils are drawn from a wide area. Consequently, forecasts have been found to be accurate.

Pupil forecasts are compared with school capacities to give the projected surplus or deficit of places in each area. It is important to note that where a deficit is identified within the next few years work will already be underway to address the situation.

The forecasting process is trend-based, which means that relative popularity, intake patterns, and inward migration factors from the previous five years are assumed to continue throughout the forecasting period. Migration factors will reflect the trend-based level of house building in an area over the previous five years, but also the general level of in and out migration, including movements into and out of existing housing. An area that has a large positive migration factor may be due to recent large-scale housebuilding, and an area with a large negative migration factor may reflect a net out-migration of families. These migration factors are calculated at Preschool level by ward area and also at school level for transition between year groups, as the forecasts are progressed.

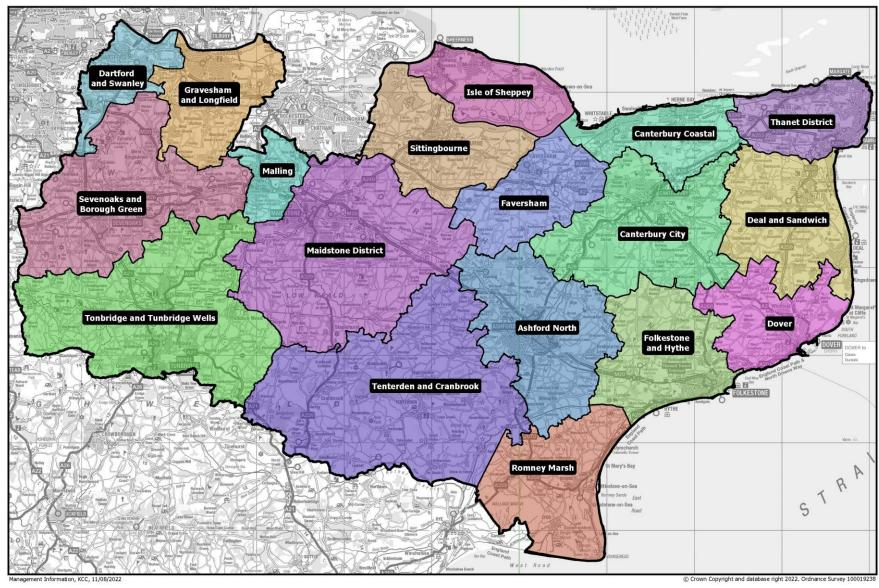
Information about expected levels of new housing, through the yearly Housing Information Audits (HIA) and Local Development Framework (LDF) Core Strategies is the most accurate reflection of short, medium and long term building projects at the local level. Where a large development is expected, compared with little or no previous house building in the area, a manual adjustment to the forecasts may be required to reflect the likely growth in pupil numbers more accurately.

Pupil product rates (the expected number of pupils from new housebuilding) are informed by the MORI New Build Survey 2005. KCC has developed a system that combines these new-build pupil product rates (PPRs) with the stock housing PPR of the local area to model the impact of new housing developments together with changing local demographics over time. This information is shared with district authorities to inform longer term requirements for education infrastructure and the Community Infrastructure Levy (CIL) discussions at an early stage.

Forecasting future demand for school places can never be completely precise given the broad assumptions which have to be made about movements in and out of any given locality, the pace of individual housing developments, patterns of occupation and not least parental preferences for places at individual schools. This will be a function of geography, school reputation, past and present achievement levels and the availability of alternative provision.

11.2 Secondary Planning Group Maps

Kent Secondary Non Selective Planning Groups



Kent Secondary Selective Planning Groups

